



INSIDE THIS EDITION

Racing at Pinnacle

Richard Rittelle is more at home on a race track than he is in his own home. At 68, the Salem Township resident with a Northville mailing address, has been racing for 40 years and is now one of the jockeys racing at the new Pinnacle Race Course in Huron Township. He and fellow jockey, Roy Brooks from Oklahoma, are the two oldest quarterhorse riders still racing.





OBITUARIES

Orla M. Hamilton, 79 Page 6A

INDEX

Business	
Classifieds1	
Calendar	
Education11	
Faith16	jΑ
Food for Thought	58
Opinion	IA
Our Neighbors19	
People of Northville6	jΑ
Public Safety4	A
Real Estate1	C
Sports	B

CONTACT US

Classifieds: (888) 999-1288

YOUR HOMETOWN NEWSPAPER SERVING NORTHVILLE, MICHIGAN FOR OVER 138 YEARS

The high school gridiron season kicks off tonight with the Mustangs hosting the Pinckney Pirates - 1B

J GAME TIME!

Aorthuille Record

THURSDAY, AUGUST 28, 2008

HOMETOWNLIFE.COM

VOLUME 139 #3 50 CENTS

Anti-annexation workers thanked

Time to move on with project

By Pam Fleming STAFF WRITER

Northville Township Supervisor Mark Abbo couldn't say thank you enough to those involved in thwarting the recent attempted annexation of 414 acres of the township to the city of Livonia.

Abbo expressed his gratitude at the monthly township board meeting Thursday evening at township hall. About 50 minutes at the start of the meeting was devoted to discussion of the

annexation

ballot ques-

tion, which

failed in the

Aug. 5 pri-

mary election

tion appeared

on the ballot

The ques-



M. Abbo after developer REIS placed seven people on the acreage, the former Northville Regional Psychiatric Hospital property, had them register as voters and file a petition to have the land annexed to Livonia.

The developer placed the people on the property under the guise of them providing security to the property. This occurred after REIS, a partnership between Real Estate interests Group and Schostak Brothers and Company, was not pleased with the townshipapproved plan for the development. Highwood The developer sued the township for \$100 million, but reached an agreement with the township on the property on July 30, dissolving the lawsuit. Carol Poenisch of the Stop the Annexation ballot question committee took the podium first, giving a brief chronological account of the anti-annexation campaign

She talked about Laure Marrs, of Citizens for Northville, who moderated a town hall meeting on March 6 at the Highland Lakes Condominiums complex clubhouse, where a large crowd gathered to hear about what the developer was proposing, which was not in line with the township's ordinances.

In April, there was a great effort

to try to obtain the passage of annexation reform legislation in the state which would have stopped the annexation. This included the delivery of more than 3,000 signed letters to the Michigan Senate.

The anti-annexation campaign kicked into full throttle in June.

"We had volunteers working in many directions," Poenisch said, including going door-to-door talking to Livonia residents, distributing yard signs, staging a rally during the Livonia Spree festival and attending a breakfast during the

continued on page 2



State mediator called in on teacher contract

Meeting set for Wed., Sept. 3

By Nathan Menoian and Pam Fleming SPECIAL WRITER & STAFF WRITER

With contract negotiations between Northville Public School teachers and the district at a standstill both sides have agreed to bring in a state mediator.

A meeting scheduled for Wednesday, Sept 3 with the media-

 Newsroom: (248) 349-1700
 Home Delivery: (888) 366-3742
 Fax: (248) 349-9832




Join in discussing our stories online at hometownlife.com



Greensheetclassifieds.com





Submitted photo

As a sign of unity and teamwork, according to NEA President Ann Cook, Northville Public School teachers chose to fill the balcony only of the high school auditorium during Superintendent Leonard Rezmierski's presentation on professional development yesterday. Presently, Northville Teachers are working without a new contract.

tor aims to bring both sides to an agreement. If not, Northville teachers will be working without a contract.

Tom Boomer, chief negotiator for the teachers' bargaining unit this year, believes they've done their part to help save the district money. Last year. Northville teachers took a three-percent pay step freeze.

"That alone saved the district approximately \$1 million," Boomer

continued on page 12

Enjoy 'An Evening in Bollywood' at Rock Financial

Fundraiser Oct. 10 set to help orphans

By Pam Fleming STAFF WRITER

When Renu Sandhu visited an orphanage in her native India her brother helped establish, she knew she had to help.

Now the Northville Township resident is spearheading the first annual charity fundraiser "An Evening in Bollywood," to help Indian orphans through the Austin, Texas-based Miracle Foundation.

The event will be from 7:30-10:30 p m, Friday, Oct. 10, at Rock Financial Showplace in Novi. It will feature Indian food, a fashion show, music dance performances, and both silent and live auctions. Attire is black tie or

Indian dress. Tickets are \$100 each before Sunday, with tables of 10 costing \$900. After Sunday, tickets will cost \$125 each, with tables of 10 costing \$1,150 VIP seating, which includes an auction preview are \$1,500 for a table of 10.

Orphans receive all funds

All monies are 100 percent tax deductible and will go to the orphans of the Miracle Foundation "None of the ticket sales or donations will be used for administrative costs," Sandhu said.

The Miracle Foundation is a 501(c)(3) nonprofit organization dedicated to empowering children to reach their full potential, one orphan at a time. This is accomplished by ruising the standard of living for children in orphanages in India, reducing the number of non-orphaned children living in orphanages and increasing the number of domestic adoptions in India. A group of women known as

CARE is the Detroit link for the foundation. CARE is made up of Amit Makhecha of Rangoli Restaurant, Mira Bedi of Chrysalis Fashions, Rupali Bedi, an event/wedding planner, and Renu (Jasdeep) Sandhu CARE is also seeking additional

corporate sponsors for the event NYX Corporate in Plymouth has agreed to be the title sponsor, and Singh Development is another major sponsor.

Downtown Northville businesses that have provided gift certificates include Genitti's Hole-in the-Wall, Stamp Peddler, Simply Wine and Urban Blues.

For more information about ticket purchases or sponsorships, contact Sandhu at sandhujaskep@hotmail.com or call (248) 880-2888.

Founded eight years ago

Caroline Boudreaux of Austin, Texas, founded the Miracle Foundation on Mother's Day in 2000 after a life-changing trip to India with a close friend, Chris Monheim

For five years, Monheim had



continued on page 3 Renu (Jasdeep) Sandhu in India.



Debt Consolidation Re-finance High Rate Debt & Save!

Consolidate your high rate credit card debt into one low monthly payment at Community Financial.

1

All kiers are subject to creat approval Rates are based on loan arround term, and your individual products sony

Courtesy photo

NCLA Your serings federally insured to at least \$100,000 and backed by the full faith and reads of the United States Covernment, the Equal Housing United (2008 Community Financed

Anti-annexation workers thanked

continued from front page

Spree at Eddie Edgar Ice Arena. Poenisch thanked Livonia resident Dianne Marietti, one of the volunteers who was heavily involved in the anti-annexation effort, for helping place signs in Livonia yards and attending every Livonia City Council meeting to pass on the anti-annexation message in her red Stop Annevation Tshirt.

"I really don't like the color red. but all of a sudden I was wearing it every day," Marietti said "My children are glad it (the primary election) is over," she said. "They called it the 'A' word, and they don't want to hear anything more about it.

Poenisch also thanked former Livonia Mayor Bob Bennett and former councilwoman Maureen Miller Brosnan for coming forward to protest the proposed annexation.

Township residents Fred Shadko of Taxpayers for Responsible Development received many thanks, as did Rhonda Weber, a Stop the Annexation volunteer.

Framed resolutions were presented to Rep. Marc Corriveau (D-Northville) for his role in trying to get legislation passed in Lansing, as well as Poenisch, Shadko, Weber and Marrs, although Marrs was not able to attend the meeting.

Abbo said he felt Livonia voters failed to approve the annexation

because they responded to the plain with.

"I know that this is probably going to be viewed as one of the most contentious annexation fights in the state of Michigan," he said. 'The reason we got caught up in this was because of our culture. We try to help people, and we trusted people when we shouldn't have. Throughout this whole thing, we found out who our friends were and who weren't."

Abbo said when he woke up on the morning of primary election day he wasn't feeling very well.

"But, when the results started coming in about 8:15 that night, you couldn't wipe the snule off of my face," he said.

He said state Sen. Bruce Patterson (R-Canton Township) lost a lot during his efforts to try to get annexation reform legislation passed in the Michigan Senate. such as being removed from some legislative committees.

"I have made it my cause to see that that is reversed," Abbo said.

Corriveau said legislators took a lot of bumps during the effort but that there were also a lot of bridges built, such as the one between him and Abbo.

"I have drafted a letter now to the Senate leadership to get them to pass this legislation, since they now have no reason not to," Corriveau said.

Abbo also spoke of Poenisch's



energy and drive as well as her positive, upbeat attitude throughout the anti-annexation campaign. He saw her as a key component to the campaign's success

"On the day of the primary election, she told me, 'Mark, we're going to win this," he said.

"We will forever be grateful to all of you for your efforts."

A few residents criticized the board for their actions regarding the property, including a man who lives right across the street.

"Here you are with your little celebration, patting yourselves on the back," he said. "We should never have been put in that position. It was wrong. You didn't win. It was the good people of Livonia who saved us

Another was concerned about looking out over a six-story senior housing complex, which he learned about after reading the agreement.

Township resident Steve Emsley said he thought the agreement was what the developer wanted in the first place.

"We struggled with this, but our hand was forced," Abbo said. "We're going to try to do the best we can under the circumstances."

said township representatives had

Meeting with REIS

development. "They apologized for the 'brain damage' that has occurred and wanted assurances from us that

they would now be treated fairly and respectfully by township staff." Snider said. "We assured them that they would be." He added that according to Todd

lunch with REIS representatives

last week, and that everyone is

ready to move forward with the

multi-million-dollar Highwood

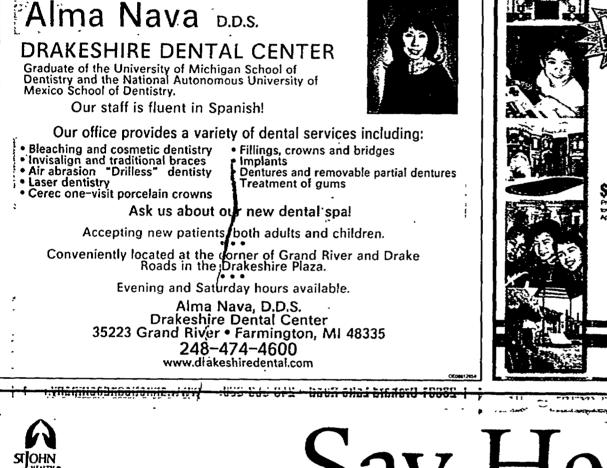
Fink, an attorney present at the lunch, another annexation petition Chip Snider, township manager, could not be put forth again for at least two years, according to state

law. He also said that the tenants who live on the property have leases that expire in December, at removed from the trailers on the

Snider reiterated that REIS is ready to starting moving on the project.

ground running, and I believe they're sincere," Snider said. "It's time to move ahead and put this (the annexation attempt) behind





PROVIDENCE PARK HOSPITAL

Ν

0

r

Η

E

Α

Photo by Parn Fleming/ Northville Record

Many of the

individuals

behind the

effort were

Northville

of Trustees

meeting.

anti-annexation

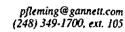
publicly thanked

Township Board

at Thursday's

which time they will most likely be property.

"They're anxious to hit the us."



Of Patient Care,

The new Providence Park Hospital is redefining healthcare. Imagine rooms so advanced they quickly adapt to your changing needs. Take comfort in being treated by a specialized medical team during your entire stay. Relax, knowing your vitals are being monitored by vigilant caregivers, as well as by an advanced telemetry monitoring system. Now imagine all of this on a campus that is more like a nature preserve than a hospital. These and many other great innovations are designed to make Providence Park Hospital the safest hospital in Michigan.

> Beginning September 5th, you can experience Providence Park Hospital for yourself. Learn more about our passion for healing at stjohn.org.

> > LI

at a fall with a strate of weather and the strate of the s

N

Enjoy 'An Evening in Bollywood' at Rock Financial

continued from front page

sponsored a little boy named Manus through the Christian Children's Fund and wanted to meet him to see if he was receiving her support.

He was exactly as his letters had described and had indeed received the sponsorship money and letters from Monheim.

On May 14, 2000, the director of the CCF, Domadoor Sahoo, invited the women to his home for dinner. Nothing prepared the women for what they were about to witness. At Sahoo's house were 100 orphans.

Later that evening a little girl named Sheebani came and put her head on Boudreaux's knee. The girl was so tired that Boudreaux picked her up, and the girl literally pushed her body into Boudreaux's arms and fell asleep.

When Boudreaux went upstairs to find the girl's crib, she saw that the child's room had 30 wooden slatted beds with no pillows, mattresses or blankets. Boudreaux knew she had to do something and soon.

In 2007, she single-handedly raised more than \$1 million for the foundation, which is one of a handful of American organizations allowed to organized domestic adoptions in Indian, with the agency currently having seven orphanages in its network.

Before establishing the Miracle Foundation, Boudreaux was an account executive for Fox Television and was in charge of new business development for and advertising firm.

Visit to Sooch Village

Sandhu, who is married, has a son and a daughter and has lived in Northville for five years, became involved when her brother, Nav Sooch, was the primary donor of the Sooch Village orphanage, which opened in India in March through the Miracle Foundation, and she was invited to the grand opening.

"I had no other purpose but to go and have fun," Sandhu said. "India has a caste system. I watched, and these children, most of which are in the lowest class, were speaking fluent English and going to normal schools. That just got to me. This organization is actually making a difference. I kept thinking. 'I just have to do something.'"

Every year in India, one million children are sent to live in orphanages, Sandhu said.

More than 25 million children currently live in Indian orphanages, and in 2006, there were less than 3,500 domestic and international adoptions in India.

Without support from the outside, these children will grow up uneducated and will likely end up on the streets, forced to commit crimes to survive.

The foundation is also looking

Submitted photo Caroline Boudreaux of Austin, Texas, founder of the Miracle Foundation, Is pictured with Northville Township resident Renu Sandhu's brother, Nav Sooch, left, and a local celebrity with a group of Indian orphans at the Sooch Village grand opening in March.


for people to sponsor non-adoptable orphans at a cost at three levels of sponsorship --- \$45, \$100 or \$200 a month --- with a minimum commitment of five years. Sandhu has adopted a little girl at the Sooch Village named Chikoo, who was born in February.

"You can develop a personal relationship with that child, and the Miracle Foundation will do all the arrangements for you if you want to go visit it," Sandhu said.

"We're breaking the cycle of poverty," she said. "We want to increase awareness."

For more information about the Miracle Foundation, visit www.miraclefoundation.org.

pfleming@gannett.com (248) 349-1700, ext. 105





a Call (248) 349-5100 (city) or 349-9400 (township) for **non-emergencies** REPORT CRIME:

Cal Stone, editor (248) 349-1700, ext. 113 cstone@gannett.com

PUBLIC SAFETY

Thursday, August 28, 2008 hometownlife com

fax: (248) 349-9832

Pass to authorize the pumping of

the gas. The apparatus evidently

did not work. She was unaware

that she had not paid for the gas

and returned immediately to the

Compiled by Pam Fleming

station to pay the bill.

POLICE REPORT

NORTHVILLE TOWNSHIP

Driving, license suspended

A man was arrested for driving on a suspended driver's license at 8:28 p.m. July 17 at Haggerty and Eight Mile roads.

The driver was stopped by police because his truck had an old blue Michigan license plate which had no record with the Secretary of State's Office.

The man handed police his license, an expired proof of insurance certificate and an expired vehicle registration certificate. The man said he was not aware

that his license had been suspended. His license plate was also confiscated.

Theft from vehicle

A resident of Hayes Court reported that someone stole his sub-woofers and amplifier connected to a speaker box from his vehicle between 9:30 p m. July 17 and 9:45 a.m. July 21.

The speakers and amplifier were installed in the trunk. The wires were ripped out of the speaker box and left in the car.

The 12-inch, Rockfort subwoofers were valued at \$500, and the amplifier was valued at \$600.

Traffic signs stolen

A resident on Blue Heron Pointe condominium complex told police that three wooden traffic signs were stolen from the complex off of Beck Road between 12.01 a.m. and 8 a.m. July 20.

The man, who is the condominium association's president, said he suspected juveniles had taken the signs and needed a police report in order to replace the signs. He also requested extra patrols during night hours.

Domestic trouble

A woman was arrested for phytoleting police and providing a false name following a domestic dispute on Northville Place Drive at 4:18 a.m. on July 22.

A caller informed dispatch that there was an argument going on in the apartment below and heard doors slamming, a dog barking and a woman say, "I'm going to

call the police," at least once.

Retail fraud at Meljer

A man was arrested for shoplifting at the Meijer store at Haggerty and Eight Mile roads at 8 a.m. on July 22.

A loss prevention agent watched as the man selected the band Opeth's "Watershed" CD, removed the place wrapper from the package, removed the CD from the package and conceal the disc into the back pocket of his jeans.

The man paid for a 12-pack of beer and a lottery ticket at the cash register, but not the CD. The CD was valued at \$14.99.

CITY OF NORTHVILLE

Injury accident

A resident who lives on Saint Lawrence Boulevard was slightly injured at 2:30 p.m. on Aug. 21 when she was pulling into a parking space at Comerica Bank on 143 E. Dunlap St.

Her foot slipped off of the brake pedal, and she pressed on the gas. Her vehicle jumped the parking block and hit a clay planter, crush-ing it against the building. The woman struck her left shin on the

lower portion of the dash. The vehicle also struck the building, but there was no obvious

damage to the building

Malicious destruction

An employee of the Uniquely Yours flower shop at 156 N. Center St. reported that the delivery van he drives was damaged between 6 p m. Aug. 18 and 10 a.m. Aug. 19.

Someone used a black marker to scrawl some graffiti on the driver side panel at about the center point of the van. No witnesses or suspects have been identified.

Police were dispatched to the area of Lexington Boulevard south of Eight Mile Road about a car occupied by several subjects smashing a mailbox belonging to the caller's neighbor at 2:30 a.m. on Aug. 17.

The mailbox was completely broken off of its post.

Theft at Hiller's Market

Police were dispatched to Hiller's Market at 425 N. Center St. about a theft that occurred between 2 and 6 p.m. on Aug. 18.

An employee at the grocery store reported that someone took her purse from her locker at the store. There are no witnesses or suspects in the case.

Driving while intoxicated

A Detroit woman was arrested for operating while intoxicated at 10:50 p.m. Aug. 17 at South Center Street and Edward Hines

Drive. Police were dispatched to the area of Seven Mile and Sheldon Road about an intoxicated driver

dicitions * kitchens • cement • bathrooms Siding Obsements Oarditecture M SEGHI NOVATIONS

www.jimseghirenovations.com

"I found him very easy to work with, very accommodating and yery professional. He showed up when he said he would show up. He was on time with the project. He listened and had good suggestions and he was affordable!"

Pam & George South Lyon, MI



who said she was involved in an accident and may have had a broken arm.

The woman told police in slurred speech that her arm was broken. Officers could smell an odor of intoxicants on her breath as she spoke.

The woman's blood alcohol was more than three times over the legal limit of .07 percent. The woman said she had been drinking vodka and had consumed four or more drinks.

She said another car had hit her vehicle, with the driver leaving the scene. Both front airbags had been deployed in her vehicle, and it had extensive front-end damage.

A be-on-the-lookout to area departments was dispatched, with dispatch informing city of Northville officers that the Farming City Police Department responded to the notice a short time later, reporting that the vehicle in question matched a vehicle involved in an accident that had occurred in their city.





Gasoline theft reported

Police were called to the Mobil

The Novi resident used a Speed

gas station at 710 W. Eight Mile

Rd. about a motorist who did not

pay for their gas at 10:09 p m.

Aug. 14.

We'd like to know what you think



Need Fertilize

248-662-3030 734-266-6700 www.oakleyheating.com

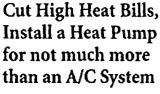






2 Ton 13 Seer A/C Installed from \$2125

High Efficiency A/C System Installed from \$2575



Heating & Cooling

A Heat Pump will Air Condition your home in the summer as well as heat it in the winter months when running with a furnace or air handling unit.

These units can save you as much as 50% on your energy consumption over having a high efficiency furnace alone. Call for details.

Heat Pump installed from \$3355.00





90+ High Efficiency Furnace Installed from \$2225.00

HT0042676

Package Furnace and A/C Systems Discounts

about the media!



Are you a:

- Sports junkie?
- Retiree?
- New mom?
- Graduate student?
- Self-proclaimed trend spotter?
- Working professional?
- Stay-at-home parent?
- **Treasure hunter?**
- Social butterfly?

ì

• News hound?

If you fit into any of these categories, our research team would like to talk to you about media and how you experience it.

> Interviews can be conducted in your home or at or near your office. Participants will receive a gift for their one-hour interview.

If you're interested, please send an email to mediaresearch1@hotmail.com. We're looking forward to talking to you!

0000018390

Northville jockey likes racing at new Pinnacle Race Course

He's competed for four decades

By Pam Fleming STAFF WRITER

Richard Rettele may almost be more at home on the back of a horse than he is in his own skin.

At age 68, the Northville resident has been racing about 40 years and is one of the jockeys racing at the new Pinnacle Race Course in Huron Township.

He and fellow jockey Roy Brooks, from Oklahoma City, are the two oldest quarter-horse riders still racing.

Born to race

"My father, Joe, was a jockey, and I had four brothers who were all jockeys, too," Rettele said.

His father is deceased, but his brothers are still around, although they've all retired from horse racing.

Rettele's wife, Carol, trains quarter horses, and he trains thoroughbreds.

His daughter, Kim, works at a large quarter-horse facility, JEH Stallion Station, in Pilot Point, Texas.

Rettele was born in Baileyville, Kan., and started his career as a jockey just south of Omaha, Neb. He's also raced in Colorado, Oklahoma and Michigan.

Track opened July 18

Located about 30 minutes from Northville near the I-275 and Sibley Road exit, the family-oriented Pinnacle track just opened July 18, launching a new era of thoroughbred racing in Michigan. With the theme, "Horsepower

Returns to Motor City," the race course was founded by Jerry Campbell of Jackson.

The inaugural season includes 63 days of racing through Nov. 2. with races beginning at 2:30 p.m. every Tuesday, Friday and Saturday.

Sunday racing, which ended Aug. 24, will be replaced with Monday racing this fall, also beginning at 2:30 p.m. Parking and admission to the track are fraciewished minimum bet of \$2 11 per race.

The \$720,000 Michigan Sires Stakes series will take place Saturday, Oct. 18, which will feature Michigan-bred horses in a variety of divisions.

Initial phase of facility

The initial phase of construction includes completion of a 1mile dirt track, a 12,000-squarefoot corporate pavilion and 600-



Photo by PAM FLEMiNG North- Pecurit

Jockey Richard Rettele of Northville with his horse at the new Pinnacle Race Course in Huron Township.

times himself but said he's a fast

healer.

"I just like the competition," he said. "And we've got some nice horses, so that makes it interesting That makes a lot of difference." Rettele, who sports a distinctive RR on his leather chaps, said he's 5-foot 6 and weighs 116-117 pounds.

"I don't have to worry about gaining, but a lot of them (jockeys) have to starve themselves to theep their weight down. "the said. " "Most of them don't eat on race day."

Jockeys weigh in before every race, including their gear, which is taken into consideration on their weight totals.

You've got about 3-4 pounds of equipment," Rettele said He said a couple of extra pounds don't mean much as far as a jockey's race times, but more than that can affect results

event," he said, "The more you practice, the better you get [1] work at it aren't very successful In his spare time, he hunts



THURSDAY • FRIDAY • SATURDAY • SUND

GIRL POWER: Downtown has really become female-friendly

About one-third local businesses owned by women

By Pam Fleming STAFF WRITER

When it comes to girl power, downtown Northville's definitely got it

In fact, about one-third of the more than 200 shopping, during establishments and service-oriented businesses are owned by women

This includes a restaurant, spa, apparel boutique, home décorshop, gallery, theater gift shop and law firm

"Northville is fortunate to have such a strong base of women-owned businesses," said Lori Ward, executive director of the Northville Downtown

Development Authority. "They have played a huge role in establishing Northville as a premier downtown in Michigan - a great place to work, shop and dine!

DDA funds series of ads

On Aug. 14, downtown Northville women business own-ers gathered in the Town Square for an opportunity to meet fellow business owners and be part of a photo shoot for a Crain's Detroit Business advertisement. The ad will run in the Sept. 15

issue, that will focus on women in business

This ad will follow a series of ads that ran in the business publication's July 21, 28, Aug. 4 and 18 issues.

"We had a great response to the photo shoot, with about 40 of our women business owners participating," Ward said. "This was also a great opportunity to show off our new Town Square."

Due to the size of the ad, names of business owners and their businesses did not appear.



However, all of the ads were created and funded by the DDA. so there was no charge to any of the local business women. Ward said

its charm

L. Ward

amenities and location (being only 30 miles northwest of downtown Detroit) make Northville an attractive choice for those looking to open a business

"Owning a business in Northville offers more than just a store front," Ward said. "Owners are part of a diverse family of businesses, including veterans such as Genitti's Hole-In-The-Wall and the Marquis Theatre. who always look forward to welcoming new members to the family.

"Retail, office space and business incentives are currently available to those interested in setting up shop in a prime location and a welcoming communiij.

pfleming@gannett com (248) 349-1700, ext. 105

For more information about downtown Northville's shopping, dining, upcoming entertainment and business opportunities, visit the DDA Web site at downtownnorthville.com or call (248) 349-0345.



Just as not all apples are red not all sap-phres are blue in fact, "fancy" applates may be colories or various shades of orange, yellow green, purple, or pirk The rarest and most prized of all the fancy applitres is padparadsha an orange-pirk gemstone found in Sri Lanka Its name is beheved to have come from the words or our own



Stay fit, work at it The veteran racer believes the

keys to being a good jockey are to stay fit and work at it "It's like any other sports

would say the riders who don t using beagles and coon dogs

pflemin⊊(*zew teom* (248) 349 17 → 105

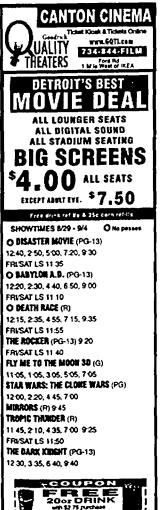
1,000 horse stalls. The track is located on 320 acres near Detroit Metro Airport.

J. J. Grace, stall superintendent, said 15 barns with 40 stalls to a barn are currently in use. with another 15 barns to open soon.

"I think it's going to be a good track," Rettele said. "The race track surface is good, and they've done everything they can to get it built quickly."

Just likes to compete

Rettele said he's won several \$100,000 races.



Also races guarterhorses

Rettele also races quarter horses at a track in Mt. Pleasant. He's at the track seven days a week. sometimes racing in two towns in one day.

"It's fun," he said, and he doesn't have plans to retire yet If you keep sound and healthy, that's the most important thing." Rettele said. "A lot of riders get injured."

He's been injured a lot of



Located at Novi Road at I-96 On Grand River between Beck & Novi Rds., Nov


Singalese word for the lotus flower, which has a similar color. While orange-colored sapphire is often called padparadscha experts agree that both pink and orange hugs must be present for the gemstone to truly earn its name. Those looking for a truly special gemstone should include. padparadscha on their lists. Its unusually beautiful color sets it guite apart from its Nue sister stores

The rare and the beautiful may come from all over the world, but you needs t travel any further than Novi to see them Discover the difference quality makes come all discous at WEINSTEIN JEWEI FRS OF NOVE We have coment of the

Whether you are senously shopping for a particular piece of jewelry, or sin dow shopping for the future, take some time from your busy day and enjoy a visit to 41990 Grand River Ave where we are licensed by the city of Novi to offer loans on jewelry. Our regular business hours are Tues 10 am - 6 pm, Wed 11 am -6 pm, Thurs & Fn 10 am -7 pm, & Sat 10 am 4 pm. We are closed Sun & Mon PH 248-347-0303

HINT Red sapphire is actually ruby ng from the time when peop do not realize that the stones we

١



re of at least \$250 per monch, excluding interest deposits, and we'll deposit \$100 mts pour account initian 30 days after the first. If chesting ac-ount is found within the first up months, Ragistar reserves the right to reclaim the \$100 deposit. See your Ragistar 5500 deposite available for new checking account customers sety Law existing Plagstar checking account). For a limited time, open a new personal checking account is an au strue recurring direct deposit takes place. Minumum opening deposit is 550, theref deposit must be existended within first 60 days of ac ount opening. All accounts must remain open and accounts direct deposit takes place. Minumum opening deposit is 550, theref deposit must be existended within first 60 days of ac ount opening. All accounts must remain open and ing with the provide details Flag ar with store a 1099 for the \$100. Offer bot good in conjunction with any other coupons or checking account offers. Some rectinition apply [imition 5] is deviced per address of the \$100. Offer subject to change or cancel and in the without notice

CELEBRATE: Let us tell everyone your big news: engagements, anniversaries, births, 😭

Cal Stone, editor (248) 349-1700, ext. 113 cstone@gannett.com PEOPLE OF NORTHVILL

Thursday, August 28, 2008 hometownlife.com

fax: (248) 349-9832

weddings...



Winners!

Michael and Derrick Roseberry were the winners of a yearly state park pass complements of the Friends of Maybury State Park at the family campout at the park sponsored by Northville Parks and Recreation, the Department of Natural Resources and Friends of Maybury. The Roseberrys are shown with Jerry Mittman (left), vice president of Friends.

ENGAGEMENTS



Flood & Porter

Ms. Melanie Flood of Allen Park announces the engagement of her daughter, Rebecca. to Brian Porter. The bride-elect, also the daughter of the late Kip Flood, is a 2000 graduate of Allen Park High School and a 2004 graduate of Eastern Michigan University. She is employed in the Human Resources department of the Ford Motor Company in Dearborn.

The groom-elect, son of Ted and Lynne Porter of Northville and is a 1998 graduate of Northville High School and a 2002 graduate of Purdue University. He is employed in the Broadcasting and Multimedia Department of Palace Sports and Entertainment in Auburn Hills. A Sept. 27 wedding is planned in Allen Park.



Ryan-Beechuk Hilary and Rachelle Ryan-Fabbrini, and the late Richard

SUBURBA

Suburban Acura

Ryan, of Northville announce the engagement of their daughter, Robyn Ryan, to Robert Beechuk, son of Dan and Lorraine Beechuk of Plymouth.

The bride-elect is a graduate of Northville High School and Western Michigan University. She is employed as a dietitian at the University of Michigan Hospital.

The groom-elect is a graduate of Catholic Central High School and Western Michigan University. He is employed as a pilot for Air Eagle Aviation. An August wedding is planned.



SUBURBAN Suburban Honda



SERVING CUSTOMERS for ears 2008 1883 0 store stall. Brie Burgers with Grilled Pears, **Caramelized Onions and** Groune **Garlic Aioli** Yield 4 half inch thick burgers 1 ¼ pound ground chuck 1/4 cup brie, diced 2 tablespoons of your favorite red wine or port

USDA Inspected,



Yield 4 half inch thick burgers 1 ¼ pound ground chuck ¼ cup brie, diced 2 tablespoons of your favorite red wine or ½ cup mayonnaise 2 teaspoons minced garlic 2 onions, thinly sliced 1 tablespoon olive oil 1 tablespoon brown sugar 1 pear, quartered and cored 4 ciabatta rolls or foccacia squares sliced 2 cups arugula or mixed greens 2 slices brie per burger for melting Combine ground chuck, diced brie and wine or port. Add salt and pepper to taste. Make into 4 half inch

Add salt and pepper to taste. Make into 4 half inch thick patties. Mix mayonnaise and garlic together. Add oil to sauté pan and heat over medium high heat, sauté onions with brown sugar stirring frequently until very brown, set aside. Grill pear slices just until marked. Over medium high flame grill burger until desired doneness, about 4 minutes per side for medium rare or when internal temperature reaches 160° F. Top with brie slices and melt. Grill rolls cut side down until lightly toasted about 2 minutes. Spread mayonnaise mix on bottom of roll, place burger on roll, then place caramelized onions on



Prices Effective through Labor Day, Monday, September 1, 2008

IN YOUR VOICE: Join in discussing our stories online at hometownlife.com

Cal Stone, editor (248) 349-1700, ext. 113 cstone@gannett.com

Northville Record

Cal Stone EDITOR Sue Roslek EXECUTIVE EDITOR Peter Neill VICE PRESIDENT/GENERAL MANAGER

Our fundamental purposes are to enhance the lives of our readers, nurture the home towns we serve and contribute to the business success of our customers.

School year offers chance for fresh start

After the three-day weekend before us, you may feel a difference in the atmosphere and attitudes in a community. The air will be a luttle crisper during morning commutes (driven in increased traffic with added concerns about large yellow buses), sports teams and players will put aside one pursuit for the start of new seasons in others, and "All Summer Long" will come to an end. Every conclusion is a chance for an optimistic approach to new

Every conclusion is a chance for an optimistic approach to new beginnings. We're hoping that the historical "bump" to the economy that marks the start of a new presidential administration repeats itself, a fresh start needed now more than ever as we bring to an end an eightyear period that sent a nation "from first to worst" in many ways.

For students in the district and their families, back to school time presents a clean slate of opportunity, with each classroom an unopened book waiting to be read. In general terms, the students, faculty and administration have established a respectable, better-than-average environment in which children may flourish. Teacher-to-student ratios, test scores, graduation rates and facilities and resources are in the better ranks among the state's schools, opportunities that families in many, many other districts would envy. We may question or challenge local authority on occasion, but we recognize that the potential here leaves no excuses for students to not put their best effort on the table.

We hope students, parents, teachers and the community-at-large will do what they've always done: Root for the home team, generate enthusiasm for programs both academic and extra-curricular, support local non-profit groups that are an equal partner with the school district, and carry on the spirit that keeps residents calling this community home. Before the weekend is over and the frenzy of fall begins, take a moment to appreciate what is offered, and let the season begin.

In Your Voice

The following are excerpts from readers participating in In Your Voice, our online forum for discussing issues at hometownlife.com.

■ GUEST COLUMN: Northville Township Supervisor Mark Abbo runs through annexation issue

Pretty sad. I like how the one gentleman put it, here we are congratulating ourselves when in reality it was the residents of Livonia who saved us.

p nellesme starts foble to

Principles? Integrity? That's what Abbo thinks he defended? The Annexation NO vote would have settled the "Developer" problem.

tempbox

The rhetoric about defending the economic development and residents was just that. The issues are decided - there doesn't seem much left to 'negotiate'.



Senate needs to learn to be a good neighbor

OPINION

Many have undoubtedly heard the phrase, "good fences make good neighbors." I prefer "good people make good neighbors." Three weeks ago our neighbors in Livonia epitomized my preferred quotation when they voted in support of Northville Township by opposing the annexation of the Highwood property.

Because they made their voices heard, new development and new jobs will come to life where today only empty buildings stand. I have great hope the property can be developed in a way that will bring prosperity and new opportunity to Northville Township and its neighbors in a way that is sensitive to the development's impact on our local residents and resources.

I must also take this opportunity to reiterate the importance of passing common-sense annexation reform. In March, I was proud to work with colleagues in the House of Representatives from both sides of the aisle to secure broad, bipartisan support for my plan to protect communities like Northville Township from divisive, unnecessary annexations. It passed 101-8 because it is good public policy and because we set aside partisan differences and instead came together like neighbors to work together in support of the common good.

Unfortunately, despite admirable efforts by Senator Bruce Patterson, my bill has been stymied by a Senate that has been unwilling to tear down the fence of partisanship and hold a vote to send my plan to the governor's desk. I know the Senate can be a good neighbor to urban townships if my bill is allowed a vote. That is why I am calling on the Senate to stop holding up my bill and vote to reform the annexation statute to prevent another annexation from pitting two neighboring communities against one another.

While working to reform annexation I learned that we can accomplish more by working together. This applies as much to our state as we work to diversify our economy, reform government and create jobs as it does for local communities working to secure responsible development. I will do my part and continue to ask my colleagues in the House and Senate to set aside partisan differences and work together to create the pedestrian crossings I have seen are clearly designated with white parallel and broad perpendicular lines on the roadway. The slight change in the shading of the paving bricks is, in my opinion, insufficient contrast for a motorist or even a pedestrian to identify exactly what is or is not the crosswalk.

Secondly, just to keep from hitting the sign, curb, or even the clock, I'm sure we all remember there are a lot of things the motorist must do precisely at the "clock crossing point." The roadway is narrow, now made even narrower with the crossing signs, and there are turns in the road required to navigate around the clock. Additionally, once inside the cross-walk, the clock, its island and the high flower bed obstruct the motorist's view to the left. While the clock, island and flowers are definitely aesthetically pleasing, they prevent a motorist from clearly seeing pedestrians entering the cross-walk from the left and across the street. Additionally, if there is only one

cross-walk, by law the motorist must stop before the first sign to yield to pedestrians crossing on the far side of the clock. A driver in the cross-walk while there are pedestrians in it is in violation. That's a long way, and a lot of obstructions in between, for a motorist to see diagonally across the road to the far side of the clock. Depending on where one is, I would say it is sometimes impossible to clearly see a pedestrian on the far side. Now add to this pedestrians crossing the road as if they are clearly visible and there is no oncoming traffic flow and you have a recipe for a disaster.

The third, and probably the most dangerous condition exists when a vehicle is proceeding west on Main Street and approaching the crossing point west of the clock. At the clock, on the north side is a loading zone in the middle of the cross-walk, or just before the west crosswalk if you assume are there two cross-walks. Somew, where a vehicle is in the loading zone, in addition to the previously mentioned obstructions on the left produced by the clock, island and raised flower bed, the motorist may have an obstructed view of pedestrians coming from the right - and all the while trying to avoid the generally larger vehicle parked in the loading zone, the signs and curbs and other distractions common to the clock area. When I was growing up, I was taught never to cross street from an area between

year. We hope to make you proud in the pool. Please come out and see us. Our first home meet at Northville High School is Thursday, September 11, at 6:30 p.m., against Walled Lake Northern. Go Mustangs!

Samantha Curry, Kara Folas, Nora Naughton and Jessica Weber

NHS Swim & Dive Team Captains

Safety Town thanks

Northville Parks and Recreation has concluded their 24th year of offering the prekindergarten children of Northville the opportunity to participate in the Safety Town program. Safety Town is a national program that teaches safety lessons through guest speakers, role playing, songs, videos and riding a vehicle through a "real" town.

This year, we were thrilled to see over 200 children participate. Safety Town continues to be a valued community tradition, and we are very appreciative of the involvement and support of our community.

Our special thanks to: Our teen volunteers; Community Financial - Northville for a generous contribution used for new supplies; Northville Township and city police and firefighters for attending the lessons and graduations; Northville Township Firefighters (IAF 3961) for providing the Safety Town participant T-shirts.

Keep an eye out for our Safety Town display at the Northville Victorian Festival. We will be located in front of the Northville Square on Main Street on Saturday, Sept. 13 and Sunday, Sept. 14 from noon to 4 p.m. Stop by and bring the kids to see a small snapshot of Safety Town and get those pre-kindergartners excited for Safety Town 2009.

Pat Brown

Vote against embryonic stem cell research

Unfortunately, there is a small margin between the November election and my 18th birthday that will prevent me from voting. The most important issue, to me beyond the presidential election, is the referendum to lift the restrictions on embryonic stemcell research. I wish I could have a hand in voting it down. Since I can't, I urge other Michiganders to vote against this referendum for the following reasons: Embryonic stem cell research is already allowed in Michigan, but it can only be funded by private enterprise. This referendum will not lift restrictions on the research itself, but allow the government to use your tax dollars to fund it. Contrary to media hype, embryonic stem cells show little hope. Many of the patients who have received experimental treatments have died as a direct result. On the other hand, adult stem cell research, which has received less funding and far less media attention, is currently being used to successfully treat 72 separate diseases. The use of embryonic stem cells is morally questionable. Because an embryo is the first stage of life, its destruction is directly linked with the abortion debate. Adult stem cells carry no such moral implications, Researchers are studying embryos in Michigan right now, and will continue to do so after the November election. The question is, the way Michigan's economy is right now, is it right for the government to take your hard-earned money and spend it on research that is morally questionable and that has thus far shown itself to be ineffective, if not dangerous?

Judge. I sincerely believe that Joe Barone is the superior candidate and that his election will serve the best interests of the 35th District Court.

Joe is a man of outstanding character with a terrific reputation in both the legal community and in our community at large. Joe and his wife, Maria, have built a thriving law practice in our community from the ground up by providing quality legal services to many residents of our community. Joe treats his clients. the courts, his opponents, the police agencies and our court staff with the utmost respect. Joe appears in our court multiple times per week on average. Joe is intelligent and comes to court well prepared. He doesn't try frivolous cases. When Joe takes a case to trial, he wins.

Joe Barone has the temperament and demeanor to become an outstanding judge. Joe Barone is a team player which will be a critical trait as our new third judge will be counted on to help contribute to the efficient operation and administration of our Court.

Joe Barone has a history of dedicated volunteer activities and financial support for good causes in our community. While public service is not a requirement for the position, most citizens I know want and expect our local judges to be actively involved in good causes, on their own time, to better our community.

Judicial Canon 7 says that a judge should not publicly endorse non-judicial candidates. This is because judges are entrusted to serve as checks on the other partisan branches of government. Judges, like other citizens, have a constitutional right to free speech in judicial elections.

While judges have the right to endorse judicial candidates, there are many legitimate reasons why judges might not endorse a candidate for judge, particularly in the district where they work:

1. Ultimately, they have to work with whoever preyails, which I am fully committed to , do.

2. There is the personal risk of political repercussions when it is the endorsing judge's time to run for re-election.

3. Personally, I have always been reluctant to endorse because I find it a bit arrogant to think that my endorsement or that of anyone else carries any great weight.

Judges are elected officials and employees of the state, not the court. Chief Judge Lowe antici-

Thursday, August 28, 2008 hometownlife com fax: (248) 349-9832

LEGISLATIVE

UPDATE

Energy bills must provide sensible standards at reasonable costs

The increasing costs of energy and the need to further Michigan's energy independence as well as find alternative energy sources are pressing issues. The Michigan Legislature must work to encourage private enterprise to pursue renewable energy, and we should reward cost-containment efforts. While renewable and alternative energies may not be the cure-all to Michigan's economic woes, nevertheless, Michigan has the highest electric rates of the Midwestern industrial states.

Two bills in the Legislature are attempting to address our energy concerns. House Bill 5524 amends Public Act 141 of 2000. The measure does the following: places a 10 percent cap on electric choice; calls for faster implementation of rate changes; establishes a statutory scheme for de-skewing rates (adjusting the rates that businesses and residents pay to more accurately reflect costs); establishes a certificate of need (CON) program for large expenditures; and imposes a generation surcharge.

In contrast to the House version, the goal of the Senate passed proposal, Senate Bill 213, is to use obtainable levels of renewable energy—such as using solar panels and wind turbines or capturing landfill gases—in a cost-effective manner. The Senate passed proposal provides Michigan residents with an income tax credit of \$2.00 per month to offset any higher electric charges incurred so that citizens do not have to pay for the higher costs of the renewable energy. Energy providers must annually notify customers of the total charges assessed for them to comply and remind residents they are entitled to an offsetting income tax credit.

The integrated standard will allow electric service providers to either produce or purchase a percentage of the electricity they sell to retail customers in Michigan from combined renewable energy, cleaner energy, or through energy efficiency resources such as compact fluorescent light bulbs, smart meters and other devices by the end of 2015. Under SB 213, some of the cost to residents may be refunded through an income tax credit.

HB 5524 and SB 213 are in conference committee. The Senate and House have been negotiating critical aspects of these measures for the past several weeks and will continue to do so. I will vigorously work to ensure that sensible standards for renewable and green energy are passed, at reasonable costs to the taxpayer.

Your feedback is always welcome. You can contact me by e-mail at: senncassis@senate michigan.gov, or toll free at 1-888-38-NANCY.



About Nancy Cassis

State Sen. Nancy Cassis (R-Novi) represents the 15th Senate District, which includes the townships of Commerce, Highland, Holly, Lyon, Milford, Novi, Rose, West Bioornfield and White Lake, as well as the villages of Holly, Milford and Wolverine Lake and the cities of Novi, Northville (the Oakland County portion), Orchard Lake, South Lyon, Walled Lake and Woxom. good policy that will help our state move forward, just as I have done with respect to annexation reform.

Marc R. Corriveau State Representative, 20th District

A reasonable question

Why would any Northville Township resident in his or her right mind ever shop at a Northville Township mall developed by REIS?

Chuck Nichols Northville Township

Cross-walk confusion

While well intentioned and undentably convenient, the pedestrian cross-walk at the Northville city clock needs to be reevaluated. In my opinion, the cross-walk was not well thought out and in its current state is dangerous to pedestrians by giving them a false sense of security and encouraging them to cross with impunity. What is not clear to me is exactly where the crossing is located or how many cross-walks there are.

Is the pedestrian crossing located between the two signs located east and west of the clock? The signage seems to imply this. While I didn't measure the distance between the signs, it appears to be a 40- to 50-foot wide cross-walk; certainly not a typical pedestrian crossing for a city like Northville. Or are there are two smaller crossings, each one east or west of the clock? There are concerns with either condition that I will explain. Part of my confusion stems from the absence of crossing lines on the roadway as required by the definition of "cross-walk" in the Michigan Vehicle Code. Most of

parked cars, or while obstructed or shadowed by any parked car. Unfortunately, this is exactly what the existing clock cross-walk is encouraging pedestrians to do.

This crossing needs to be reviewed by a knowledgeable pedestrian safety specialist and consideration given first to safety and traffic flow, with esthetics reserved. Otherwise, I believe jaywalking is safer for the pedestrian. At least most jaywalkers look both ways when crossing Main Street. The current cross-walk enables pedestrians not to.

Sarunas Mingela Northville

Thanks, township for the support and water!

The Northville High School Girls Swim & Dive team would like to offer its thanks and gratitude to the Northville Township Fire Department and the Northville community for supporting our fund-raising car washes this summer. The Girls Swim & Dive team conducted two car washes at the Northville Township Fire Hall on Six Mile Road across from Northville High School, which were both big successes.

The firefighters graciously provided space, water (through a big fire hose) and even rest rooms for our use during the two Saturday events, June 7 and Aug. 16. They could not have been any more accommodating and we deeply appreciate their support. We couldn't have done it without you!

Both our car washes were soapy traffic jams thanks to the overwhelming support of the community. We would especially like to thank all those soccer parents who drove through and donated after your games at Millennium Park. Your generosity will go a long way toward keeping our team in the swim this

Emily Morcos Novi

Barone best for 35th District Court

After a great deal of thought and reflection, I have decided to publicly endorse Joe Barone to be our new 35th District Court

pated the challenges and pressures that this judicial election would pose to our court employees and instituted a policy for the court employees which was designed to keep the court out of the election as much as possible, while safeguarding each employee's free speech right. Two of our three judges (the judges who will work with the successful candidate) voluntarily abided by this policy during the recent primary, which was a hard fought campaign by a qualified field of candidates. One judge opted to exercise his right to endorse a candidate which resulted in an uneven playing field It created the false perception that the other two judges either endorsed the same candidate, or that they had no opinion on the race. For this reason, I am taking a stand to support Joe Barone, who I believe is the best candidate.

Mark Gerou

Chief Judge Pro-Tem 35th District Court



We welcome your Letter to the Editor. Please include your name, address and phone number for verification.

We ask your letters be 400 words or less. We may edit for clarity, space and content.

Mail: Northville Record, Letters to the Editor, 104 W. Main Street, Suite 101, Northville, MI 48167

Fax: (248) 349-9832 E-mail: cstone@ gannett.com

Deadline: Letters must be received by noon on Tuesday to be published in the Thursday edition.

ł

٩,

HOT TICKET: A Head to the "Victorian Festival Clothing Sale" next Thursday at Mill Race Village

Cal Stone, editor (248) 349-1700, ext. 113 cstone@gannett.com

CALENDAR

Thursday, August 28, 2008 hometownlife.com fax: (248) 349-9832

Local Events

Northville Democratic Club **Obama Acceptance Speech** Party

TIME/DATE: Tonight when Sen. Obama gives his acceptance speech in Denver

LOCATION: The Havana Restaurant, S. Center St. **DETAILS: Everyone who** worked on the Obama campaign

is invited to attend and watch on four large-screen TVs. Door to Door Canvassing for

Obama TIME/DATE: 10 a.m. Saturday LOCATION: Meet at Starbuck's

in downtown Northville **DETAILS: Please RSVP with** Susan at (248) 374-3992 or SNich96@aol.com

Michigan Democratic Party State Convention

DATE: Saturday, Sept. 6 DETAILS: Join Gov. Granholm and Sen. Levin in Lansing. To vote at this convention, you must be current with your dues as a member of the Michigan Democratic Party and also an elected precinct delegate.

Shane McFarland Healthy **Kids Fun Run**

DATE: Sunday

TIME: Registration 8:45-9:15 a.m.; Start Times 9:30 a.m.-5 years and under; 9:35 a.m.-6-8 years old; 9:40 a.m.-9-12 years old; 9:45 a.m.-12-14 years old LOCATION: Lexington

Commons Park, 21201 Taft DETAILS: This half mile fun

run/walk is sponsored by Lydia Dunn, age 9 and Abby Jensen, age 8, to help Shane McFarland, age 5, who has Acute Lymphocyctic Leukemia and is going through chemotherapy. Registration fee is \$10 for kids up to age 14 and free for ages 15 to adult with an accompanying kid. Checks, cash or charge accepted. Entry fees are nonrefundable and tax deductible.

CONTACT: For more information, e-mall to abbylovessoc-"" cer@comcast.net or call Mary (Abby's mom) at (248) 380-0005

National Senior Center Month Celebration

TIME/DATE: 10 a.m.-1 p.m. Wednesday, Sept. 3

LOCATION: Northville Senior Center DETAILS: Come and see what

the Northville Senior Center is all about and has to offer, such as

LOCATION: Sherrus Gallery of Fine Art, 133 W. Main St., Suite 210

DETAILS: Opening Reception also includes drumming demonstrations by Julian Pavone, "The World's Youngest Drummer* from 7:15-8 p.m. Seprino shares the spotlight with Pavone in a remarkable fusion of music, video and five painting. Seprino's work is a unique brand of pop art. Included in the show are a series of paintings inspired by the young drummer. One painting making a debut will be given to Oprah Winfrey following this

show. CONTACT: (248) 380-0470 or sherrusgallery.com "Fall Bulbs for Spring

Color"

TIME/DATE: 6:30 p.m. Social, 7-8 p.m. Program Monday, Sept. 8

LOCATION: Northville City Hall, 214 W. Main St. **DETAILS: Hosted by** Gardeners of Northville and Novi. Presentation by English Gardens. Public welcome.

CONTACT: For more information, call (248) 349-2352 or visit our website gardenersnorthvillenovi.org.

Travel Show Extravaganza TIME/DATE: 10 am. Tuesday.

Sept. 9 LOCATION: Northville **Community Senior Center**

DETAILS: Come discover what great trips are planned. Join our great travel companies: Above and Beyond Tours; Brookside Travel: Shoreline Tours; Escapades Tours, Omega Tours; and Ed and Ted's Excellent Adventures. Open to the public ages 21 and over. Fun, food and prizes.

AAUW Northville-Novi Branch

September Meeting TIME/DATE: 5:30 p.m. Tuesday, Sept. 9 LOCATION: Country Club Village Clubhouse, Haggerty and Six Mile roads · DETAILS: Phillip Power: 21-21 founder and president of The Center for Michigan speaks on the topic "Is Michigan Broken?" Dessert and appetizer buffet. CONTACT: Harriet Sawyer at (734) 420-3270 Northville Home Tour "Timeless with a Twist"

TIME/DATE: 10 a.m.-4 p.m. Saturday, Sept. 13 LOCATION: Four homes and

one loft in downtown Northville S: Tickets are \$15 and DETAI

and puzzles (bring a notepad, calculator and almanac) while driving through Farmington, Livonia, Northville and Novi. The last clue takes you to a local restaurant where food and beverage may be purchased and prizes handed out. Cost is \$25 per person with one hundred percent of funds going to either charity, participants choice. Donations greater than \$25 also accepted. Registration deadline is one week prior to event. To register, contact Patricia at (248) 348-0063 or e-mail tsteinhelper@twmi.rr.com.

Crafter and Vendors Needed for Bizarre Bazaar

TIME/DATE: 8 a.m.-4 p.m. Saturday, Sept. 27 LOCATION: First United Methoidst Church, 777 W. Eight Mile Road

DETAILS: Crafters and vendors needed for the first annual Community Bizarre Bazaar to benefit Village Banking. Showcase your talent or business to hundreds of local customers. Booth space is going fast, the cost is low. For details about reserving a spot, call Karen at (248) 349-1144 ext. 18. Applications are due by Sept. 19.

Fall Fashion Fling Show and Dinner

TIME/DATE: 5:30 p.m. opening, 6-7 p.m. buffet dinner, 7 p.m. fashion show Friday, Sept. 19

LOCATION: Our Lady of Good Counsel Catholic Church. Social Hall, 47650 North Territorial Road, Plymouth

DETAILS: Annual fashion show by Fine Threads, Bridal Couture, Gigi's Mode, Maggie and Me, Van Dam's and Pure Fashions (for teens). Tickets are \$30 for ages 17 and older, \$20 for ages 16 and younger and must be purchased by Sept. 12. Evening includes buffet dinner by Family Affair Catering, fashion show, beverages (including wine) and door prizes. Tickets are available at stores listed above or call Sandy at (248) 344-7995 or Diane at (734) 455-2059.

Northville VFW Events LOCATION: 438 South Main

St CONTACT: (248) 349-5982 or the VFW at (248) 348-1490

Appraisal Fair and Bake **Good Sale**

too. Junior Books, Chat and Chow TIME/DATE: 4:15 p.m. Wednesday, Sept. 24

DETAILS: For kids in grades 4 and 5. Registration begins Tuesday, Sept. 2. Make friends, enjoy treats and a book discussion of "Ida B: And Her Plans to Maximize Fun, Avoid Disaster and (Possibly) Save the World" by Katherine Hannigan.

Tot Storytime TIME/DATE: 10:15 a.m. Mondays; 10:15 a.m. Wednesdays; or 11:30 a.m. Wednesdays, beginning the end of September

DETAILS: This six-week series of 30 minute Story time are for ages 2 and 4 with a caregiver. Registration begins Sept. 10. Call the library to register. Between The Lines: Adult **Book Discussion**

TIME/DATE: 7 p.m. Monday, Sept. 8

DETAILS: Join us for a discussion of "Year of Wonders: A Novel of the Plague" by Geraldine Brooks. **Internet Basics Class**

TIME/DATE: 6:30 p.m. Tuesday, Sept. 9

DETAILS: Learn how to search the Internet in this free two-hour class. Must be able to use a mouse. Participants will use a laptop. Call to register. Will TV Still Work in 2009?

TIME/DATE: 7 p.m. Wednesday, Sept. 10 **DETAILS: A representative** from Channel 7 (WXYZ) discusses the digital TV Conversion

occurring Feb. 17, 2009. **Cruising the Rivers of Europe** TIME/DATE: 7 p.m. Thursday,

Sept. 11 DETAILS: Discover Europe's scenic waterways at a leisurely pace in this free travelogue. Sponsored by Friends of the Northville District Library and

AAA of Michigan. Call (248) 349-3020 to register. Fall Used Book Sale TIME/DATE: 7-9 p.m. Thursday, Sept. 25 (Members Preview); 10 a.m.-5 p.m. Friday, Sept. 26, 10 a.m.-4 p.m. Saturday, Sept. 27; and 1-3 p.m. Sunday, Sept. 28 DETAILS: Great prices on

books, dvds, videos, audiobooks and more. Thursday is a Friends of Northville District Library Preview Sale with free coffee for members. Saturday prices are \$6 a bag and Sunday's are \$4 a bag.

Farmer's Market TIME/DATE: 8 a.m.-3 p.m.

DETAILS: Tickets are \$14.95 for children and \$16.95 for adult, not including tax or gratuity. Will open any date for 25 or more.

Dinner and Doo-Wop TIME/DATE: 6:30 p.m. Saturday, Sept. 13 - Bob Posch

and John Cionca TIME/DATE: 6:30 p.m. Friday, Oct. 10 - A Tribute to the Stars (Neil Diamond, Rod Stewart, Elvis, Buddy Holly)

TIME/DATE: 6:30 p.m. Saturday, Nov. 8 - The Reflections (Just Like Romeo and Juliet)

TIME/DATE: 11:30 a.m. Saturday, Nov. 8 - The **Reflections (Just Like Romeo** and Juliet)

DETAILS: The cost for the dinner theater shows are \$49.95 per person. The cost for the matinee lunch and show is \$35.

Genitti's Acting Workshops DATE: We will open any date for 10 or more.

DETAILS: Enjoy our famous family-style lunch or dinner, then practice voice and body movement with one of our actors on stage. Play theater games; take backstage tour: \$16.95 per person.

Marquis Theatre

LOCATION: 135 E. Main St. CONTACT: (248) 349-8110 or visit

northvillemarquistheatre.com Shoemaker and the Elves TIME/DATE: 2:30 p.m.

Saturday Sept. 6, 13 and 20; and 2:30 p.m. Sunday, Sept. 7, 14 and 21.

DETAILS: This musical version of the Shoemaker and the Elves is the classic tale of a hardworking shoemaker whose life is transformed and enriched when visited by some magical friends. Don't miss Gracie the elf, fly across the stage. No children under the age of 3. Tickets are \$8.50 each. Groups rates and reserved seating for 20 or more are available. Call the theatre for tickets.

Classic Movie Weekends TIME: 7 p.m. doors open, 7:30

p.m. movie starts DETAILS: Cost is \$5 which

includes a box of fresh popcorn. DATE: Friday, Sept. 5 -"Murder on the Orient Express"

DATE: Saturday, Sept. 6 -"Operation Petticoat"

DATE: Friday, Sept. 12 - "The Natural"

DATE: Saturday, Sept. 13 -"The Great Gatsby" Auditions for "Halloween

Hocus Pocus"

Baseline Folk Society Open Mic

DATE: Third Saturday of each month, Sept.-June

TIME: 7-9 p.m. LOCATION: Northville Art House, 215 Cady DETAILS: Enjoy traditional, folk and acoustic music in a casual setting. Five open mic spots available on first to sign up basis beginning at 6:15 p.m.

Tickets \$5 at the door.

CONTACT: (248) 344-0954

As The Page Turns

LOCATION: 149 North Center Street, Suite 102, Northville CONTACT: (248) 912-0085 or

www.asthepageturns.biz Bo's Lasting Lessons: The

Legendary Coach Teaches the **Timeless Fundamental of** Leadership

TIME/DATE: 7-9 p.m. Thursday, Sept. 4 DETAILS: Local sports writer,

radio show host and co-author, John Bacon, will meet and greet customers. Books available for sale.

"When One Door Closes: A Teen's Inspiring Journey" Book Signing

TIMĚ/DATE: 7-9 p.m. Wednesday, Sept. 10 DETAILS: Parents of Alex

Graham, who battled and lost her life to cancer, will talk about her inspirational journey. Refreshments served.

Barnes & Nobie

1274 or e-mail

crm2648@bn.com

Summer Storytimes

LOCATION: Barnes & Noble, 17111 Haggerty Road, near Six Mile Road CONTACT: For all events con-

tact Betsy Storrs at (248) 348-

TIME/DATE: Through Sept. 2

DETAILS: Children entering

grades one through six can read

any eight books, list them, and

record their favorite parts of the

book in their "Summer Reading

with Andrew Clements" journal.

They then bring their completed

journal to any Barnes & Noble to

receive a coupon for a free book

and enter to win an autographed

TIME/DATE: 11 a.m. Tuesdays

DETAILS: Storytimes are vari-

ous themes and involve story

reading followed by crafts,

games and activities.

copy of an Andrew Clements

Weekly Storytimes

and 7 p.m. Wednesdays

book.

trips, classes, games and much more. This event is free and refreshments will be available. CONTACT: (248) 349-4140

Sen. McCotter Office Hours

TIME/DATE: 11 a.m.-noon Thursday, Sept. 4 LOCATION: Northville Senior Center

DETAILS: A staff member from Sen. McCotter's office will be available to discuss issues and answer questions about any Federal issue.

Victorian Festival Clothing Sale

DATE: Thursday, Sept. 4 LOCATION Mill Race Village CONTACT: (248) 348-1845

First Friday Art Walk

TIME/DATE: 6-9 p.m. Friday, Sept. 5 **LOCATION:** Downtown

Northville

DETAILS: Enjoy a night filled with art exhibits, art demonstrations, refreshments and fun. Participating galleries are: The Art House, 215 W. Cady; Northville Gallery, 147 E. Main; Sherrus Gallery of Fine Art, 133 W. Main; Starring The Gallery, 118 W. Main; and The Tom James Gallery of Fine Art, 117 E. Main.

CONTACT: For more information, visit dowtownnorthville.com

Rocky Sperino Exhibit Wine and Cheese Opening

Reception, Exhibit and Sale TIME/DATE: 6-9 p.m. Friday, Sept. 5.

DATE: Exhibit runs until Sept. 30.

TIME: Regular gallery hours are 10 a.m.-7 p.m. Tuesday-Friday, 10 a.m.-5 p.m. Saturday and Noon-4 p.m. Sunday. Monday by appointment only.

1

are available at gardenviews, 202 W. Main; Northville Chamber of Commerce, 195 S. Main; Starring The gallery, 118 W. Main; and Pear-aphernalia, 184 E. Main. Ticket holders must be at least 10 years of age. Sponsored by AAUW Northville/Novi branch. CONTACT: Joyce Murdock, (734) 207-1942

Victorian Festival

TIME/DATE: 5-10:30 p.m. Friday, Sept. 12; Noon-10:30 p.m. Saturday, Sept. 13; and Noon-4 p.m. Sunday, Sept. 14 **DETAILS:** Parade begins Friday at 6:30 p.m. For the next two days, enjoy period costumes, free horse and carriage rides, storytellers, strolling musicians, kids games, food, street entertainment, four stages of entertainment, a Victorian Saloon and more. CONTACT: (248) 349-7640

Pooch Stroll

TIME/DATE: 9 am, Saturday, Sept. 13 LOCATION: Ford Field, 150 Hutton St.

DETAILS: Part of Walk Michigan. No cost. No pre-registration.

Road Rally Fundraiser for Animals

TIME/DATE: 6 -10 p.m. Saturday, Sept. 13 LOCATION: Oakland **Community College Parking Lot** DETAILS: This is a driving scavenger hunt to benefit the **Banfield Hospital Charitable Trust** Fund for families in need of monetary support for pets in need of medical treatment and Howell Nature Center to aid the rehabilitation of Injured wild animals. Participants will use clues

TIME/DATE: 1-5 p.m. Sunday, Sept. 24

DETAILS: Bring your antiques and valuables for appraisal during our own Antiques Roadshow. \$5 for each item. Accredited appraisers. Take home a dessert. Auxiliary sponsored. CONTACT: For more informa-

tion, call (248) 349-5982

Northville Eclipse Base Ball Club

DETAILS: The Eclipse Base Ball Club plays other vintage ball clubs by the rules of the 1860s. Home games are played at Ford Field in Northville. For a complete schedule, visit eclipsebbc.com.

TIME/DATE: Noon Sunday -Mighty River Hogs of Midland County

TIME/DATE: 7:30 p.m. Friday, Sept. 12 - Great Black Swamp Frogs of Sylvania

TIME/DATE: 1 p.m. Saturday, Sept. 13 - Mt. Clemens Regulars TIME/DATE: 1 p.m. Sunday, Sept. 14 - Greenfield Village Lah-De-Dahs

Northville District Library Weekly Activities

LOCATION: 212 W. Cady St., near Northville City Hall TIME/DAY: 10 a.m.-9 p.m. Monday-Thursday; 10 a.m.-5 p.m. Friday-Saturday; Sunday hours resume Sept. 7. CONTACT: (248) 349-3020 or northvillelibrary.org for information regarding programs and library materials.

The Library will be closed Monday, Sept. 1 for Labor Day. September is Library Card Sign-up Month

DETAILS: Kids, if you are a Northville resident and old enough to sign your own name, you can get your very own library card. Receive a special treat and enter a prize drawing

every Thursday, through Oct. LOCATION: Northville Downs

Parking Lot at the corner of Seven Mile and Center Street (Sheldon). DETAILS: On the first

Thursday of each month, from 8:30-9:30 a.m., Providence Park Hospital presents "Good For You", promoting healthy recipes and lifestyles. The "Chefs at the Market" program, third Thursday of the month at 8:30 a.m., features local chefs and free recipes and cooking demonstrations. Thursday, Sept. 18 will feature Chris Shelters of Edwards Cafe & Caterer. CONTACT: (248) 349-7640 or

northville.org

Genitti's Little Theater

LOCATION: 108 E. Main St. CONTACT: Call for reservations (248) 349-0522 or genittis.com

Surviving SamCo. TIME/DATE: 6:30 p.m. Thursday, Sept. 25; 7 p.m. Thursday, Sept. 11 and Nov. 6; 7 p.m. Friday, Oct. 3, 17 and 24;

6:30 p.m. Saturday, Aug. 30, Sept. 6, 20, 27 and Oct. 25; 7 p.m. Saturday, Oct. 4; 5:30 p.m. Monday, Oct. 13; 6:30 p.m. Wednesday, Sept. 17. Also 11:30 a.m. today.

DETAILS: Interactive Comedy Dinner Theater spoofing the popular Wholesale Warehouses. See a day in the life of underpaid sales associates and their high maintenance customers. Buying in bulk never felt so good. Dinner tickets are \$45 until Sept. 1 and \$49.95 after, lunch tickets are \$35.

Toy Chest, Children's Lunch Theater

TIME/DATE: 11:30 a.m. Saturday, Sept. 13. Special Halloween Performances 11:30 a.m. Saturday, Oct. 11, 18 and 25 - wear your costumes.

1

TIME/DATE: 6 p.m. Sunday, Sept. 7

DETAILS: For children ages 8-15. Sing "Do-Re-Mi" from "Sound of Music." Accompanist will be provided. Read a poem or a monologue, no longer than 90 seconds.

CONTACT: For more information, call (248) 349-8110 Auditions for "Stuart Little"

TIME/DATE: 6 p.m. Sunday, Sept. 14

DETAILS: Same as above for Hocus Pocus.

Tipping Point Theatre

LOCATION: 361 E. Cady St. CONTACT: (248) 347-0003 or visit tippingpointtheatre.org Improv at the Point

TIME/DATE: 8 p.m. first and third Tuesday of the month

DETAILS: Hilarious night of comedy in the style of the TV show "Whose Line is it Anyway". Features rotating cast of the best improv talent in the metro area. No two show alike. General seating tickets are available 7 p.m. at the door on the night of the performance, \$8.

CONTACT: (248) 347-0003 I Love You, You're Perfect, **Now Change**

TIME/DATE: 8 p.m. Thursday-Saturday, Sept. 3-5 (Preview)

TIME/DATE: 8 p.m. Thursday-Saturday, 3 p.m. Saturday and 2 p.m. Sunday Sept. 6 - Oct. 12

DETAILS: Tickets are \$23 senior/student and \$25 adult for Thursdays/Matinees; \$25 senior/student and \$28 adults for Friday-Saturday. Musical celebration of the mating game.

Improv 101 Adult Class TIME/DATE: 6:30-8:30 p.m.

Mondays, Sept. 8-Oct. 13

DETAILS: Join Second City alum and popular TPT performer Ouintin Hicks and learn the basics of improv. Performance on Oct. 14. Cost is \$175.

Solid Grounds CoffeeHouse LOCATION: 133 W. Main St.,

Northville CONTACT: (248) 348-9737 Open Mic Nite

TIME/DATE: 6-9 p.m. every Tuesday

Carol Smallwood, classical ouitarist

TIME/DATE: 10 a.m.-noon every Saturday

The Art House

Open 1-5 p.m. every Thursday-Sunday; 1-9 p.m. on "First Fridays" of the month. LOCATION: 215 Cady St. DETAILS: Admission to Art House shows is always free and open to the public. CONTACT: Northville Art

House (248) 344-0497 or northvillearts.org

Showcase 2008, A Northville Camera Club Exhibit

TIME/DATE: Opening artist reception 6-9 p.m. Friday, Sept. 5. Exhibit runs through Sept. 28 during regular gallery hours,

DETAILS: This exhibit highlights the medium of photography in the 21st century. It features recent works of members of the Northville Camera Club. Victorian Festival Extended

Hours

TIME/DATE: 1-8 p.m. Friday, Sept. 12; 11 a.m.-8 p.m. Saturday, Sept. 13; and Noon-4 p.m. Sunday, Sept. 14.

Plein Air Artists

TIME/DATE: 9 a.m.-4 p.m. Saturday, Sept. 13

DETAILS: The artists will be painting models dressed in Victorian attire in the Art House Gardens.

Maybury State Park

LOCATION: Eight Mile Road (between Beck and Napier roads.) State Park motor vehicle permit required for park entry;

\$6 daily, \$24 annually (\$6 annually for seniors 65 and older.) 2008 permits now available at park office, 20145 Beck Road. CONTACT: (248) 349-8390; Friends of Maybury (248) 349-3858 or Friendsof Maybury.org. Story Hour at Maybury

TIME/DATE: 10 a.m. the second Saturday from May to Sept.

DETAILS: For children ages 10 and under with an adult; bring a blanket and favorite stuffed friend; meet at the Concession building; rain or shine. For more information, call the Park Office at (248) 349-8390.

Mill Race Historical Village

LOCATION: 215 Griswold Ave., north of Main Street near Ford Field

DETAILS: Office open 9 a.m.-1 p.m. Monday-Friday. Village buildings open 1-4 p.m. Sundays June-Oct.

CONTACT: (248) 348-1845 Village Calendar *Grounds closed to public Thursday: 9 a.m. Archives

Open Friday: 9 a.m. Archives Open; 6:30 p.m. Rehearsal

Saturday: 3:45-5:45 p.m. Wedding*; 6 p.m. Rehearsal

Sunday: 10 a.m. Mill Creek Church; 10 a.m. Eclipse Base

Ball; 1-4 p.m. Village Open; 4:15-6:15 p.m. Wedding

Monday: Closed for Labor Day Tuesday: 9 a.m. Stone Gang Wednesday: 6:45 p.m.

Mindfulness Meditation Mill Race Village Open for

the Season

TIME/DATE: Buildings open 1-4 p.m. every Sunday from mid-June to mid-Oct.; grounds open daily from sunrise to sunset.

DETAILS: This historic Village includes seven buildings, dating from 1831 to the 1890's, moved from various parts of Northville; two more were re-constructed with the aid of period photographs and plans. A tenth structure, the 1850's General Store, is being re-assembled in the Village, having been moved board-by-board from its original Main Street location. Costumed docents inform visitors about the buildings, their contents, and Northville's past. Many week-

ふううず オ **Physical Therapy** Today by Dennis Engerer, P.T. ARCH ENEMY If your wet footprint consists of the ball of your foot, your heel, and a thin line connecting them on the outside of the foot, you have high arches. As a result, your arch doesn't collapse adequately inward to absorb shock after your

ends, a blacksmith, musicians, weavers and rug hookers demonstrate their crafts. No admission charge. Macy's "Shop for the Cause"

Benefits Mill Race Village DATE: Saturday, Sept. 20 DETAILS: In this program, shoppers buy a \$5 ticket, then take their tickets to Macy's Twelve Oaks Mall store on Saturday, Sept. 20. On that day only, savings of 10-20 percent are offered on most merchandise in the store - including sale items. Mill Race village benefits from the ticket sales. Tickets are available 9 a.m.-1 p.m. weekdays

and 1-4 p.m. Sundays at Mill Race Village Office, 215 Griswold St. and at Northville Candle and Gifts, 124 N. Center St. during regular business hours. For more information, call the Northville Historical Society at (248) 348-1845.

Northville Chamber of

Commerce LOCATION: 195 S. Main St., Northville CONTACT: (248) 349-7640 or

visit northville.org TGIF TIME/DATE: 8 a.m. Friday,

Sept. 26 LOCATION: Chamber Office

Regional Events

Health and Safety Fun Fest TIME/DATE: 10 am-3 p.m. Today

LÓCATION: Wayne County Department of Public Health, 33030 Van Born Road, between Venoy and Wayne roads, Wayne

DETAILS: Open to all Wayne County residents. Information for all ages on healthy living and taking proactive, preventive steps in health care. CONTACT: For more information, call (734) 727-7000

"Connections" Artist's Show TIME/DATE: 8 a m.-4 p.m.

OTLIGHT ON YOUR DENTAI Presented by Andrea S. Vivian, D.D.S. ARE YOU PARTIAL TO DENTURES

Some patients with missing teeth have neither enough remaning (or property positioned) teeth for a bridge nor sufficient bone for implants. In such cases, a

Monday-Friday, through Aug. 31 LOCATION: Nancy A. Fox Art Gallery, Assarian Cancer Center, Providence Center for the Healing Arts, 47601 Grand River Ave., Novi

DETAILS: Local Artist Jim Quinlan presents "Connections" a colorful exhibit of original painting from the artist's collection of watercolor and acrylic creations that looks at one man's perspective on life and nature.

Plymouth Canton Symphony Society Annual Meeting

TIME/DATE: 7 p.m. Wednesday

LOCATION: Plymouth District Library

DETAILS: This Annual Meeting will include a sneak peek at the new 2008-09 season. No cost and open to the public. Light refreshments served in honor of the 10th Anniversary season for Musical Director and Conductor, Nan Washburn. The Phymouth Symphony plays it's season concerts at Ward Presbyterian Church in Northville and the Penn Theatre in Plymouth. Orchestra Canton holds it's season at the Village Theater at Cherry Hill in Canton. For tickets and more information visit plymouthsymphony.org.

Academic Pathways **Cooperative Preschool Open** House

TIME/DATE: 6-8 p.m.

Wednesday LOCATION: 30330 Schoolcraft Road, Livonia

DETAILS: The preschool is currently enrolling for the 2008-09 school year. Class sessions are available as follows: 9:30-11:30 a.m. Monday, Wednesday, Friday for 4-year olds; 9:30-11:30 a.m. Tuesday and Thursday for 3-year olds. Afternoon classes also now available. Potty training is not required. Low cost tuition.

CONTACT: (734) 844-8147 or go to academicpath-

High School Track

BEXAR COUNTY- After using Thera-Gesic* on her aching thighs, 49 year old Mary Ann W. says she caught olympic fever and easily soared over the bar. When asked who witnessed the feat, she painlessly replied, "None of your dang business!"

Go painlessly with Thera-Gesic*

But wait, there's more!

Send calendar submissions via e-mail to cstone@gannett.com; by fax to (248) 349-9832; or by mail to Northville Record. 104 W. Main, Suite 101, Northville, MI 48167. Items must be received by noon on Tuesday to be included in Thursday's newspaper. Be sure to visit us online

at hometownlife.com for Senior Events, Clubs & Groups, Meetings, Church Events, Golf Outings, Class Reunions, Volunteer **Opportunities and lots more** In our Etcetera listing.

wayspreschool.com for more information.

Celebrate Life! 5K Run/Walk for Cancer

TIME/DATE: 9 a.m. Saturday, Sept: 13

Mary Mercy Hospital and nearby

DETAILS: All ages welcome to run/walk for fitness, fun and the cause. Awards given to top runners. Proceeds benefit uninsured or underinsured cancer patients. Want to top last year's total of \$13,00 and 400 runners/walkers. Register online at

www.active.com or complete a printable form for mail-in at www.stmarymercy.org. Cost is \$20 if registered by Sept. 5 and packet pick-up is Sept. 12 from noon-7 p.m. near the Our Lady of Hope Cancer Center. After Sept. 5, cost is \$25. Race day registration and packet pick-up is 7-8:30 a.m.

CONTACT: For information, call Carlos Junca at (734) 655-1402.

Growing with Master Gardeners Conference TIME/DATE: 9 a m.-4 p.m.



Michigan-Dearborn campus, DETAILS: This 20th annual all-

5th Annual Ladies Night Out - Plymouth Style

LOCATION: Downtown

DETAILS: Visit the participating stores and enjoy shopping, refreshments, enter to win gift baskets, receive free giveaways, and be pampered with minimakeovers, hand treatments and massages. Some discounts also available. Roses also handed out

TIME/DATE: 8 p.m. Friday and Saturday, Sept. 19, 20, 26, 27 and Oct. 3 and 4; 2 p.m. Sunday. Sept. 28 and Oct. 5


LOCATION: The Village Theater at Cherry Hill, 50400 Cherry Hill Road, Canton

adults, \$16 for seniors and children under age 18. Visit coupon code for a discount on tickets online. Directed and choreographed by Novi resident

3rd Annual Plus-Size Clothing Sale

TIME/DATE: 10 a.m.-4 p.m. Saturday, Sept. 20 LOCATION: St. Mary Mercy Hospital, Auditorium, 36475 Five Mile, Livonia

DETAILS: Reasonably priced,



Saturday, Sept. 13 LOCATION: University of

4901 Evergreen, Dearborn day educational program for environmentalists and gardeners of all levels includes two keynotes, classes, shopping and lunch. Sponsored by the UM-D **Environmental Interpretive** Center and organized by MGAWC volunteers.

CONTACT: For details and registration visit www.mgawc.org or call (734) 786-6860.

TIME/DATE: 6-9 p.m. Thursday, Sept. 18

Plymouth

by Mr. 48170.

"Hello Dolly"

DETAILS: Tickets are \$18 for www.spotlightplayers.net for a Barbara Bloom.

Rock Financial Showplace 46100 Grand River Ave., Novi

CONTACT: Call (248) 348-5600 or visit rockfinancialshowplace.com.

My Favorite Bead Show TIME/DATE: Noon-6 p.m. Friday; 10 a.m.-6 p.m. Saturday; 11 a.m.-5 p.m. Sunday

DETAILS: Show will feature over 40 bead vendors as well as free beading workshops throughout the event. Admission is \$6 for adults, ages 15 and under are free. \$5 parking.

HT00425819

gently used clothing for sale for

women (sizes 14-32) and men

(sizes 40-60, and up to 5 XL).

Bariatric Institute and St. Mary

CONTACT: For more informa-

Sponsored by the Michigan

tion, call (734) 655-2692.

Indo-Rock Fusion Concert

LOCATION: Ford Community

DETAILS: The group Indian

Ocean, playing a blend of classi-

cal, rock and blues will perform

Foundation, an international non-

CONTACT: For more informa-

tion and tickets, call (248) 601-

TIME/DATE: 7-10 p.m.

and Performing Arts Center

at this benefit for the Isha

profit service organization.

6362 or (734) 844-0528

"Barefoot in the Park"

Farmington

Sept. 28.

(248) 553-2955

DATE: Sept. 26 - Oct. 18

LOCATION: The Barn Theater,

DETAILS: This comic tale of

lights the hilarity of everyday life.

Tickets sell for \$13-\$15 with dist

'Senior Sunday" performance on

CONTACT: For more informa-

tion or to purchase tickets visit

farmingtonplayers.org or call

mismatched newlyweds high-

counts for groups of ten or

more. Special discounts are

available to seniors for the

Saturday, Sept. 20

Mercy Hospital.

abor dav

Woman High Jumps 3'11" at Local

LOCATION: Campus of St.

neighborhoods

This is called "supination," or underpronation, which can result in too much shock traveling up the legs Runners and exercise walkers whose feet supinate are prone

heel strikes the ground and trans-

fers weight to the ball of your foot.



to foot, ankle, knee, and leg injuries. To avoid problems, they should select running/walking shoes with as much midsole ne Engener, PT cushioning as

and possible avoid footgear with stability control devices, as they restrict supinators' needed inward foot motion We believe that knowledge is power and that by understanding your symptoms and learning about your physical health, you can speed recovery and prevent re-injury. Our highly specialized physical therapists treat a spectrum of injuries and physical conditions and are committed to achieving superior quality of care and your complete recovery. For further information, ca'l NORTHVILLE PHYSICAL REHABILIATATION PC We are located at 215 East Main, Suite B and can be reached by calling 248 349 9339. New patients are welcome.

P.S. If your wet footprint shows about half your arch, you have the most common foot type. It is likely that your foot is well balanced and absorbs shock well

www.northvillephysicalrehab.com

removable partial denture may replace the missing teeth. Partial dentures are composed of a cast metal base with clasping metal arms," which hold the denture in place

Pink plastic is baked over the metal to lend the appearance of gum tissue. Porcelain teeth are then set into the pink gum plastic to replace the missing teeth. The base of the partial denture rests ightly on gum tissue, which will change over time. To ensure a proper fit, therefore, it is necessary to visit the dentist at regular intervals for modification to the denture base

A yearly dental exam including cancer screening is recommended for all patients with partial or complete dentures.

Dental health is a lifelong process, and teeth are meant to last a lifetime When teeth are lost, however to gum disease, neglect, or frouma, there are ways to minimize the domage Removable partial dentures, full dentures, bridges and implants are just some of the tools dentists can use today to ensure a healthy smile We'll be glad to tell you of today's ophons for maximum smile pow Call us for an appointment at 734-453-9413. Our office is located at 496 W. Ann Arbor Trail, Ste. 201, Plymouth.

P.S. Because dentures, like teeth are subject to accumulations of bactena-laden plaque, they must be cleaned daily, like natural tee*n CE 09615776



Tanger היילי עיל גיין ב Tang 155 11.2

Buy direct from over 75 brand name outlets NIKE FACTORY STORE BANANA REPUBLIC FACTORY STORE VAN HEUSEN JONES NEW YORK TOMMY HILFIGER ADIDAS GAP OUTLET J.CREW RUE21 EDDIE BAUER OUTLET BATH & BODY WORKS OUTLET ANNE KLEIN JOURNEYS AND MORE

THE NORTHVILLE RECORD Published Each Thursday By The Northville Record 104 W. Main Street Northville, Michigan 48167 Periodical At Northville, Michigan

Subscription Rates:

\$

Inside Counties \$9 for 13 wks. home delivery, Outside Counties (in Michigan) are \$20 for 13 wks., prepaid. Out of state, \$25 for 13 wks.

The Northville Record is published by Federated Publications, inc a wholly owned subsidiary of Gannett Co. Inc. Postmaster, send address changes to: The Northville Record, 323 E. Grand River Ave., Howell, MI 48844. POLICY STATEMENT. All advertising published in The Northville Record is subject to the conditions stated in the applicable rate card, for a whole the promision the promision from the statement of the second to the conditions. copies of which are available from the advertising department. The Northville Record, 104 W. Main Street, Northville, Michigan 48167. (248-349-1700). The Northville Record reserves the right not to accept an advertiser's order. The Northville Record ad-lakers have no authority to bind this newspaper and only publication of an advertisement shall constitute final acceptance of the advertiser's order.

Publication Number USPS 3989-20

TangerOutlets

Howell, MI 1-96 at M-59, Exit 133 517-545-0500 Monday-Saturday 9-9, Sunday 10.6 Open Labor Day: 9am-6pm! www.tangeroutlet.com

We want to give you **EXTRA SAVINGS FOR YOUR VISIT** COUPON worth \$100's in savings Simply bring this ad to the Tanger Customer Service Center for your FREE Tanger Coopon Book, Expires 9-1-88, Limit one per person, Code 1529408

IN YOUR VOICE: Join in discussing our stories online at hometownlife.com

Cal Stone, editor (248) 349-1700, ext. 113 cstone@gannett.com

EDUCATION

Thursday, August 28, 2008 hometownlife com fax. (248) 349-9832

Love and Logic teaches positive parenting

By Chris Jackett STAFF WRITER

From the terrible 2s to the tiresome 20s, parenting has its hurdles.

Henry Ford Health System's Greg Oliver is offering help through the "Becoming a Love and Logic Parent" program.

Oliver, a psychologist and the program's director, brought the positive-parenting course to southeastern Michigan last year after he and Drs. Victor Gardner and Wiley Rosbury received training in Colorado for the national program.

"(We teach parents about) giving a problem back to the kid; not jump in, lecture and punish," Oliver said. "Get the kid to think how they're going to handle this, sharing control."

The eight-hour course is split

between four two-hour Tuesday evening sessions at Henry Ford Health locations in Novi, Dearborn, Troy and Sterling Heights. The four Novi sessions begin Sept. 9 at Henry Ford Health's Columbus Center campus on 12 Mile Road, west of Haggerty Road.

'Most of the common problems are defiance, disrespect, backtalk and attitude. It's usually about homework and chores,' Oliver said. "What we avoid is the traditional punishment where the parent becomes a strict enforcer.

The kids are still held accountable, but the parents aren't seen as the bad guy. The kids learn from the problem and direct anger at (the problem) instead of the parent. The big 'not to do' is showing anger, adding drama to the situa-



Oliver said the courses usually have between 10-15 parents each.

Love and Logic class Time: 6-8 p.m. Tuesdays Sept. 9-30 Location: Henry Ford

Medical Center – Columbus Center campus, 39450 12 Mile Road, west of Haggerty Road **Registration:** Call (800) 436-7936

Submitted photo

Greg Oliver, social worker with Behavioral Health Services at Henry Ford Health System, answers questions after a recent Love and Logic presentation.

He said a typical session alternates between lecture, questions.

group discussions and viewing film created specifically for the course. As part of the \$75-perparent registration fee, parents also receive a workbook complimenting the four-week course.

"It's a pretty even mix. Some parents come in that are still pregnant and want to get ready ahead of time. Middle school years are the most common," Oliver said. "We get a lot of good, positive feedback from the parents about how it's working at home."

He currently teaches the courses in Troy and Sterling Heights. while Gardner teaches in Novi and Rosbury in Dearborn.

With ongoing registration until the courses are filled. Oliver expects the program to continue growing. He said the program is sending three more psychologists to Colorado this year so more classes can be offered by the end

of the year. The Dearborn location will also debut a new course, "Effective Parenting of Toddlers and Preschoolers," Sept. 2 for parents of the younger age groups. The Dearborn location will also offer the "Becoming a Love and Logic Parent" course Oct. 21.

Parents interested in the Love and Logic program can take in a free sampling noon-1 p.m. Monday at Fairlane Medical Center, 19401 Hubbard Drive in Dearborn, or noon-1 p m. Wednesday at Sterling Heights Medical Center, 14500 Hall Road, near Lakeside Mall.

Call (800) 436-7936 for more information on classes or to register at the Novi. Dearborn, Troy or Sterling Heights locations.

> cjackett@gannett.com (248) 349-1700, ext. 122

Northville's Class of 2007 posts 97.49 percent graduation rate

Under new state formula

Northville Public Schools posted a graduation rate of 97.49 percent for Northville High School and a district graduation rate of 92.66 percent for the Class of 2007, according to a Michigan Department of Education report. The district graduation rate also factors in students who completed their education in 2007 as part of the special education center program at Cooke School, which is operated by Northville Public Schools.

The release of graduation rates for the class of 2007 marks the first time that Michigan has used

日本などにしている

a "four-year cohort" graduation rate. In order to comply with the federal No Child Left Behind (NCLB) Act of 2001, Michigan is moving to an accountability system in which a school's graduation rate includes only "ontime" graduates who earn regular diplomas within four years of entering high school. "We are proud that such a high

percentage of our students graduate each year," said Northville Superintendent Dr. Leonard R. Rezmierski, "It is our ultimate goal as educators to ensure that our students have the knowledge and skills they will need to be successful in college and the workplace."

The class of 2007 graduation rates for high schools and districts were calculated by tracking individual students who enrolled in ninth grade for the 2003-04 school year, and graduated in 2007 with a regular diploma.

Continuing students, who were not reported as diploma recipients, were recorded for accountability purposes under the new standards as "off-track."

As a result, seniors who sought additional credits during summer school (after completing their senior year) were not considered "on-time" graduates. The only students exempt from the "fouryear cohort" are those enrolled in home school or private school, those who move out of state before graduation, or those who are deceased.

This new graduation rate calculation also meets the guidelines provided by the National

Governor's Association (NGA). The formula has been adopted by all 50 states and is slated to be in place in at least 39 states by 2010. As more and more states implement the NGA standard, state-to-state comparisons of high school graduation rates will become more meaningful.

The use of the new formula will mean decreases in the graduation rates for most schools in Michigan. It also may mean that some schools will not meet the current NCLB target graduation rate of 80 percent. In the past, districts were allowed to count every student who earned a diploma, no matter how long it took them to finish.

There are a number of reasons why students may need more time to graduate. Some may benefit from a slower learning pace in order to master content and skills. Others may be recovering from an academic setback or poor life choice. And, others may be behind in courses or credits due to a long-term illness or fre-

quent family moves. It also is important to note that under the new formula those students not included in a school's or district's graduation rate cannot be assumed to be dropouts. Under the new graduation rate calculations, on-time graduates.

those who need more time, and those who transfer out of state must first be counted before determining how many students have dropped out.

"Still, even one dropout is one too many," Dr. Rezmierski said. 'As part of our ongoing school improvement efforts, we continue to develop interventions and support systems that ensure all our students maximize their potential for success in learning with the goal of earning their high school diploma.





 \mathbf{N}

BACK TO SCHOOL: State mediator called in for negotiations

continued from front page

said, "not to mention substantial savings down the road because future pay increases to the teachers will always be behind one year."

Boomer stated they are looking for a fair and equitable contract. "That's what it comes down to for all of our teachers."

And because no contract has been ratified, the district is allowed to impose a three-month school calendar, running through Thanksgiving.

The calendar they imposed is not one the teacher's bargaining unit supports," Boomer said. "We'd like a full calendar; it's part of a full contract."

Dates to remember

The Board of Education voted at the Aug. 19 meeting to set districtwide school calendar dates through Nov. 28 as negotiations continue between the school district and the Northville Education Association.

Teachers Report/Professional Day took place yesterday, with Teacher Work Day slated today. More calendar dates set by the board are:

 Aug. 29 and Sept. 1 — Labor Day Recess

 Sept. 2 — Friday Day for Students

 Sept. 22 — Professional Development Day (No school for students.)

 Nov. 4 — Professional Development Day (No school for students.)

• Nov. 27 and 28 -Thanksgiving Recess

•

The board also selected the fall Parent/Teacher Conference dates for the district's six elementary schools, two middle schools and one high school. Elementary school conferences will take place Nov. 13 and 14, with students having a half day of school in the morning on both days and the conferences scheduled in the afternoon and early evening. Middle school conferences will be Oct. 7 and 9, with the high school conferences planned Oct. 14 and 16.

The Michigan Employment Relations Commission, the state agency that resolves labor disputes involving public and private sector employees, has ruled that districts have the right to implement a calendar before the start of school in cases where a contract settlement has not been reached.

The Wayne Regional Educational Service Agency Board of Education has also established dates for Wayne County districts, as required by Public Act 101, for the five-year period from 2008-09 through the 2012-13 school year. Winter break will be Dec. 20, 2008-Jan. 4, 2009, returning Jan. 5. Spring break will be April 10-19, 2009, returning April 20.

Savings suggestions

Boomer, a fourth grade teacher with six years service in Northville, said they'd feel good getting a timely contract and not have to worry about contract negations while school is underway.

Additional suggestions the teachers' bargaining unit offered is a calendar year that would provide for a one-week February break.

The state says a district only has to close for Presidents Day in February.

Boomer says most districts close down for an entire week, and Northville teachers have offered to do that.

"The reason we offered is because of the savings to our district. It cuts down on all the operational costs covering energy, bus service and food service," he said. A public survey done throughout

the district on the subject of a February break showed families of Northville would be happy with a weeklong winter break, according to Boomer.

Another cost-cutting measure teachers offered is Early

Retirement Incentive (ERI). Those at the top end of the pay scale would be offered a buyout that, according to Boomer, allows the district to hire a new teacher in at less money, if the position needs replacing.

OEDMINCH

Boomer closed out his list of money-saving measures mentioning a hot topic.

Northville does not allow children of their teachers and other district employees to attend school in the district.

"Livonia and Farmington have open enrollment, and Novi has just started. If, for instance, 100 additional children of employees were enrolled in the district, they would receive a large amount of money. Right now, per pupil the dollar amount is \$8,543," Boomer said.

If the district is looking for more money, he added, open enrollment should be something to consider.

"Northville has a great education system," he said. "Some teachers may want the option of having their children attend Northville schools."

Negotiations ongoing

Northville Public schools officials and members of the teachers' union have met 10 times since negotiations began in March in an effort to reach a new collective bargaining agreement.

"We remain encouraged as negotiations with the Northville Education Association continue and are confident both parties will be able to reach a fair and equitable agreement," Wadsworth said.

Rezmierski said he's optimistic and genuinely hopeful that the district can reach a contract settlement with teachers and move on. "We're trying to be fair and equitable to everyone," he said. "The economy has caused a challenge across the board."

However, he's pleased where the district stands as far as the number of students attending Northville schools.

'Change is inevitable, but we're seeing more children coming to our schools," he said. "There's definitely a positive uptick in enrollment."

Summer's almost over; learning about to begin

It's time to store the beach balls and sandals and get out the backpacks and spiral notebooks.

With the Labor Day Weekend upon us, and school starting Tuesday in Northville, teachers like Angela Watts are preparing their classrooms for the 2008-09 school year

"I can't believe summer's already over, but I'm very excited to start the school year," said Watts, who teaches elective classes at Hillside Middle School.

Classes she teaches include physical education, keyboarding, study skills and performing arts. This will be her second year teaching at Hillside. Before that, she was the building substitute teacher at Hillside.

"I fell in love with this school," Watts said, recalling that her substitute teaching days were a great learning experience.

This week, she is preparing lesson plans for the upcoming semester, cleaning and preparing the classroom and getting materials ready for her students.

Students had a transition day on Monday, visiting the school and getting familiar with classrooms," Watts said. "They were able to come in with their parents, get their class schedule and find the various rooms." Fifth-graders had a chance to come to the school before the close of school last spring, but this was the first time they were able to come with their parents and see their class schedule.

"I'm really excited for the students to come back," Watts said. A resident of Plymouth, she graduated from Eastern Michigan

University in 2006 and is working on finishing her master's degree in special education at the University of Michigan Dearborn.

"When I grew up, I loved babysitting, so teaching young children became one of my passions," she said. "I've also taught dance for eight years and love working with children. I really want to make a difference in my student's lives and have a positive effect on their education.

Beyond MEAP, ACT scores

Leonard Rezmierski, Ph.D., superintendent of Northville Public Schools, said he can hardly believe summer's almost over.

"I can still remember shaking hands at graduation and handing out candy at the July 4th parade,' he said, adding that a series of events is slated in each building this week in preparation for the new school year.

"We use this week as a time for teachers to interact with their colleagues and get up to date on any legal changes regarding state or federal regulations, including such issues as homeland security, Rezmierski said.

"We also use this week to discuss impacts on the curriculum," he said. Rezmierski said the vast majority of teachers have already been in and out of their respective school buildings for a while preparing for the school year.

Rezmierski said data is currently on file for the MEAP (Michigan Education Assessment Program) and ACT (American College Testing) scores for Northville students, and the district is still reviewing them.

"We use these results to see if we are right on the beam or off the

mark," he said. "If we are not on the mark, we adapt our curriculum to meet the needs of the students. We're always tweaking our curriculum."

The district also looks at such data as how girls did versus boys. "You have to go 'inside' the scores," Rezmierski said. Year-toyear comparisons are also done with the various grades.

'These scores are a treasure trove of information," he said.

First day sets the tone

So, like it or not, summer's almost over, and next week the learning begins.

'We're delighted to welcome back our students and their families," Wadsworth said. "Our custodial and maintenance staff have done a wonderful job making sure the buildings are in fine shape, our busses and drivers are ready, and lunches will be served. And, the principals and teachers are looking forward to a great school year."

Rezmierski said next Tuesday, the first day of school, is one of the most important days of the school year.

"Each building has announcements and plans about how to welcome back students," Rezmierski said. "The whole system is started up, and this day sets the tone for the whole school year. It's a day of celebration. We're getting together and looking forward to the journey of the 2008-09 school year.

He sees the first day of school as a day of reconnecting.

"We're getting on with an important part of life in our society." Rezmierski said.

pfleming@gannett.com (248) 349-1700, ext. 105

CHARTER TOWNSHIP OF NORTHVILLE COUNTY OF WAYNE STATE OF MICHIGAN PUBLIC HEARING ON A BROWNFIELD PLAN OF THE CHARTER TOWNSHIP OF NORTHVILLE **BROWNFIELD REDEVELOPMENT AUTHORITY**

TO CALL INTERESTED PERSONS IN THE CHARTER TOWNSHIP OF NORTHVILLE:

PLEASE TAKE NOTICE that the Board of Trustees, of the Charter Township will hold a public hearing on Thursday, the 18th day of September, 2008, at 7:30 p.m. prevailing Eastern Time in the Charter Township of Northville Hall located at 44405 Six Mile Road, Northville, Michigan to consider the adoption of a resolution approving a Brownfield Plan for the Charter Township of Northville Brownfield Redevelopment Authority pursuant to and in accordance with Act No. 381 of Public Acts of 1996, as amended.

The property to which the proposed Brownfield Plan applies is the property located on Seven Mile Road, formerly known as the Northville Psychiatric Hospital, Northville, Michigan which is currently owned by REIS-Northville. Maps, plats and copies of the proposed Brownfield Plan are on file at the office of the Township Clerk for inspections during regular business hours. Any owner, resident, or taxpayer may appear at said Hearing and give testimony. At the public hearing, all interested persons desiring to address the

Board of Trustees shall be afforded an opportunity to be heard in ragard to the approval of the Brownfield Plan for the Charter Township of Northville Brownfield Redevelopment Authority. All aspects of the Brownfield Plan will be open for discussion at the public hearing. FURTHER INFORMATION may be obtained from the Township

Clerk This notice is given by the order of the Board of Trustees of the

Charter Township of Northville, Michigan.

SUE HILLEBRAND, CMC TOWNSHIP CLERK

Spinal Stenosis Severe Back, Sciatica or leg pain guide that

You Should Know About...Available free.

Detroit, MI. - Have you tried pills, injections, therapy, surgery or massage? Shane L. Stanley Doctor of Chiropractic offering The Severe Back, Sciatica, And Disc Pain Guide for local residents suffering from severe back, sciatica, and leg pain. Discover why your treatments have failedand a possible new solution that most doctors have not heard of. Call 1-800-469-3618 (24 hour recorded message) or go to:

www.midischerniation.com



Northville Newcomers

PUBLIC NOTICE TWP. OF NOVI

A Mini-Budget Public Hearing for the Twp. of Novi will be held Sept.

levied to support the proposed budget will be a

office. Individuals with disabilities requiring auxiliary aids or services should contact the Twp. of Novi clerk at 44020 Cotusford Rd., 48167, (248) 231-6210.

(8-28-08 NR 429743)

CITY OF NORTHVILLE NOTICE OF ENACTMENT ZONING ORDINANCE #08-04-08(Z)

NOTICE IS HEREBY. GIVEN that the Northville City Council has adopted Ordinance No. 08-04-08(Z) for the purpose of amending the Zoning Ordinance of the City of Northville regarding parking regulations. The following sections are amended: • Section 17.01.13 a / CBD Parking Requirement • Section 17.01.13b / Collective Parking Within the CBD

- Section 17.01.13c / Shared Parking Within the CBD Section 17.01.13d / CBD/Mixed Use Parking

 Section 26.02 / Definitions
 The City Council adopted said Ordinance on August 18, 2008, with an effective date of September 5, 2008. The complete text of the ordian ce amendment is available for public review at the City of Northville Municipal Building, Office of the City Clerk or the Building Department, 215 W. Main Street, Northville, Michigan, 48167, 248-349-1300, Monday through Friday, between the hours of 8 00 a.m. to 4:30 p.m. RICHARD STARLING

DIANNE MASSA

9, 2008 at 8:00 pm at 43976 Cottisford Rd. The property tax millage rate proposed to be

subject of this hearing. A copy of the budget is available for public inspection at the clerk's

& Neighbors

Welcome Back Membership Drive & Kickoff Events

<u>September 10, 9:00–11:00 a.m.</u>

Northville Hills Golf Club, Main Banquet Room

Complimentary Continental Breakfast Provided for Paid Members S6 for guests (will apply toward membership fee if guest joins at the Kickoff)

Join our club in September ~ Renew your membership ~ Bring a guest!

RSVP IS REQUIRED BY SEPTEMBER 3rd Helen Wotherspoon hwotherspoon@comcast.net 248.924.3019 or Pam Grigsby pgrigsby3338@yahoo.com 248.348.3944

****** **RSVPI MARK YOUR CALENDAR! PLAN TO ATTEND!** Exciting Events Planned for 2008/2009 Join one of many Interest Groups!

Northville Newcomers & Neighbors welcomes residents of Northville and surrounding communities; newcomers and long term residents.

Home Care by Seniors for Seniors

There's a huge difference in the kind of home care you can receive from someone who really understands what your life is like as a senior The concerns you have. The need for independence. Someone who like you, has a little living under his or her bet.



Handyman Services

and more

Our loving, caring compassionate seniors are there to help. We offer all the services you need to stay in your own home, living independently

- Companion Care
- Housekeeping Services
- Meal Preparation/Cooking
- Personal Care
- Overnight and 24-hour Care
- Transportation
- Shopping

1

SENIORS Helping SENIORS^{*} Doctor's Appointments a way to give and to receive

Call us today it's just like getting a little help from your friends. If you're interested in becoming a provider, we would like to hear from you too

2-8-224-2477 www.seniorshelpingseniors.com

09008 Each office a independently owned and operated Al tradenatis are registered tradenatis of Corporate Mutual Resources Incorporated BUILDING OFFICIAL (8-28-08 NR 428950)

> NORTHVILLE PARKS AND RECREATION **ADVERTISEMENT FOR BIDS** 2008-2009 TRANSPORTATION

Northville Parks and Recreation is soliciting bids for round trip trans-portation services from December 1, 2008 through November 30, 2009 or Northville Parks and Recreation programs.

SERVICES

Northville Parks and Recreation will accept sealed bids until Monday, September 8, 2008, 11:00 a.m. local time, at Northville City Hall, 215 West Main Street, Northville, MI 48167, at which time all proposals received shall be publicly opened and read aloud. Bid specifications and proposal forms may be obtained from Northville Parks and Recreation. For further details contact Nichole Passmore, Recreation Supervisor at 248-349-0203 x1408.

The City of Northville reserves the right to accept or reject any or all bids which is the best interest of the Northville Parks and Recreation program.

TRACI SINCOCK DIRECTOR OF PARKS AND RECREATION DIANNE MASSA CITY CLERK

SUE A. HILLEBRAND

CLERK

CITY CLERK

(8-28-08 NR 429302)

CHARTER TOWNSHIP **OF NORTHVILLE** CODE OF ORDINANCE ZONING AMENDMENT TO CHAPTER 170 ADOPTED

The following ordinance amendment was adopted at the August 21,

2008 regular meeting of the Board of Trustees. Article 24 - Landscape Standards 170-24.2 - Definitions

Canopy/Street Tree - A deciduous tree which has a height of 25 feet or more and a trunk with at least five (5) feet of clear stem at maturity.

170-24.10 - Street trees, medians, cul-de-sacs and driveway entrances

- Street trees shall be provided within all public rights-of-ways and private road easements at a rate of one (1) tree per 40 linear feet of road frontage, rounded upward to the next whole number.
- Medians and boulevard entrances shall be planted with one (1) canopy tree, or two (2) ornamental trees per 30 feet of length,
- rounded upward to the next whole number. Public rights-of-way shall be planted with sod or other suitable live ground cover, and shall be maintained by the owner or occupant of the adjacent property. A complete copy of the adopted ordinance is available in the Clerk's

office at Township Hall during regular business hours, 8:30 A.M. to 4:30 P.M., Monday through Friday and on the Township Website <u>Http:// www.twp.northville.ml.us</u>. This amendment will become effective upon publication.

(8-28-08 NR 429659)

AUGUST 21. 2008 - REGULAR MEETING **CHARTER TOWNSHIP OF NORTHVILLE BOARD OF TRUSTEES**

SYNOPSIS

Thursday, August 21, 2008 DATE:

7:30 p.m. 44405 Six Mile Road TIME:

(8-28 & 9-4-08 NR 429745)

PLACE:

CALL TO ORDER: Supervisor Abbo called the meeting to order at

7:30 pm ROLL CALL: Mark Abbo, Sue Hillebrand, (excused Absent) Richard Henningsen, Marjorie Banner, Marv Gans, Chnstopher Roosen, Brad

PLEDGE OF ALLEGIANCE:

1. Agendas: A. Approve Consent and Regular Agendas - approved.

Appointments, Presentations. Resolutions Announcements:

A. Re-appoint John Palmer to Historic District Commission approved

B. Re-appoint Carol Poenisch to Historic District Commission -approved.

C. Re-appoint Joseph Xuereb to Economic Development Corporation and Brownfield Redevelopment Authority - approved D. Resolutions 2008, 120 - 125 - approved

Public Hearings: A. Set Public Hearing for September 18, 2008 - Truth and Taxation - approved.

B. Set Public Hearing for September 18, 2008 - Brownfield Redevelopment Authority - approved. 4. Brief Public Comments & Questions: Representative

Corriveau and several Stop Annexation members gave personal accounts of the Annexation Issue. Supervisor Abbo thanked everyone who helped work on the annexation. Residents had several questions re: **REIS** agreement.

New Business: 5.

A. Five Mile Water Main Replacement - County Resolution approved

- S M.A.R.T. 2009 Municipal Credit Contract approved. Elevated Water Tower Payment #14 approved. В.
- D. 2006 Distribution System Improvements -Payment #8 -
- approved

3.

- E. Five Mile Road Booster Station - Payment #14 - approved.
- Fire Department All-Terrain vehicle purchase approved. Fire Department Vehicle purchase approved. F.
- H.

2009 Preliminary Budget - approved. Northville Village Center HPUD Agreement Amendments approved.

J. Hills of Crestwood Detention Pond Maintenance - Payment #1 - approved.

K. Five Mile Water Main Replacement - Phase 2- Payment #3 approved.

CWW Grant Resolution - approved. Seven Mile Road Sanitary Sewer Extension - Payment #2 М. approved N. Township Prosecutor recommendation - approved.

- O. Liquor License CVS approved Unfinished Business: None.

Ordinances: A. Article 24 - Landscape Standards amendment Adoption - approved.

Bills Payable: A. Bills payable in the amount of \$2,673,998.50 approved.

Board Communication & Reports: Reports were given by Mark Abbo, Richard Henningsen, Marjorie Banner, Marv Gans, Christopher Roosen, Brad Werner Chip Snider.

10. Any other business or public comment for the Board of Trustees:

11. Adjournment: Meeting adjourned at 9:00 p.m. The minutes (draft) will be available in the Clerk's office after September 4, 2008.

(8-28-08 NR 429719)

RESPECTFULLY SUBMITTED: SUE A. HILLEBRAND, CMC

¢

Northville Public Schools 2009-09 Bus Schedules

	NORTH Rur: ArSC 1 2:44 2 2:45 3 2:47 4 2:48	P SUADAER UN & SUARYBROOK UN 9 SUMMER UN & AUTUMIN PARK BLVD 9 AUTUMIN PARK BLVD & SUARYBROOK UN	6 646 7 6.43 8 649 10 655 11 656 12 657	SCENIC HARBOUR DR & LEHIGH LN SCENIC HARBOUR DR & CRYSTAL LAKE (SCENIC HARBOUR DR & CRYSTAL LAKE (18651 SHELDON RD SA 18585 SHELDON RD SHELDON RD SHELDON RD	6 64 7 64 9 8 64 9 64 10 65 11 65	SALVER SPRING DR & DARTMOUTH PL SWAN LAKE DR & SALVER SPRING DR T8791 INNSBROOK DR RYER ST & JOHNSON AVE	16 252 p 17 252 p 18 253 p 19 253 p 20 255 p	49900 NINE MILE RD W 50191 NINE MILE RD W 50345 NINE MILE RD W 22339 ROBERTS ROBERTS RD & SUNDAY DR	Run. XXSP 45 1 6.37.a 47305 SEVEN MILE RD 2 6.37.a 47041 SEVEN MILE RD 3 6.63.a 46800 SEVEN MILE RD 4 6.39.a SEVEN MILE RD & AXX.LEAF LN 5 6.40.a 46155 SEVEN MILE RD
	5 250 6 251 7 253 8 254 9 256 10 257 11 258 12 300 13 301 14 302	BURLINGTON CT & White Prices DR White Prices DR & Dress DR & Dress DR ARGYLE ST & White Prices DR ARGYLE ST & White Prices DR SHILD DR SHILD DR 22975 BECK RD BECKENHAM CT & BECKENHAM BLYD 47858 BECOENHAM BLYD 22539 KENSINGTON p 22473 KENSINGTON	13 6.58 Run GHS 1 2.36 2 2.37 3 2.38 4 2.40 5 2.41 6 2.43 7 2.43	18101 SHELDON RD 0 09 19703 SEVEN MALE RD 10 9 10 9 10 9 10 9 10 9 10 10601 SEVEN MALE RD 10 10501 SEVEN MALE RD 10 50501 SEVEN MALE RD 10 50501 SEVEN MALE RD 10 1050 SEVEN MALE RD 10 50991 SEVEN MALE RD 10 1007 ANGEL BLVD	Run. MAKS 1 231 2 234 3 235 4 240 5 241 6 242 7 244 8 245	P 48080 EIGHT MILE W P 20210 WESTVEW DR P 20005 WESTVEW DR P ELMSMERE DR & GLENHILL DR P ANDOVER DR & WHITEAITE DR P ANDOVER DR & COLOSPRING DR P OLDSPRING DR & MILL POND CT	21 256 p 22 257 p 23 259 p 24 300 p 1 6.19 a 2 621 a 3 621 a 4 622 a 5 622 a	22192 HILLSIDE DR MAPER RD & WALSIA ST 21550 NAPIER 43 NINKE MILE RD W & AMBERLUND CT 47950 NINE MILE RD W 43185 N NE MILE RD W	6 6 42 a SPRING DR & OROHARD DR 7 6.42 a OROHARD DR & THAYER BLVD 8 6.43 a EXTON DR & THAYER BLVD 9 6.43 a EXTON DR & THAYER BLVD 9 6.43 a EXTON DR & THAYER BLVD 10 6.46 a 619 FARBROOK ST 11 6.47 a 4582 SEVEN MILE RD 12 6.47 a 4582 SEVEN MILE RD 13 6.48 a 4537 SEVEN MILE RD 14 6.49 a 45330 SEVEN MILE RD 15 6.52 a 17965 BECK RD
	15 3 C4 Run 1 6 36 1 6 36 6 37 3 6 38 4 4 6 40 5 5 6 41 6 6 6 42 7 8 6 463 9 9 6.453 7	P 21355 BECK RD A-GP 38 SUMMER UN & SUMMYBROOK UN SUMMER UN & AUTUAN PARK BLYD AUTUAN PARK BLYD & SUMYBROOK UN MHTEMALL ST & ARCYLE ST BURLINGTON CT & White Pines DR White Pines DR & C-ESHIBE CT ARGYLE ST & White Pines DR SHILD CT & SHILD DR	8 244 9 245 10 247 11 248 13 249 14 254 15 255 16 256 17 257 18 258 19 300	p 18919 BAYBERRY WAY p HEATHER RIDGE DR & ACSE TER p HEATHER RIDGE DR & Engles Nest p HEATHER RIDGE OR & LAUSEL NOGE CT p HEATHER RIDGE OR & LAUSEL RIDGE CT p HEATHER RIDGE OR & LAUSEL RIDGE CT p 17512 CRESTBROOK DR p 4525 SEVEN MALE RD p 453045 SEVEN MALE RD p 45365 SEVEN MALE RD p 4755 SEVEN MALE RD	Run MAS 1 639 2 641 3 642 4 643 5 643 6 645 7 650 8 651 Run NHSC	SPR.NSFIELD DR & MORGAN BLVD W COLDSPRING DR & LALL POND CT COLDSPRING DR & COLDSPRING CT ANDOVER DR & COLDSPRING DR ANDOVER DR & COLDSPRING DR ANDOVER DR & COLDSPRING DR ANDOVER DR & GLENHTL DR 20210 WESTVIEW DR 30	6 623a 7 626a 8 627a 10 629a 11 629a 12 6629a 13 631a 14 632a 15 6323	48593 X-XE MILE RD W 22843 VASULOS CT 22875 VASULOS CT 48905 X-XE MALE RD W 49260 NIXE MALE RD W 49550 X-XE MILE RD W 49900 NIXE MILE RD W 50191 X-XE MILE RD W 50240 NIXE MILE RD W 50240 NIXE MILE RD W	Run. YHSD Q2 1 234 p YELLOWSTONE OR & FREESTONE DR 2 235 p JOHNSON CREEK DR & BLACK RIVER DR 3 236 p FREESTONE DR & JOHNSON CREEK DR 4 240 p LIVINGSTON DR & ALGONOUN DR 5 240 p LIVINGSTON DR & COLEVINLE DR 6 241 p LIVINGSTON DR & COLEVINLE DR 7 242 p LIVINGSTON DR & GENNOOR DR 7 243 p GLENNOOR DR & LIVINGSTOK DA 9 244 p GLENNOOR DR & COLEVILLE DR 10 245 p GLENNOOR DR & LIVINGSTOK DA
	10 6.491 11 6501 12 6524 13 6534 14 6554 15 6564 Runc 1 237 (2 238 (2	BECKENHAM BLYD & BECKENHAM CT 47858 BECKENHAM BLYD 22539 KENSINGTON 22473 KENSINGTON 22003 BECK RD 21355 BECK RD BHSD BHSD 47530 BELLAGIO DR	Runc GHSP 1 636 2 637 3 637 4 640 5 641 6 642 7 643 8 647	09 a 49770 SEVEN MILE RO a MAYBURY UN & SEVEN MILE RO a SEVEN MILE RO & VIA PAZZA a 10601 SEVEN MILE RO a 10313 SEVEN MILE RO a 10305 SEVEN MILE RO a 50951 SEVEN MILE RO a 50951 SEVEN MILE RO	1 237 2 237 3 238 4 239 5 240 6 240 7 241 8 243 9 243 10 244 11 245	p FAIRFIELD CT & COACHWOOD CIR p 43754 COACHWOOD CIR p E NORTHYLLE TR & DELTA DR p E NORTHYLLE TR & MEADOW TR p 40783 NOPTHYLLE TR p W NORTHYLLE TR & MEADOW TR p DELTA DR & MAPLE HILL DR p DELTA R & MAPLE HILL DR p T7848 MAPLE HILL DR	17 634a 18 636a 19 6356 20 639a 21 640a 22 640a 23 640a 24 644a Rurc SHSO	NAPER RO & MUSA ST Part Place DR & Part Place CT 22192 HILLSDE DR ROBERTS RO & SUNDAY DR 22339 ROBERTS RD 22111 GARFIELD RD 21800 GARFIELD RD DEER RUA & GARF ELD RD 19	11 247 p 49436 N GLACIER 12 249 p MORYINGSIDE & DOVER 13 250 p SGLACIER & DOVER 14 251 p MURberry WAY & VENCE CT 15 252 p MURberry WAY & VENCE CT 16 253 p Westminister DR & MURberry WAY 17 254 p PARKSIDE DR & GLACIER S 18 255 p PARKSIDE DR & BALLDER DR 19 256 p PARKSIDE DR & BALLDER DR 257 p PARKSIDE DR & BOULDER DR R
	2 2.30 3 239 4 240 5 241 5 241 5 243 7 244 8 245 9 247 9 247 10 245 11 250 11 250 12 251 p	47765 BELLAGIO DR 47281 STRATORO UN YORK MILLS CIR & BARCLAY DR DARTMOOR DR & BARCLAY DR GALWAY DR & DARTMOOR DR CARLISLE CT & GALWAY DR 21700 DALEVIEW WORCESTER DR & DALEVIEW WORCESTER DR & PRIMEETON BLYD	9 6.48 10 6.49 11 6.49 12 650 13 651 14 652 15 654 15 654 15 655 17 656 18 657	A LAUREL RIDGE CT & CRESTBROOK DR HEATHER RIDGE DR & BAYBERRY WAY HEATHER RIDGE DR & BAYBERRY WAY HEATHER RIDGE DR & BOSE TER BAYBERRY WAY & ROSE TER 19064 ANGELL BLVD 49525 SEVEN MILE RD 49545 SEVEN MILE RD 44565 SEVEN MILE RD 44555 SEVEN MILE RD	Run. NHSP 1 641; 2 642; 3 642; 4 643; 5 644; 5 644; 7 645; 8 647;	30 40456 COACHWOOD CIR 40523 COACHWOOD CIR 40764 COACHWOOD CIR 6 ENORTHYNLE TR & DELTA DR 8 ENORTHYNLE TR & MEADOW TR 40783 NORTHYLLE TR 40783 NORTHYLLE TR 0 CELTA DR & WAPLE HILL DR	1 237 p 2 236 p 3 239 p 4 241 p 5 243 p 6 244 p 7 245 p 8 246 p 9 247 p 10 243 p	NOVI ST & ALLEN DA REED ST & MAPLEWOOD ST LANGFILD DR & CANTERBURY GAUWAY DA & WESTRIDGE LN CARRINGTON DA & LLY DR N ELY DR S & DEBRA LN LARRY DR & JEFREY DR MORGAN CIR & LARRY DR MORGAN CIR & LARRY DR MORGAN CIR & MORGAN BLYD E TRANSPORTATION DR & TAFT RD	21 258 p CARRIAGE WAY & LIVINGSTON DR Run. YHSP 02 1 627 a YELLOWSTONE DR & FREESTONE DR 2 628 a JOHRSON CREEX DR & BLACK RVER DR 3 629 a FREESTONE DR & JOHNSON CREEX OR 4 633 a LIVINGSTON DR & ALGONGUTA DR 5 633 a LIVINGSTON DR & COURVILLE DR 6 634 a LIVINGSTON DR & COURVILLE DR 6 634 a LIVINGSTON DR & COURVILLE DR 7 635 a LIVINGSTON DR & WARWOK CT 8 638 a LIVINGSTON DR & LIVINGSTON DR
	Run: BHSP 1 636 a 2 6.37 a 3 639 a 4 640 a 5 642 a 6 643 a 7 644 a 8 546 a 9 647 a 10 648 a	WORCESTER DR & PRINCETON BLVD WORCESTER DR & DALEVIEW	19 6.58 a Run: HirSD 1 234 (2 2.55 p 3 237 (4 2.40 p 5 2.41 p 6 2.42 p 7 2.43 p 8 2.44 p 9 2.45 p	46 18098 CASCADE DR 18217 CASCADE DR 17460 CEDAR LAXE CIR FARMCREST UN & WINCHESTER DR FARMCREST UN & WHEXTLEY DR 41864 WATERFALL DR WATERFALL DR WATERFALL DR	9 648 10 649 11 649 12 650 Run. Natissi 1 208 2 218 3 229 4 237 5 239	VICTOR DR & WAPLE HELL DR 17843 MAPLE HELL DR VICTOR DR & VICTOR CT 11 45705 RIVIERA DR 45136 RAVELERA DR 45329 NORTHVIEW 22330 Lancaster	R.n. SHSP 1 6412 2 6413 3 6433 4 6433 4 6433 5 6443 6 6452 7 6453 8 6443 8 6453 9 6513 10 6523 11 6533	19 20016 TAFT RD TAFT RD & TRANSPORTATION DR MORGAN CIR & MORGAN BLYD E MORGAN CIR & MORGAN BLYD E LARRY DR & JEFRRY DR ELY DR S & DEBRA LN CARRINGTON DR & LEY DR N GALWAY DR & WESTRIDGE LN LANGFIELD DR & CAN'ERBURY REED ST & MARLEWOOD ST MORG ST & MURLEWOOD ST	9 637.a GLENMOOR OR & COURVILLE DR 10 638.a CARRAGE WAY & ALGONOUN DR 11 640a 4906 N GLACER 12 642a MORNLASSIDE & DOVER 13 643a S GLACER & DOVER 14 644a MUDERY WAY & VENCE CT 15 6.45a MUDERY WAY & MUDERY CT 16 6.46a Westminister DR & MUDERY WAY 17 6.47a PARKSDE DR & GLOCER DR 18 6.43a PARKSDE DR & BOULDER DR 19 6.43a PARKSDE DR & MUDERY WAY
	11 649a 12 650a Run, 1 235p 2 237p 3 238p 4 239p 5 241p 6 243p	4750 BELLAGIO DH FLORENCE DA & RAVELLO CT 47765 BELLAGIO DR CHSD 04 CENTER ST N & LAKE ST CENTER ST N & LAKE ST 21660 CENTER ST N BEDFORD & CENTER ST N 22101 CHELSEA UN BELNINGTON DR & MYSTIC FOREST WWYSEDROUGH UN & MYSTIC FOREST	10 245p 11 246p 12 246p 13 249p 14 250p 15 251p Runt HHSP 1 634a 2 636a 3 636a	42048 CRESTVEW CIR 42176 CRESTVEW CIR WATERMEEL DR & WATERMEEL CT CREST DR & WATERALL DR WATERFALL DR & BRADVER POMMEADOW DR & PONVALLEY DR 46 FARMCREST LN & WHEATLEY DR 41526 WATERFALL DR 41826 WATERFALL DR	Run NHSSE 1 6/29 a 2 6/36 a 3 6.49 a 4 6/57 a Run: 0HSD 1 2/36 p 2 2/36 p 3 2/37 p 4 2/37 p	22045 YORX M LLS CIR 45929 NORTWYEW 41318 RAYBLAN DR 45795 RIVIERA DR 25 16677 SHERWOOD LN 48226 BINGHAMPTON DR 48270 BINGHAMPTON DR	11 653 a Run THSD 1 234 p 2 235 p 3 236 p 4 237 p 5 238 p 6 239 p 7 240 p 8 240 p 9 241 p	NOVI ST & ALLEN CR 47 HUNTINGCROSS DR & STEEPLE PATH DUNBARTON DR & FOXTON DR WAYCROFT DR & LICHTSWAY DR FORD WAY DR & LICEDS ST FORD WAY DR & LICDWAY DR 44455 MIDWAY DR ROUNDVIEW DR & MIDWAY DR 44310 ROUNDVIEW DR	20 6 50 a PARKSIDE DR & BOULDER DR 21 6 51 a CARRIAGE WAY & LYANGSTON DR Run. 20150 12 1 221 p 10735 SDL MILE RD 2 223 p 8308 MAPIER RD 3 224 p 8882 MAPIER RD 4 225 p 9220 MAPIER RD 5 226 p 9550 NAPIER RD 6 227 p 9015 MAPIER RD 6 227 p 921049 HAVTER RDGE 8 232 p 9520 CHUBE RD
	8 247 p 9 2.51 p 10 2 53 p 11 2 55 p R.n. CHSP 6.35 a 6.35 a 6.45 a 6.45 a 5 6.45 a	MYSTIC FOREST & MOLEAN CT COTTISFORD ST & COTTISFORD CT 44119 BROOKWOOD 43495 VERD CT 04 22101 CHELSEA UN BENNINGTON DR & MYSTIC FOREST WINASBORDUGH UN & MYSTIC FOREST MYSTIC FOREST & MOLEAN CT COTTISFORD ST & MOLEAN CT	4 637a 5 638a 6 639a 7 640a 8 642a 9 642a 10 643a 11 644a 12 645a 13 648a 14 650a	WINCHESTER DR & CRESTV.EW CIR 42048 CRESTVEW CIR 42176 CRESTVEW CIR WATERWHEEL DR & WATERWHEEL CT CREST DR & WATERWHEEL CT CREST DR & WATERALL DR WATERFALL DR & BRADNER POAVEADOW DR & POAVELOW CT SIX MICHESTER DR & POAVELOW CT SIX MICHESTER DR & POAVELOW CT SIX MICHE RD & CEDAR LAKE CIR 18098 CASCADE DR	5 239p 6 239p 7 241p 9 243p 10 244p 11 244p 12 246p 13 247p 14 252p 15 253p	STONERIDGE DR & PARKSHORE DR 17832 PAR/SHORE DR 1826 PAR/SHORE DR CLARMONT CIR & A PAR/SHORE DR CLARMONT CIR & A PAR/SHORE DR CLARMONT CIR & A FOUR SEASONS BLVD FOUR SEASONS BLVD & MARREL HEA/D R MANOR WOOD DR & MISSION PO/NTE MANOR WOOD DR & MISSION PO/NTE MANOR WOOD DR & MISSION PO/NTE 18651 ROGE RD RIDGE RD & RIDGE CT	Run THSP T 638a 2 639a 3 6.41a 4 641a 5 6.43a 6 644a 7 644a 8 645a	47 HUATINGCROSS DR & STEEPLE PATH DUXBARTON DR & FOXTON DR WAYCROFT DR & LIGHTSWAY DR FORD WAY DR & LIEDS ST FORD WAY DR & MIDWAY DR 44455 MIDWAY DR 44510 ROUNDYJEW DR 45168 ROUNDYJEW DR	8 232 p 9620 CHUBA RO 9 238 p 20755 R.CH.MON_O 10 238 p RCM/00 & BR DAL 11 239 p 21130 Equestnan Run ZHSP 'r 12 1 627 a 20300 BECK RO 2 630 a 21130 Equestnan 3 631 a RCMM0N & BR.DAL 4 632 a 20755 RUCHMOND 5 636 a 9015 NAPIER RO 6 637 a 9550 MAPER RD
		4119 BROOKWOOD 43421 COTTSFORD ST BEDFORD & CENTER ST N 21660 CENTER ST N & ELY DA S CENTER ST N & ELY DA S CENTER ST N & LAKE ST 225 GREWOLD ST GREWOLD ST GREWOLD ST GREWOLD ST ELGAT MALE W & MORTHMALE PL DR	15 651 a Run HSO 1 229 p 2 231 p 3 232 p 4 233 p 15 5 d L23 5 8 	18217 CASCADE DR 33 21380 CHUE8 RD 52272 NOVE MALE RD W POPPLETON & FERNDALE DR CYPRUS DR & Perce DR 99:0000000 RD & CYPRUS DR CARRINGTON DR & CYPRUS DR 52001 NEWE MULE RD W	16 253 p 17 254 p 18 255 p 19 256 p Run: OHSP 1 640 a 2 640 a 2 640 a 2 640 a 4 642 a 5 643 a	17675 RIDGE RD 17535 RIDGE RD 25 18651 RIDGE RD		23 LEXINGTON BLVD N & BRISTOL CT LEXINGTON BLVD N & CHARLESTON CT I LEXINGTON BLVD N & CHARLESTON CT I XATR RO & BNYRE DR 22300 TAFT RD NIKE MALE RO W & MAYD DR NIKE MALE RO W & MAYD DR NIKEL SDR & MIKE MALE RO W 4434 SCENIC LN 45273 SERINTY DR & VISTA LN 45373 SERINTY DR	7 6.37.a 3220 NAPIER RD 8 6.41.a 9620 CHUBB RD 9 6.44.a 21049 HUNTER RDGE 10 6.43.a 8882 NAPIER RD 11 6.43.a 8882 NAPIER RD 12 6.51.a 10735 SXI MILE RD L D D D LE SCHOOL
4 5 6 7 8 9 11 1 1 1 1	246 p 247 p 250 p 251 p 1 252 p 2 255 p 3 256 p	41849 EIGHT MILE W WOODCREEK BLVD & WOODR:DGE CT WOODCREEK BLVD & KALBROOK CT EIGHT MILE W & WINTERGREEK OR EIGHT MILE W & SPRJNG LN DANIELLE DR & CAMBRIDGE CT WINDRIDGE OR & DANIELLE DR WINDRIDGE DR & LAGEND CT MEADOWBROOK RD & HARBERT CT 19151 MEADOWBROOK RD SEVEN WALE RD & PLESON OR	9 2.36 p 10 2.37 p 11 2.39 p 12 2.39 p Run: HSP 1 6.33 a 2 6.33 a 3 6.34 a 4 6.35 a 5 6.37 a	52051 NINE MILE NINE MILE RO W & S.ACCHEOK 23071 NAPER RO 23111 NAPER RO 23071 NAPIER RO 23071 NAPIER RO NINE MILE RO W & SINCHEOX 52001 NINE MILE RO W CARRINGTON DR & CYPRUS DR	6 6461 7 649a 8 650a 9 650a 10 651a 11 652a 12 653a 13 654a 14 655a 15 656a 16 657a	16577 SHEPWOO LN 48276 BANGHAMPTON DR 48370 BINGHAMPTON DR 48397 STONERIDGE DR STOMERIDGE DR & PARKSHORE DR 17282 PARKSHORE DR 18226 PARKSHORE DR CLARMONT CIR & & PARKSHORE DR CLARMONT CIR & & PARKSHORE DR CLARMONT CIR & & CLOVER MILL CT CLARMONT CIR & & CLOVER MILL CT CLARMONT CIR & & POUR SEASONS BLVD FOUR SEASONS BLVD & MARBLE HEAD DR	11 249p 12 251p 13 252p 14 253p 15 253p 15 253p 15 253p 16 633a 2 634a 3 637a 4 638a	IDONSIDE CT & CUMBERLIAND IDONSIDE CT & CUMBERLIAND GAUMAY DR & BEDFORD GAUMAY DR & COMAEMARA GAUMAY DR & KAIRLISH DR 23 LEDINGTON BLYD N & CHARLESTON CT LEXINGTON BLYD N & BRISTOL CT TATT RD & BYRNE OR 23200 TUYE RD	Run. A Hrit. 10 1 3.10 p 23071 MAPIER RD 2 3.11 p NIVE MLE RD W & S.MCHECK 3 3.12 p 52237 CARRINGTON DR 4 3.15 p 21420 CHUBB RD 5 3.18 p 21643 HUNTER R.DGE 6 320 p 9615 MAPIER RD 7 321 p 9637 NAPIER 8 322 p 9601 NAPIER 9 323 p 9166 NAPIER
1 1 1 1 1 1 1 1 1 1 1 1 1 1 1 1 1 1 1	5 300 p 7 301 p 8 302 p 9 303 p 0 304 p 1 395 p 2 307 p 3 368 p	SMOCK & STONELEIGH ST OPPOLLO ST & FRY RD MAXWELL ST & OPPOLLO ST 19476 MAXWELL ST STONELEIGH ST & MAR LYN ST SEVEN MILE RD & MORTHR JOE DR 19200 MORTHRIDGE DR HARBOURI VL DR & SEVEN M LE RD SEVEN M LE RD & CORLINA DR 39	6 638 a 7 638 a 8 639 a 9 640 a 10 641 a 11 642 a 12 644 a R_n JHSD 1 2:36 p 2 2:36 p	CYPRUS DR & CURITS CT CYPRUS DR & DURCHILL CT CYPRUS DR & DURCHILL CT CYPRUS DR & Perez DR POPPLETON & FERNDALE DR S2272 NWE WILE RD W S2051 N'NE MILE RD W 21550 IMPLER RD 21550 IMPLER RD 44 47122 IMAIN ST W 47065 MAIN ST W	17 658 a 18 700 a Run. OTC 1 744 a Run. PHSD 1 236 p 2 238 p 3 240 p 4 241 p	MANOR WOOD DR & MISSION POINTE MANOR WOOD DR & AEWCASTLE CT 20 29999 BECK RD 42 20300 BECK RD 45952 GREENROGE DR N BEACON WOODS & Nivaley Northfield & GREENROGE DR	5 6.39 a 6 640 a 7 641 a 8 643 a 9 644 a 10 645 a 11 645 a 12 647 a 13 643 a 14 643 a 15 649 a	NRE MILE ROW & MAYO DR NRE MILE ROW & MAYO DR NRELLS OR & NXE MILE ROW 43875 NINE MLE ROW 4383 SCHOLE DN SERENITY DR & VSTA LN 4578 SEREVITY DR IFONS DE CT & DURGENAND CLVBERLAND & CENTER ST N GLUNAY DR & RONEDARA GAUNAY DR & ROTHORE DR	Run. A1HIL 10 1 725 a 23071 NAPER RD 2 726 a NME MILE RD W & S.MCHECK 3 727 a 5237 CARSINGTON DR 4 730 a 21420 CHUBB RD 5 7.33 a 21171 HUNTER RIDGE 6 7.34 a 21049 HUNTER RIDGE 7 7.37 a 9637 NAPER RD 8 7.37 a 9637 NAPER 9 7.38 a 9601 NAPER 10 7.39 a 966 NAPER
1 2 3 4 5 6 7 8 9 10	6 25 a 6 26 a 6 27 a 6 28 a 8 30 a 6 31 a 6 34 a 6 35 a	256 GRISWOLD ST GRISWOLD ST & NORTHVILLE PL DR EIGHT MILE W & NORTHVILLE PL DR 41849 EIGHT MALE W WOODCREEK BLVD & FALLBROOK CT UDOCREEK BLVD & FALLBROOK CT EIGHT MILE W & WETREREEN CIR EIGHT MILE W & SPRING LN DAVRELLE DR & CAMBRIDGE CT 39729 GOLFVIEW DR WYJCRIDGE DR & LEGEND CT	3 237 p 4 238 p 5 239 p 6 240 p 7 241 p 8 243 p 9 245 p 10 245 p 11 245 p 12 248 p 13 250 p	MAIN ST W & WESTHOLL ST MAIN ST W & WOODHILL RD FONKER RD & CLEWENT RD CLEWENT RD & WOODHILL RD 640 POTOMUC ST 629 MAIN ST W CLEWENT RD & NORTON CT CLEMENT RD & NEESON ST CLEWENT RD & SUMSET ST CLEWENT RD & SUMSET ST CLEWENT RD & FREDERICK ST 46860 SEVEN MILE	5 2429 6 2439 7 2459 8 2469 9 2479 10 2489 11 2499 12 2509 R.n. PHSP 1 641a	2023 WOODEEND DR WOODEEND DR & GREENRIDGE DR LAATHORN LN & ORGWIDDEN DR S CHIGWIDDEN DR S & DUNSANY RD BATTLEFORD UN & SUMMERSDE LN STANSTEAD RJ & ELMSWERE DR ELMSWERE DR & SCHIGWIDDEN DR E ELMSWERE DR & CHIGWIDDEN DR E 42 45952 GREENRIDGE DR	16 6502 Run VHSD 1 234 p 2 235 p 3 237 p 4 238 p 5 239 p 6 240 p 7 241 p 8 242 p	GUNAY DA & KURUSH DR 43 WINCHESTER DR & BANBURY RD WINCHESTER DR & DUNDALK LN 41418 RAYSURN DR RAYSURN DR & STONE HAVEN RD RAYSURN DR & FARK UN WHTE HAVEN DR & KNIGHTSFORD RD WEATHERRELD DR & MIGHTSFORD RD WEATHERRELD DR & PAPLERY UN	Run AHILD 38 1 323 p ABERDEEN DR & SARWA DR 2 325 p ABERDEEN DR & SHLD CT 3 327 p BECKEWHAM BLVD & BECKEWHAM CT 4 329 p 47865 BECKEWHAM BLVD & BECKEWHAM CT 5 330 p 22539 KENSINGTON 6 331 p NINK MILE RO W & KENSINGTON 7 332 p 47950 NINK MILE 8 332 p 43245 NINK MILE RD W
12 13 14 15 16 17 18 19 20 21 21 22	5393 6423 6433 6453 6453 6453 6453 6453 6453 645	19151 MEADOWBROOK RD MEADOWBROOK RD & HARBERT CT SEVEN MILE RD & PARSON DR SMOOK & STONELIGH ST OPPOLLO ST & FRY RD MAXWELL ST & OPPOLLO ST 19476 MAXWELL ST STONELEIGH ST & MARILYI ST SEVEN MILE RD & NORTHR DGE DR 19200 NORTHRIDGE DR HARBOLR VL DR & SEVEN MILE RD	Run, JHSP 1 6.44 a 2 644 a 3 645 a 4 646 a 5 648 a 6 650 a 7 651 a 8 652 a 9 653 a	44 47122 MAIN ST W 47085 MAIN ST W MAIN ST W & WESTHEL ST MAIN ST W & WOODHELL RD 649 ROTOMAC ST CLEMENT RD & MOOHELL RD CLEMENT RD & FORMER RD CLEMENT RD & FORMER RD CLEMENT RD & FORMER RD	2 643 a 3 644 a 4 645 a 5 645 a 6 648 a 7 649 a 8 650 a 9 652 a 10 653 a 11 653 a	N BEACON WOODS & N valley Nottriel & GREENRIDGE DR 20217 WOODBEND DR WOODBEND DR & GREENRIDGE DR LANTHORN LIN & CHIGWIDDEN DR S CHIGWIDDEN DR S & DUNSANY RD BATTLEFORD LIN & SUMMERSIDE LIN STANSTEAD RD & ELINSVERE DR ELINSMERE DR & SUMVERSIDE LIN ELINSMERE DR & CHIGWIDDEN DR E	9 2:44 p 10 2:47 p 11 2:50 p 12 2:50 p 1 6:39 a 2 6:40 a 3 6:42 a 4 6:43 a 5 6:44 a	White Haven DR & DUASMOOD DR COURTRY KNOLL DR & GLENVIEW CT BEDLEY WAY & Abby CR 16950 Abby CR 49 WMCHESTER DR & BAABURY RD WMCHESTER DR & DUADALK LN 41418 RAYBURN DR RAYBURN DR & STONE HAVEN RD RAYBURN DR & PARK LN	10 334.p 48521 N KE MLE RO W 11 335.p 28584 VASUOS CT 12 335.p 49699 NAVE M LE RO W 13 336.p 49590 NAVE M LE RO W 14 337.p 48990 NAVE M LE RO W 15 338.p 22155 GARAFIELD RD 16 339.p 22006 GARFIELD RD 17 340.p 45400 DEER RUN 18 340.p 45601 DEER RUN 18 340.p 38
23 RJ 1 2 3 4 5 6 7 8	r. EHSD 2:34 p 2:36 p 2:37 p 2:38 p 2:39 p 2:40 p 2:42 p 2:43 p	SEVEN MILE RO & CORLINA DR 40 FRANKLIN RO & FIRST AVE BRADNER & NORHAM ST BRADNER & STEEPLE VEW ST BRADNER & STEEPLE VEW ST COSIO STEEPLE VEW ST STEEPLE VEW ST & RAVNA UN PORTIS RO & LADYWOOD DR LADYWOOD DR & HOXORY RADGE DR	10 654a 11 655a 12 656a Run. KHSD 1 240p 2 240p 3 243p 4 244p 5 245p 6 246p 7 246p	CLEMENT RO & MEESON ST CLEMENT RO & SUNSET ST CLEMENT RO & FREDERICK ST 05 22230 NAVA MARIA CT White Pines DR & BRAYDON CT White Pines DR & BRAYDON CT White Pines DR & FOOLOGOR DR BERTRAM DR & White Pines DR VOLET LN & BERTRAM DR OUNSARTON DR & BERTRAM DR FULLER DR & IRVINE DR	Run OHSO 1 233 p 2 233 p 3 235 p 4 235 p 5 237 p 6 238 p 7 240 p 8 243 p 9 244 p 10 246 p 11 248 p	26 BECK RD & MAPLEBROOK 47690 PIAS CREEK CT BECK RD & CURTS BLUE HERON DPIE & BLUE HERON DRIS LUAREL SPRINGS CT & WOODGURY CT 18579 FOX HOLLOW CT 18510 BECK 619 FARBROOK FAIRBROOK ST & FIRST ST FAIRBROOK ST & FIRST ST FAIRBROOK ST & MING ST S MAIN ST VIA WEGT CT	6 645a 7 646a 8 647a 9 643a 10 649a 11 651a 12 654a 13 654a Run, WHSD 1 234p 2 326	WHATE HAVEN OR & KNIGHTSFORD RD WEATHERFIELD OR & KNIGHTSFORD RD WEATHERFIELD OR & APPLEDY LN 16615 WHITE HAVEN DR & DUNSMOOD DR WHITE HAVEN DR & DUNSMOOD DR OUNTRY KNOLL OR & GLENVEW CT Abby GR & BOLLEY WAY 16950 Abby CLR 03 SEVEN WILE RD & ST LAWRENCE BLYD	1 7.35 a ABERDEEN DR & SARNA DR 2 7.37 a ABERDEEN DR & SARNA DR 3 7.39 a BERDEIN DR & SHILD CT 3 7.39 a BERDEIN DR & SHILD CT 4 7.41 a 47866 BERDERHAM BLVD & EDDERHAM CT 5 7.42 a 22539 XENSINGTON 6 7.43 a NINE MILE RD W & KENSINGTON 7 7.44 a 47506 NINE MULE 8 7.45 a 48245 N NE MILE 9 7.45 a 48245 N NE MILE RD W 10 7.45 a 4821 N/NE MILE RD W 11 7.47 a 2258 VASHLOS CT
1 2 3 4	2 47 p 2 49 p 6 36 a 6 38 a 6 39 a 6 40 a	RAYBURN DR & SURAYDALE LN SUTTERS UN & PORTS RO OLD BEDFORD RO & COTSWOLD CT BANBURY CT & BANBURY RD 40 FRANDLIN RD & FIRST AVE BRADNER & MORHAW ST BRADNER & STEEPLE VIEW ST BRADNER & STEEPLE VIEW ST ANDRER & STEEPLE VIEW ST ANDRER & STEEPLE VIEW ST	8 248 p 9 249 p 10 249 p 11 251 p 12 252 p Run, KHSP 1 634 a 2 635 a 3 636 a	POLLER DR & IRVINE DR PVINE DR & IRVINE DR IRVINE DR & MOORGATE ST MOORGATE ST & HAVERGALE ST MOORGATE ST & HAVERGALE ST XINE MILE RD W & AMBERLUND CT OS White Pries DR & BRAYDON CT White Pries DR & FOXMOOR DR BERTRAM DR & What Pries DR	11 248 p 12 248 p 13 249 p 14 250 p 15 251 p Run, OHSP 5 640 a 2 641 a 3 641 a 4 642 a	MAUR ST W & WEST ST WEST ST & DUALAP W RANDOUPH ST & WEST ST RANDOUPH ST & LINDEN ST 615 RANDOUPH ST 26 615 RANDOUPH ST RANDOUPH ST & LINDEN ST RANDOUPH ST & LINDEN ST RANDOUPH ST & WEST ST WEST ST & DUALAP W		13651 SHELDON RD 13585 SHELDON RD CYPRESS PORT DR & COG HILL RD PINE VALLEY DR & AOG HILL RD CYPRESS PORT DR & AUGUSTA CT 15077 Jupder Hits DR 44665 SROADNOOR 44665 SROADNOOR 44665 SROADNOOR 15850 NORTHYILLE RD 15850 NORTHYILLE RD 15850 RORTHYILLE RD 15850 RORTHYILLE RD	12 7 48 a 45689 NINE MILE PD W 13 7 48 a 45905 NINE MILE PD W 14 7 49 a 45905 NINE MILE PD W 14 7 49 a 45905 NINE MILE PD W 15 7 50 a 2150 GARFIELD R0 16 7.51 a 22000 GARFIELD R0 17 7.52 a 49490 DEER RUN 18 7.53 a 49601 DEER RUN 18 7.53 a 49601 DEER RUN 18 7.53 a 49601 DEER RUN 19 06 1 320 p 11 320 p 0ALEVEW & WORCESTER DR
5 6 7 8 9 10 11 12 Run 1	FHSD 2 38 p	42536 STEEPLE VIEW ST STEEPLE VIEW ST & RAVINA UN PORTIS RD & LADYWOOD DR LADYWOOD DR & HICKORY RIDGE DR RAYBURN DR & SUINAYDALE UN SUITTERS UN & PORTIS RD OLD BEDRORD RD & COTSMOLD CT BANSURY CT & BANSURY RD 14 SCENIC HARBOUR DR & CRYSTAL LAVE DR	4 637a 5 638a 6 638a 7 640a 8 641a 9 642a 10 643a 11 644a Run LHSD	YOLET UK & BERTRAM DR DURGARTON DR & BERTRAM DR RULLER DR & BRWNE DR FULLER DR & IRVNE DR RWYNE DR & MOORGATE ST MOORGATE ST & HAVERGALE ST 22320 ANNA WARIA CT 29	5 643a 6 644z 7 645a 8 647a 9 651a 10 655z 11 657a 12 658a 13 659a 14 700a	MAIN ST W & WEST ST FARBROOK ST & WING ST S FARBROOK ST & SEVEN MILE RD SOS FARBROOK ST BECK RD & MARLEBROOK 47690 PWK CREEK CT BECK RD & OURTIS LAUREL SPRIMS CT & WOODBURY CT 18659 FOX HOLLOW CT 1859 FOX HOLLOW CT	13 2 59 p Run WHSP 1 6 29 a 2 6 37 a 3 6 39 a 4 6 39 a 5 6 42 a 6 6 45 a 7 6 46 a	H NES DA & RESERVOR 43550 DI & MILE RD 03 SEVEN MALE RD & SLLBWARKE BLVD NINES DA & RESERVOR 15850 NORTHAILLE RD 15894 NORTHAILE RD 43550 SOI MILE RD CYPRESS PORTI DA & COG HILL RD PINE VALLEY DA & COG HILL RD	2 321 p 21 NO DALEVIEW 3 322 p GAUMAY DR & MORFOLK CT 4 323 p GAUMAY DR & DARTMOOR DR 5 324 p YORK MILLS CIR & DARTMOOR DR 6 326 p YORK MILLS CIR & DARTMOOR DR 6 326 p YORK MILLS CIR & DARTMOOR DR 7 327 p STRATFORD LIN & DUNYABECK CT 8 328 p YORK MILLS CIR & BARCLY OR 9 329 p FLORENCE DR & BARCLY OR 9 329 p FLORENCE OR & RAVELLO CT 10 330 p BELLAGIO DR & FLORENCE DR 11 331 p BELLAGIO OR & CAPRI CT
2 3 4 5 6 7 8 9 10 11	239 p 240 p 241 p 242 p 243 p 244 p 245 p 245 p 253 p 254 p 254 p	SCENC HARBOUR DR & LEHIGH LN REPEUNG UN & SCENIC HARBOUR DR 19545 SCENIC HARBOUR DR SCENIC HARBOUR DR & GRANTE CT 20116 RIFPLING UN 41991 SCENIC UN NORWOOD CT & SCENIC LN SHELDON RD & THORNAPPLE LN SHELDON RD & CHERRY RIDGE 18101 SHELDON RD	1 236 p 2 237 p 3 237 p 4 243 p 5 244 p 6 245 p 7 246 p 8 247 p 9 249 p 10 255 p 11 259 p	HORTON AVE & BASELINE NOM ST & BASELINE S16 ROUGE ST SILVER SPRING DR & LAVE SUCCESS OR SILVER SPRING DR & LAVE SUCCESS OR SILVER SPRING DR & DARTHOULTH PL SILVER SPRING DR & DARTHOUTH PL SWAN LAVE DR & SILVER SPRING DR 18791 RAVSBROOK DR YERVES AVE & JOHNSON AVE 18496 JAMESTOWN CIR	15 704a 16 705a Run RHSD 1 238 p 2 239 p 3 240 p 4 240 p 5 241 p 6 242 p 7 243 p	BLUE HERON DR S & BLUE HERON DR E 17873 BECK RD 43 47950 NINE MALE RD W 48320 NINE MALE RD W 48321 NINE MALE RD W 48533 NINE MALE RD W 48543 NINE MALE RD W 22840 VASILOS CT 28475 VASILOS CT 48905 NINE MALE	9 643 a 10 653 a 11 655 a Run XXSD 1 234 p 2 235 p 3 235 p 4 236 p 5 237 p	CYPRESS POINT OR & AUGUSTA CT 1607 Jupiter Hills DR 45329 Presidence CR 44665 BROADWOOR 45 47305 SEVEN MILE RD 47041 SEVEN MILE RD 47041 SEVEN MILE RD 47045 SEVEN MILE RD 4527 SEVEN MILE RD & OAK LEAF LN 4527 SEVEN MILE RD	Run. BHLP 06 1 7.42.a 47530 BELLAGIO DR 2 7.43.a R.ORENCE DR & RAVELLO CT 3 7.44.a BELLAGIO DR & CAPRICE DR 4 7.44.a BELLAGIO DR & CAPRICT 5 7.46.a STRATFORD LN & CAPRICT 6 7.47.a YORK MULS CIR & BARCLAY DR 7 7.49.a YORK MILLS CIR & BARCLAY DR 7 7.49.a YORK MILLS CIR & DARTMOOR DR 8 7.50.a GALWAY DR & DARTMOOR DR 9 7.51.a GALWAY DR & MORFOLK CT 10 7.52.a 21700 DALEYNEW
Run 1 2 3 4 5	6421 6421 6431 6431 6441 6451	14 NORWOOD CT & SCENIC LN 41991 SCENIC LN 20116 RIPPLING LN PIPPLING LN & SCENIC HARBOUR DR 19545 SCENIC HARBOUR DR	Run LHSP 1 635a 2 636a 3 636a	SILVER SPRING OR & LAKE SUCCESS DR	4 244 p 9 245 p 10 246 p 11 246 p 12 247 p 13 248 p 14 250 p	43280 NUME NATE RD W 22125 GARFELD RD 22000 GARFELD RD 21800 GARFELD RD 49490 DEER RUN 49601 DEER RUN 49601 DEER RUN 49650 NYNE MILE	6 238p 7 240p 8 241p 9 242p 10 244p 11 246p	SEVEN MILE RD & VALENCIA ST Spring dr & Orchard dr Orchard dr & Thayer Blyd Eaton dr & Thayer Blyd	10 7.524 21700 DALEVIEW 11 7.53 a DALEVIEW & WORCESTER DR Run. CHELD 04 1 3.19 p MINE MILE RD W & MAYO DR 2 3.21 p 4.3643 NINE MILE RD W 3 3.22 p 22323 CHELSEA UN 4 3.24 p MYSTIC BLVD & MYSTIC FOREST

ł

14A NORTHVILLE RECORD-Thursday, August 28, 2008

•

1

| 14A NORT
 | HVILLE RECORD-Thursday, August 28
 | , 2008
 | |
 |
 | |
 | | |

--
--
--|---
--
--|--

--|---|--|
| 6 3:27 p
7 3:28 p
8 3:31 p
 | WAANSBORDUCH UN & MYSTIC FOREST
23296 Mystic Forest
43601 Cottisford St
 | Run: UHRLD
1 310 p
2 314 p
 | 23
41318 RAYBURN DR
17212 YICTOR DR | 11 3.39 p
Run, GMMP
1 7.34 a
 | 47753 SEVEN MALE RD
09
10735 SCX MALE RD
 | 16 744a
Run: VMMAD
1 3.19p | 16020 CRYSTAL DOWNS E
49
CRYSTAL DOWNS E & TOURNAMENT DR
 | MORAINE E
Runc BBMO
1 1201 p | ELEMENTARY
18
BLOOMCREST & CLEMENT RD |
| 9 3.33 p
10 3:34 p
11 3.35 p
 | COTTISFORD CT & COTTISFORD ST
44114 WYNGATE DR
44244 CHEDWORTH DR
 | 3 327 p
Rat: UHILP
1 722 a
 | 10359 SOX MILE RD
23
10359 SOX MILE RD | 2 7384
3 7401
4 7408
5 7418
 | 19238 MAYBURY LN
493711 SEVEN MELE RD
49675 SEVEN MILE RD
49575 SEVEN MILE RD
 | 2 320 p
3 321 p
4 322 p
5 325 p | PINEHURST OR & TOURNAMENT OR
46478 PINEHURST CIR
PINEHURST CIR & TOURNAMENT OR
BEDK RD & CURTIS
 | 2 1202 p
3 1203 p
4 1205 p | 19740 CLEMENT
NEESON ST & CLEMENT RD
19060 DAK LEAF |
| 12 3:40 p
Run: CHRLP
1 7:36 1
 | 43495 veru CT
04
Mayo DR & Nive Mile RD W
 | 2 7371
3 7401
 | 41318 RAYBURN DR
17212 VICTOR DR | 6 7421
7 7441
8 7451
 | STONEWATER BLVD & SEVEN MILE RD
18806 OVERLOOK TR
47873 SEVEN MILE RD
 | 6 327 p
7 328 p
8 329 p | 18347 WOODBURY CT
18489 FOX HOLLOW CT
BLUE HERON & BLUE HERON DR E
 | 5 12:06 p
6 12:07 p
7 12:08 p
8 12:12 p | 18894 VALENCIA
18830 VALENCIA
PICKFORD CT & PICKFORD ST
18100 STONEBROOK |
| 2 7.38 a
3 7.39 a
4 7.41 a
 | 43643 NINE MILE RO W
22323 CHELSEA LN
MYSTIC BLVD & MYSTIC FOREST
 | Run. XX+11LD
1 325p
2 326p
 | 45
Crestbrook dr & Briar Rigge LN
Crestbrook dr & Hidden Pte dr | 9 7461
10 7461
11 7471
 | 47775 SEVEN MILE RO
47753 SEVEN MILE RO
18810 BECK RO
 | 9 3.31 p
10 3.32 p
11 334 p | 17875 BECK RO
47690 PINE CREEK CT
47687 ARBOR TR
 | 9 1212p
10 1215p
11 1220p | 17837 STONEBROOK
17410 ROLLING WDS
20229 BECK |
| 5 742a
6 744a
7 745a
 | CASTLEWOOD & BEANINGTON DR
WUNNSBORDUCK LN & MYSTIC FOREST
23298 MYSTIC FOREST
 | 3 327 p
4 329 p
5 330 p
 | TAMARACK TR & STARLITE RUN
HEARTSIDE WAY & N STAR WAY
CRESTBROOK DR & N STAR WAY | Run. HMMMD
1 319p
 | 46
Aspen Ridge RD & Birchwood Dr
Stonebrook Dr & Stonebrook Ct
 | 12 335p
13 336p
14 337p
15 338p | Sherwood un & Oxford Ct
16397 Sherwood un
16593 Sherwood un
Sherwood un & Forest Ct
 | Run: BMOR
1 3.58 p | 06
17295 Stonebrook or |
| 8 748a
9 750a
10 751a
 | 43601 COTTISFORD ST
COTTISFORD CT & COTTISFORD ST
44114 WYNGATE DR
12105 MID CT
 | 6 331p
7 331p
8 333p
9 334p
 | CRESTBROOK DR & TETON RUGE DR
HEATHER ROGE DR & BAYBERRY WAY
ROSE TER & BAYBERRY WAY
HEATHER RUGE DR & ROSE TER | 2 321p
3 322p
4 323p
5 324p
 | 17672 STONEBROOK DR
CRANBROOK DR & STONEBROOK DR
17295 STONEBROOK DR
 | 16 339p
17 341p
18 342p | FOREST DR & HORSESHOE DR
16957 LOCHMOOR CIR E
LYONHURST CIR & LOCHMOOR CIR E
 | 2 3.59 p
3 400 p
4 401 p | 17892 STONEBROOK CT
17672 STONEBROOK DR
CRANBROOK DR & RUSTIC HILL DR |
| 11 754a
Run. 1H14LD
I 320 p
 | 43495 vero CT
33
Greenridge dr & Woodgend Dr
 | 10 335p
 | HEATHER RIDGE DR & BAYBERRY WAY | 6 326p
7 326p
8 327p
 | HILLTOP YIEW DR & RED OAK OR
HILLTOP YIEW DR & DEER PATH DR
HILLTOP YIEW DR & AUSTIC HILL DR
 | Run, VMMMP
1 7.26 a | 49
CRYSTAL DOWNS E & TOURNAMENT DR
 | 5 402 p
6 403 p
7 404 p
8 404 p | 17566 HILLTOP VIEW DR
17589 ROLLING WOS CIR
17490 ROLLING WOS CIR
FOX TRAIL EN & ROLLING WOS CIR |
| 2 323p
3 324p
4 326p
 | MAYBURY PARK OR & Equestran
RICHMOND & MAYBURY PARK DR
20115 WESTVIEW DR
 | 1 7.32 a
2 7.33 a
3 7.34 a
 | CRESTBROOK DR & BRIAR RIDGE LN
CRESTBROOK DR & HIDDEN PTE DR
TAMARAOK TR & STARLITE RUN | 9 325p
10 328p
11 329p
 | 17613 ROLLING WOS C/R
17545 ROLLING WOS C/R
ROLLING WOS C/R & FOX TRAIL LN
 | 2 727 a
3 728 a
4 729 a | PINEHURST DR & TOURNAMENT DR
46478 PINEHURST CIR
PINEHURST CIR & TOURNAMENT DR
 | 9 405 p
10 406 p
11 407 p | 17337 ROLLING WDS CR
17410 ROLLING WDS CR
17510 DEER PATH DR |
| 5 333p
6 334p
7 335p
 | 49770 SEVEN MILE RD
SEVEN MILE RD & MAYBURY LN
YVA PLAZZA & SEVEN MILE RD
 | 4 736a
5 737a
6 738a
 | HEARTSIDE WAY & N STAR WAY
CRESTBROOK OR & N STAR WAY
CRESTBROOK OR & TETON RIGGE DR | 12 331p
Run1M1M2
1 741a
 | AED GAK OR & TALL PINES CT
46
RED GAK OR & TALL PINES CT
 | 5 7.33 a
5 7.34 a
7 7.35 a
8 7.37 a | BECK RD & CURTIS
18489 FOX HOLLOW CT
18347 WOODBURY CT
BLUE HERON & BLUE HERON OR E
 | 12 408 p
13 409 p
14 409 p | HELTOP VIEW DR & DEER PATH DR
46575 RED OAK DR
46908 RED OAK DR |
| 8 336p
9 340p
Run IHXP
 | 50991 SEVEN MILE RD
9620 CHU83 RD
33
 | 7 7.38 a
8 740 a
9 741 a
10 742 a
 | HEATHER ROOGE DR & BAYBERRY WAY
ROSE TER & BAYBERRY WAY
HEATHER RIDGE DR & ROSE TER
HEATHER RIDGE DR & BAYBERRY WAY | 2 7421
3 7431
4 7443
 | RED OAK OR & HULLTOP VIEW DR
HULLTOP VIEW DR & DEER PATH DR
17510 DEER PATH DR
 | 9 7.38 a
10 7.39 a
11 7.40 a | BLUE HERON DR E & BLUE HERON DR S
17875 BECK RD
 | 15 410p
16 413p
17 414p
18 415p | RED DAK DR & TALL PINES CT
18206 WOODBURY CT
18425 FDX HOLLOW CT
18810 BECX RD |
| Run HHXP
1 7,25 a
2 7,25 a
3 7,25 a
 | 49770 SEVEN MILE RD
SEVEN MILE RD & MAYBURY LN
YA PIAZZA & SEVEN MILE RD
 | Run: ZHPLD
1 3.14 p
 | 12
17892 STONEBROOK CT | 5 7442
6 7451
7 7461
 | ROLLING WOS CIR & FOX TRAIL LN
17545 ROLLING WOS CIR
17613 ROLLING WOS CIR
 | 12 741 a
13 743 a
14 744 a | 47687 ARBOR TR
SHERWOOD LN & OXFORD CT
16593 SHERWOOD LN
 | Run: BMOR
1 821a | 06
17892 STONEBROOK CT |
| 4 727a
5 731a
6 737a
 | 50991 SEVEN M/LE RD
9620 CHUBB RD
20115 WESTVNEW DR
 | 2 3.15p
3 3.17p
4 3.18p
 | RUSTIC HILL DR & CRAVBROOK DR
17589 ROLLING WDS CIR
ROLLING WDS CIR & DEER PATH DR | 8 747a
9 748a
10 749a
 | HILLTOP VIEW DR & RUSTIC HILL DR
CRANBROOK DR & STOMEBROOK DR
17572 STOMEBROOK DR
 | 15 744 a
16 746 a
17 748 a
18 749 a | 16397 Sherwood LN
Forest dr & Horseshoe dr
Lyonhurst Cir & Lochmoor Cir E
16357 Lochmoor Cir E
 | 2 8221
3 8231
4 8241 | 17711 STONEBROOK DR
CRAMBROOK DR & RUSTIC HILL DR
17566 HILLTOP VIEW DR |
| 7 7402
8 7412
9 7442
 | RICHMOND & MAYBURY PARK DR
MAYBURY PARK DR & Equestrian
WOODBEND DR & GREENRIDGE DR
 | 5 3.18p
6 320p
7 323p
8 324p
 | 17781 ROLLING WOS C.R
TALL PUNES CT & RED OAX DR
18443 FOX HOLLOW
18273 WOODBURY | 11 750a
12 751a
13 754a
 | 18000 STDAEBROOK CT
17295 STONEBROOK DR
ASPEN RIDGE RD & BIRCHWOOD DR
 | Run: WMM20
1 323 p | 03
18585 SHELDON RD
 | 5 8254
6 825a
7 826a | 17589 ROLLING WOS CIR
17490 Rolling WOS Cir
Fox Trail un & Rolling WOS Cir
Rolling WOS Cir & Deer Fath Dr |
| Run. JHALD
1 3:30 p
2 3 31 p
 | 44
47305 SEVEN MILE RD
47041 SEVEN MILE RD
 | Run, 2H#LP
1 732 a
 | 12
18443 FOX HOLLOW | Run. LMMD
1 319p
2 323p
 | 29
Yerkes ave & Beal
18715 Kansbrook dr
 | 2 330 p
3 331 p
4 331 p | SHELDON RO & THORNAPPL'E LN
CHERRY RUDGE & SHELDON RO
18101 SHELDON RD
 | 8 827 a
9 8:27 a
10 8:28 a
11 8:29 a | 17337 ROLLING WOS CH & DEER FACH DR
17337 ROLLING WOS CIR
17410 ROLLING WOS CIR
HILLTOP VIEW DR & DEER PATH DR |
| 3 3:31 p
4 3:33 p
5 3:35 p
 | SEVEN MILE RD & Beta Vista CT
SEVEN MILE RD & OAK LEAF LN
607 FAIRBROOK ST
 | 2 7.33 a
3 7.35 a
4 7.37 a
 | 18273 WOODBURY
TALL PINES CT & RED OAK DR
17781 ROLLING WOS CIR | 3 323 p
4 326 p
5 328 p
 | 18675 UNISBROOK DR
Silver Spring or & Swan Lake Dr
Silver Spring dr & Crystal Lake Dr
 | 5 3.33 p
6 3.34 p
7 3.36 p | orchard Ridge RD & White Pine Cir E
orchard Ridge RD & White Pine Cir E
oak Hill DR & White Pine Cir W
 | 12 830a
13 831a
14 832a | 45575 RED DAX DR
46908 RED DAX DR
RED DAX DR & TALL PINES CT |
| 6 3:37 p
7 3:38 p
8 3:40 p
 | Orchard dr & scott st
45882 seven Mile RD
46860 seven Mile RD
 | 5 7.37 a
6 7.38 a
7 740 a
 | Rolling WDS Cir & Deer Path or
17549 Rolling WDS Cir
Rustic Holling & Cransrook or | 6 328p
7 329p
8 330p
 | SILVER SPRING DR & NORTHVALLE PL DR
SILVER SPRING DR & CRYSTAL LAKE DR
SILVER SPRING DR & LAKE SUCCESS DR
 | 8 3.37 p
9 3.38 p
10 3.39 p
11 3.43 p | 44498 white pine Cir W
White pine Cir W & Larchwood Dr
Larchwood Dr & White pine Cir E
Sox Mile RD & Larchavan Way
 | 15 835a
16 836a
17 837a | 18208 WOODBURY CT
18425 FOX HOLLOW CT
18810 BECK RD |
| 9 3.41 p
10 3:43 p
11 3:43 p
12 3:44 p
 | AUTUMN RIDGE DR & SEVEN M LE RO
47122 Main St W
Main St W & Westfrill St
Main St W & Westfrill St
 | 8 741a
MFANS I
 | 17892 STONEBROOK CT | 9 3.31p
Run: LM/MP
1 746a
 | Silver Spring dr & Scenic Ln
29
Silver Spring dr & Scenic Ln
 | Run, WMOMP
1 747a | 03
18585 SHELDON RD
 | Run: FFMOR
1 11.59 a
2 12.08 p | 44
18336 BAYBERRY
17151 HILLTOP VIEW |
| 12 344 p
13 346 p
14 346 p
15 3.47 p
 | MAIN ST W & WOODHILL RD
CLEMENT RD & NORTON CT
CLEMENT RD & NEESON ST
CLEMENT RD & SANSET ST
 | Run: B1MM
1 305 p
 | 48
WithDward LAKE & FREESTONE DR | 2 747a
3 748a
4 749a
 | Stiver Spring DR & Lake Success DR
Silver Spring DR & SS School OR
Silver Spring DR & Northville PL DR
 | 2 7482
3 7491
4 7501 | Sheldon rð & Thornapple la
Cherry Ridge & Sheldon rð
18101 Sheldon rð
 | 2 1208 p
3 12.09 p
4 12.12 p
5 12.16 p | 17490 ROLLING WDS
17930 STONEBROOK
18355 EDENDERRY |
| 16 348 p
17 350 p
18 351 p
 | CLEMENT RD & FREDERICK ST
18893 VALENCIA ST
46274 PICKFORD ST
 | 2 306 p
3 307 p
4 308 p
 | JOENSON CREEK DR & BLACK RAVER OR
FREESTONE DR & JOHNSON CREEK DR
FREESTONE DR & Ranbow LN N | 5 750 a
6 751 a
7 754 a
 | SILVER SPRING DR & DARTMOUTH PL
SILVER SPRING DR & SWAN LAKE DR
18715 IMNSSROOK DR
 | 5 750a
6 751a
7 752a | WHITE PLAE CIR E & WHITE PLAE CT
ORCHARD ROCE RD & WHITE PLAE CIR E
OAK HILL DR & WHITE PLAE CIR W
 | 6 1223 p
7 1227 p
8 1231 p | 21127 ROSEWOOD
49730 EIGHT MILE W
48035 RAVELLO C7 |
| 19 3.52 p
20 3.53 p
21 3:55 p
 | 18301 PINEBROOK ST
18133 Shetley Pond CT
SHUDBROOK & PINEBROOK ST
 | 5 3 #3 p
6 3 !5 p
7 3 16 p
 | LIVINGSTON DR & ALGONOU'N DR
PARKSIDE DR & BOULDER DR
PARKSIDE DR & HAWTHORNE CT | 8 7:54 a
9 8:00 a
Run, 1414/1/20
 | 18675 WASSAQOK OR
YERGES AVE & BEAL
18
 | 8 754a
9 755a
10 756a
11 757a | 44498 white pine Cir W
White pine Cir W & Larchwood Dr
Larchwood Dr & White pine Cir E
Orchard Ridge RD & White pine Cir E
 | Run MORC
1 805 a | 28
44070 DEEP HOLLOW CIR |
| 22 3.56 p
23 3.58 p
24 3.59 p
 | 18350 Edenderry Dr
1838 Laraugh dr
Laraugh dr & Fermanagh Rd
 | 8 317 p
Run: B*1/3/
1 7.36 z
 | Parkside da & Boulder da
48
Johnson Creek da & Wicker Creel da | 1 316p
2 317p
3 318p
 | A3560 SCX MILE RD
DEEP HOLLOW CIR & WILLOW RIDGE DA
WILLOW RIDGE DA & DEEP HOLLOW CIR
 | 12 810 a
Run: YMMD | SDX MiLE RD & Landhaven WAY
 | 2 809a
3 811a
4 814a
5 819a | 17130 STONEBROOK OR
18043 STONEBROOK DR
44524 WHITE PINE CIR E
920 SCOTT ST |
| Run: JHILP
1 7,30 a
2 7,30 a
 | 44
47305 SEVEN WILE RD
47041 SEVEN WILE RD
 | 2 7.38 a
3 7.38 a
4 7.39 a
 | FREESTONE DR & Randow UN N
FREESTONE DR & JOHNSON CREEK DR
JOHNSON CREEK DR & BLACK RIVER DR | 4 3.19 p
5 3.20 p
6 3.23 p
 | 17729 WILDFLOWER DR
17989 WILDFLOWER DR
WHEATON DR & HIGHLAND LN
 | 1 324 p
2 325 p
3 326 p | LIVINGSTON DR & COURVILLE DR
LIVINGSTON DR & ROSEWOOD CT
LIVINGSTON DR & WARWICK CT
 | 6 8:30 z
7 8:32 z
8 8:34 z | 22226 HILLSIDE DR
49805 NINE MILE RD W
22825 VASILJOS CT |
| 3 7.311
4 7.321
5 7.341
 | SEVEN MULE RD & Bena Vista CT
SEVEN MULE RD & OAK LEAF LN
18893 VALENCIA ST
 | 5 741a
6 742a
7 745a
 | FREESTONE DR & YELLOWSTONE DR
WINDward LAKE & FREESTONE DR
LIVINGSTON DR & ALGONOLIN DR | 7 324p
8 325p
9 327p
 | Highland UN & Brooklane Blyd
Brooklane Blyd & Wabeek Un
Wabeek Un & Brooklane Blyd
 | 4 327 p
5 328 p
6 329 p
7 331 p | Glenmoor dr & Llyingston dr
Glenmoor dr & Courville dr
Carriage way & Algonou'in dr
16701 Carriage way
 | 9 8.37 a
Run: MORCA | 22160 BARCLAY DR
13 |
| 6 7:35 a
7 7:36 a
8 7:37 a
 | 46274 PICKFORD ST
18301 PINEBROOK ST
18133 Shelley Pond CT
 | 8 747a
9 748a
 | PARKSIDE DR & BOULDER DR
PARKSIDE DR & HAWTHORNE CT
39 | 10 3.27 p
11 3.30 p
12 3.31 p
13 3.32 p
 | Highland LN & Brooklane Blyd
Piwe Valley dr & Cog Hill RD-
Cypress Point dr & Cog Hill RD
16003 Judie: Hils Dr
 | 8 ~3.33 p
9 3.34 p
10 3.35 p | CARRIAGE WAY ROUNDABOU & S GLACTER
SAUberry WAY & S GLACTER
MUDerry WAY & VENICE CT
 | 1 7.52 a
2 7.56 a
3 7.58 a | 16040 HOMESTEAD CIR
15871 WANCHESTER DR
41741 RAYBURN DR |
| 9 7,39a
10 7,40a
11 7,4,
12 7,43a
 | SHADBROOK & PINEBROOK ST
18355 EDENDERRY DR
18368 LARAUGH DR
LARAUGH DR & FERMANAGH RD
 | Run, DMMO
1 321p
2 322p
3 324p
 | J9
Gr:Swold St & Lake Shore LN
20634 Northville PL DR
42847 Northville PL DR | 14 3.33 p
15 3.34 p
16 3.37 p
 | CYPRESS POINT DR & AUGUSTA CT
44114 CYPRESS POINT DR
BROADMOOR N & BROADMOOR CIR S
 | 11 3.36 p
12 3.37 p
13 3.38 p | MUDerry WAY & MUDerry CT
MUDerry WAY & RIDGEWOOD CT
49753 PARKSIDE DR
 | 4 804a
5 809a
6 820a
7 824a | 18240 CASCADE DR
18777 INNSBROOK DR
44091 GALWAY DR
23396 WINNSBOROUGH LN |
| 13 745 a
14 746 a
15 747 a
 | 607 FAIRBROOK ST
ORCHARD DR & SCOTT ST
45882 SEVEN MILE RD
 | 4 325 p
5 327 p
6 328 p
 | EIGHT MILE W & NORTHVILLE PL DR
41849 EIGHT MILE W
FALLBROOK CT & WOODCREEK BLVD | 17 3.38 p
18 3.40 p
 | BROADMOOR BLVD & BROADMOOR CIR S
43523 Prestwick CIR
 | Run: YMXVP
1 7,31 a | 02
LIVINGSTON DR & COURVILLE DR
 | Runc MORCA | 13
23395 WWWSBOROUGH LN |
| 16 7.50 a
17 7.50 a
18 7.52 a
 | 45860 SEVEN MILE RD
SEVEN MILE RD & AUTUMN RIDGE DR
41122 MADN ST W
 | 7 329p
8 330p
9 332p
 | WOODCREEK BLVD & WOODRIDGE CT
WINTERGREEN CIR & EIGHT MILE W
EIGHT MILE W & SPRING LN | Run: MMMMP
1 715a
2 716a
3 717a
 | 18
17989 Wildelower Dr
17729 Wildelower Dr
Willow Ridge Dr & Deep Hollow Cir
 | 2 7.32 a
3 7.33 a
4 7.34 a
5 7.35 a | Livingston dr & Rosewood Ct
Livingston dr & Warwick Ct
Glenmoor dr & Livingston dr
Glenmoor dr & Courville dr
 | 2 409 p
3 417 p
4 425 p | 44091 GALWAY DR
18777 INNSBROOK DR
18240 CASCADE DR |
| 19 753 1
20 754 1
21 755 1
22 756 1
 | MAIN ST W & WESTHILL ST
MAIN ST W & WOODHILL RD
CLEMENT RD & NORTON CT
CLEMENT RD & NEESON ST
 | 10 3:35 p
11 3:36 p
12 3:37 p
13 3:38 p
 | Danielle DR & Cambridge CT
39729 Golfyiew DR
Windridge DR & Windsome DR
Windridge DR & Foxway CT | 4 718a
5 719a
6 720a
 | DEEP HOLLOW CIR & WILLOW RIDGE DR
HOGHLAND LIX & BROOKLANE BLYD
BROOKLANE BLYD & WABEEK LN
 | 6 7.361
7 7.391
8 7.401 | CARRIAGE WAY & ALGONOURI DR
16701 CARRIAGE WAY
CARRIAGE WAY ROUNDABOU & S GLACIER
 | 5 4.31 p
6 4.32 p
7 4.38 p | 15871 WINCHESTER DR
41741 Rayburn Dr
16040 Homestead Cir |
| 23 7.57 a
 | CLEMENT RO & SUNSET ST
CLEMENT RO & FREDERICK ST
 | 14 3.39 p
15 3 40 p
 | SEVEN MALE RD & WINDRIDGE DR
SEVEN MILE RD & MEADOWBROOK RD | 7 722 a
8 723 a
 | WABEEK LN & BROOKLANE BLVD
HIGHLAND LN & BROOKLANE BLVD
 | 9 741a
10 742a | MURDERTY WAY & S GLACIER
MEJIDERTY WAY & VENICE CT
 | Run: MORC | 28
22180 BARCLAY DR |
| 24 7.58 a
 | CEMENT ND & PREDERICK ST
 | 16 3420
 | MEADOWSROOK RD & HARBERT CT | 9 7241
 | WHEATON DR & HIGHLAND LN
 | 11 743 a | MURDERTY WAY & MURDERTY CT
 | 1 3.56 p
2 3.59 p | 22825 VASUOS CT |
| 24 7.58 a
Run: K0+t1LD
1 3.20 p
2 3.22 p
 | 05
White Pines DR & BRAYDON CT
White Pines DR & BRAYDON CT
 | 16 342 p
17 344 p
18 345 p
19 346 p
 | MEADOWBROOK RD & HARBERT CT
Seven Mile RD & Plerson DR
Stomeleigh St & Smock
Oppollo St & FRY RD | 10 7264
11 7274
12 7284
 | 16111 PINE VALLEY DR
CYPRESS POINT DR & COG HILL RD
CYPRESS POINT DR & Jupter Hills DR
 | 11 743a
12 744a
13 745a |
 | | |
| Run, KAtt,D
1 3,20 p
2 3,22 p
3 3,22 p
4 3,25 p
5 3,27 p
 | CS
White Pines DR & BRAYDON CT
White Pines DR & BERTRAM DR
VOLET, DK & BERTRAM DR
DEVRON CP & FULLER DR
TRYINE DR & VIOLET LN
 | 16 342 p
17 344 p
18 345 p
19 346 p
20 347 p
21 348 p
22 349 p
 | MEADOWSROOK RD & HARBERT CT
SEVEN MALE RD & REPSON OR
STOKELEGY ST & SNOCK
OPPOLLO ST & FRY RD
OPPOLLO ST & FRY RD
OPPOLLO ST & MAXOFEL ST
19476 MAXWELL ST
STOKELEGY ST & MARLYN ST | 10 7.26a
11 7.27a
12 7.28a
13 7.28a
14 7.30a
15 7.30a
 | 16111 PINE VALLEY DR
CYPRESS POINT DR & COG HILL RD
CYPRESS POINT DR & Jupter Hills DR
16047 Jupter Hills DR
CYPRESS POINT DR & JUGUSTA CT
44114 CYPRESS POINT DR
 | 12 744 a
13 745 a | MURDenry WAY & MURDenry CT
MURDenry WAY & RIDGEWOOD CT
 | 2 359 p
3 401 p
4 403 p
5 414 p
6 422 p
7 424 p
8 426 p | 22825 VASILIOS CT
49805 MINE MILE RD W
22266 HILLSDE CT
920 SOUTT ST
17139 STONEBROOK DR
18043 STONEBROOK DR
44524 WHITE PINE CIR E |
| Run, KHTLD
1 3,20 p
2 322 p
3 322 p
4 3 25 p
5 327 p
6 3 28 p
7 3 30 p
 | 05
White Pines DR & BRAYDON CT
White Pines DR & BERTRAM DR
VICLET, DK & BERTRAM DR
DEVRON CP & FURLER DR
IRVINE DR & VOLET LN
IRVINE DR & MOORGATE ST
22220 ANNA MARIA CT
 | 16 342 p 17 344 p 18 345 p 19 346 p 20 347 p 21 348 p 22 349 p 23 350 p 24 352 p 25 354 p
 | MEADOWSBOOK RD & HARBERT CT
SEVEN MILE RD & PLERSON DR
STOLELEIGH ST & SMOCK
OPPOLLO ST & FAY RD
OPPOLLO ST & MAXYELL ST
19476 MAXWELL ST | 10 726a
11 727a
12 728a
13 728a
14 7.30a
 | 16111 PINE VALLEY DR
CYPRESS POINT DR & COG HILL RD
CYPRESS POINT DR & Jupter Hills DR
16047 Jupter Hills DR
CYPRESS POINT DR & AUGUSTA CT
 | 12 744 a
13 745 a | MURENY WAY & MURENY CT
MURENY WAY & RODEWOOD CT
49753 PARKSIDE DR
 | 2 359 p
3 401 p
4 403 p
5 414 p
6 422 p
7 424 p
8 426 p
9 429 p
Fun. NAMO | 22825 VASILIOS CT
49805 MINE MILE RD W
22266 RULISDE CT
520 SOUTT ST
17138 STONEBROOK DR
160/43 STONEBROOK DR
44524 WHITE PINE CIR E
44070 DEEP HOLLOW CIR
06 |
| Run, KHTLD
1 320 p
2 322 p
3 322 p
4 325 p
5 327 p
6 328 p
 | CS
White Pines DR & BRAYDON CT
White Pines DR & BERTRAM DR
VXQLET, DV & BERTRAM DR
DEVRON CP & FULLER DR
IRVINE DR & WOLET UN
IRVINE DR & MOORGATE ST
 | 16 3 42 p 17 3 44 p 18 3 45 p 19 3 46 p 20 3 47 p 21 3 48 p 23 3 69 p 23 3 50 p 24 3 52 p 25 3 54 p 26 3 55 p Run. DM/VP 1 7 20 a
 | MEADOWSROOK RD & HARBERT CT
SEVEN MALE RD & RERSON OR
STOKELEGY ST & SNOCK
OPPOLLO ST & FRY RD
OPPOLLO ST & FRY RD
OPPOLLO ST & MAXOFEL ST
19476 MAXWELL ST
STOKELEGY ST & MARLYN ST
SEVEN MALE RD & NORTHRIDGE OR
CARDENE WAY & NORTHRIDGE OR
SEVEN MILE RD & NORTHRIDGE OR
SEVEN MILE RD & ORLINA DR
SEVEN MILE RD & CORLINA DR
39
LAKE SHORE LN & GRISWOLD ST | 10 726a 11 727a 12 728a 13 727a 14 730a 15 730a 16 733a 17 734a 18 736a Run, MMMO 1 1 316p 2 317
 | 16111 PARE VALLEY DR
CYTRESS POINT DR & JAPCE HAS DR
16047 JAPITE HAS DR
CYTRESS POINT DR & JAPCE HAS DR
16047 JAPITE HAS DR
CYTRESS POINT DR & AUGUSTA CT
41114 CYTRESS POINT DR
BROADMOOR N & BROADMOOR CIR S
BROADMOOR BLYD & BROADMOOR CIR S
43523 Prestwick CIR
30
DELTA DR & E MORTHYALLE TR
E MORTHYALLE TR & MEADOW TR
 | 12 744 1
13 745 1
AMERMAN
R.n. CAME
1 401 p
2 402 p
3 404 p
4 405 p
5 406 p | MURDENY WAY & MURDENY CT
MURDENY WAY & RIDGEWOOD CT
49753 PARKSIDE DR
I ELEMENTARY
OF
AG43 NINE MILE RD W
NINE MILE RD W & DHELSEA LN
CASTLEWOOD & MYSTIC FOREST
43488 CASTLEWOOD
2172 MYSTIC FOREST
 | 2 359 p
3 401 p
4 403 p
5 414 p
6 422 p
7 424 p
8 426 p
9 429 p
Fun. NAMO | 22825 VASILIOS CT
49805 NINE MILE RD W
22206 HALLSIDE CT
2205 CHILLSIDE CT
2205 CONT ST
17130 STONEBROOK DR
18043 STONEBROOK DR
44524 WHITE PINE CIR E
44070 DEEP HOLLOW CIR |
| Run. KH4LD 1 3.20 p 2 3.22 p 3 3.22 p 4 3.25 p 5 3.27 p 6 3.28 p 7 3.30 p Ran. K-RLP a 1 7.35 a 2 7.36 a 3 7.37 a 4 7.392 S 5 7.41 a 6 7.42 a
 | CS
White Pines DR & BRAYDON CT
White Pines DR & BRAYDON CT
White Pines DR & BERTRAM DR
VOLET, DV & POLLER DR
IRVINE DR & VIOLET LN
IRVINE DR & MOORGATE ST
22200 ANNA MARIA CT
OS
White Pines DR & BRAYDON CT
White Pines DR & MOLET LN
IRVINE DR & MOORGATE ST
 | 16 3 42 p 17 3 44 p 18 3 45 p 19 3 46 p 20 3 47 p 21 3 45 p 23 3 50 p 24 3 50 p 25 3 54 p 26 3 55 p Run. DMVP 1 7 20 a 2 7 21 a 3 7 22 a 4 7 25 a
 | MEADOWSROOK RD & HARBERT CT
SEVEN MALE RD & RERSON OR
STOKELEGY ST & SNOCK
OPPOLLD ST & FRY RD
OPPOLLD ST & FRY RD
OPPOLLD ST & MAXOFEL ST
ISATE MAXWELL ST
STOKELEGY ST & MARLYN ST
SEVEN MALE RD & NORTHRDGE OR
CARDENE WAY & NORTHRDGE OR
CARDENE WAY & NORTHRDGE OR
SEVEN MILE RD & CORLINA DR
SEVEN MILE RD & CORLINA DR
SEVEN MILE RD & CORLINA DR
39
LAKE SHORE LN & GRISWOLD ST
GRISWOLD ST & NORTHVILLE PL DR
EIGHT MILE W & NORTHVILLE PL DR
41849 EIGHT MILE W | 10 726a
11 727a
12 728a
13 728a
14 720a
15 730a
16 733a
17 734a
18 736a
Run, NMWO
1 316p
2 317p
3 318p
4 318p
5 320p
 | 16111 PARE VALLEY DR
CYTRESS POINT DR & LOG HILL RD
CYTRESS POINT DR & Jupter Hils DR
160/2 Jupter Hils DR
CYTRESS POINT DR & JUGUSTA CT
41114 CYTRESS POINT DR
BROADMOOR N & BROADMOOR CR S
BROADMOOR BLYD & BROADMOOR CR S
43523 Prestwick CIR
30
DELTA DR & E NORTHVILLE TR
E NORTHVILLE TR
E NORTHVILLE TR
64070 NORTHVILLE TR
FAIRFIELD CT & COACHWOOD CIR
 | 12 744 a
13 745 a
AMERMAN
R.n. CAME
1 401 p
2 402 p
3 404 p
4 405 p
5 406 p
6 407 p
7 409 p
8 412 p | MURBERY WAY & MURBERY CT
MURBERY WAY & RODEWOOD CT
49753 PARKSIDE DR
I ELEMENTARY
D4
43643 MINE MILE RD W
MINE MILE RD W & DHELSEA LN
CASTLEWOOD & MYSTIC FOREST
43486 CASTLEWOOD
23172 MYSTIC FOREST
23220 MYSTIC FOREST
23220 MYSTIC FOREST
43621 COTTASFORD ST
 | 2 3.59 p
3 401 p
4 403 p
5 414 p
6 422 p
7 424 p
8 426 p
9 429 p
Fun. NAMO
1 1201 p
2 1205 p
3 1207 p
4 1214 p
5 1216 p
6 1217 p
7 1218 p | 22825 VASILIOS CT
49805 KINKE MILE RD W
22266 HULLSOE CT
920 SOUTT ST
17139 STOKEBAOOK DR
44524 WHITE PINE CIR E
44524 WHITE PINE CIR E
44570 DEEP HOLLOW CIR
06
47725 BELLAGIO
20490 WESTVIEW
21081 Equestrum
49969 SEVEN MILE
18837 BAVERRY
18847 HEATHER RIDGE |
| Run. KH-HLD 1 3.20 p 2 3.22 p 3 3.22 p 3 3.22 p 3 3.25 p 5 3.27 p 6 3.28 p 7 3.30 p Run. KHLP 1 7.55 a 2 7.35 a 3 7.37 a 4 7.392 s 5 7.41 a 6 7.42 a 7 7.44 a Run. FHLD
 | CS
White Pines DR & BRAYDON CT
White Pines DR & BRAYDON CT
White Pines DR & BERTRAM DR
VOLETJUK & BERTRAM DR
DEVRON CT & FULLER DR
IRVINE DR & MOLET LN
IRVINE DR & MOLET LN
IRVINE DR & BARTRAM DR
VOLET LN & BERTRAM DR
VOLET LN & BERTRAM DR
DEVRON CT & FULLER DR
IRVINE DR & VOLET LN
IRVINE DR & MOLET LN
 | 16 3 42 p 17 3 44 p 18 3 45 p 19 3 46 p 20 3 47 p 21 3 45 p 23 3 50 p 24 3 52 p 25 3 54 p 26 3 55 p 1 7 20 a 2 7 21 a 3 7 22 a 4 7 25 a 5 7 26 a 6 7 27 a 7 7 28 a
 | MEADOWBROOK RD & HARBERT CT
SEVEN MALE RD & REPSON DR
STOKELEGN ST & SNOCK
OPPOLLO ST & FRY RD
OPPOLLO ST & FRY RD
OPPOLLO ST & MAXOYELL ST
STOKELEIGH ST & MARLYN ST
SEVEN MALE RD & NORTHR-DGE DR
CARDENE WAY & NORTHR-DGE DR
SEVEN MALE RD & NORTHR-DLE DR
SEVEN MALE RD & NORTHR-DLE PL DR
41849 EIGHT MILE W
FALLBROOK CT & WOODOR-DGE CT
WINTERGREEN CR & EIGHT MILE W | 10 726a 11 727a 12 728a 13 728a 14 730a 16 73a 18 736a Run, NMWO 1 316p 2 317p 3 318p 5 320p 6 321p 7 334p
 | 16111 PINE VALLEY DR
CYTRESS POINT DR & LOG HILL RD
CYTRESS POINT DR & Jupter Hils DR
150/7 Jupter Hils DR
CYTRESS POINT DR & JUGUSTA CT
44114 CYTRESS POINT DR
BROADWOOR N & BROADMOOR CR S
BROADWOOR BLYD & BROADMOOR CR S
43523 Prestwick CIR
30
DELTA DR & E NORTHYLLE TR
E MORTHYLLE TR
4070 NORTHYLLE TR
 | 12 744 a
13 745 a
AMERIMAN
R.n. CAME
1 401 p
2 402 p
3 404 p
4 405 p
5 406 p
5 406 p
6 407 p
7 409 p | MURGERY WAY & MURGERY CT
MURGERY WAY & RIDDEWOOD CT
49753 PARKSIDE DR
C. CONCENTRACE LE CONCENT
ELEMENTARY
D4
43643 NINE MILE RD W
NINE MILE RD W
NINE MILE RD W
NINE MILE RD W
NINE MILE RD W
STOC FOREST
43488 CASTLEWOOD
20172 MYSTIC FOREST
2220 MYSTIC FOREST
100515 COREST
100515 COREST
10 | 2 359 p
3 401 p
4 403 p
5 414 p
6 422 p
7 424 p
8 426 p
9 429 p
Fun. NAMO
1 1201 p
2 1206 p
3 1207 p
4 1214 p
5 1216 p
6 1217 p
7 1218 p
8 1219 p
9 1221 p
 | 22825 VASILIOS CT
49805 KINKE MITE RD W
22266 RULISOE CT
S20 SOUTT ST
18043 STOKEBROOK DR
44524 WHITE PINE CIR E
44070 DEEP HOLLOW CIR
06
47725 BELLAGIO
20490 WESTVIEW
21081 Equestion
49969 SEVEN MILE
18837 BAVERRY
18841 HEATHER RIDGE
17919 CRESTBROOK
17477 MYSTIC VALLEY |
| Run. KHLD 1 320 p 2 322 p 3 322 p 4 325 p 5 327 p 6 328 p 7 330 p Ran. KHLP 1 735 a 2 735 a 3 7.37 a 4 7.39 a 5 7.41 a 6 7.42 a 7 7.44 a
 | CS
White Pines DR & BRAYDON CT
White Pines DR & BRAYDON CT
White Pines DR & BERTRAM DR
VIQLET, DV & BERTRAM DR
URVINE DR & WOOLFT LN
IRVINE DR & MOORGATE ST
22320 ANNA MARIA CT
OS
White Pines DR & BRAYDON CT
White Pines DR & MOORGATE ST
22320 ANNA MARIA CT
 | 16 3 42 p 17 3 44 p 18 3 45 p 19 3 46 p 20 3 47 p 21 3 45 p 22 3 49 p 23 3 50 p 24 3 52 p 25 3 54 p 26 3 55 p 26 3 55 p 27 21 a 3 7 20 a 2 7 21 a 3 7 22 a 4 7 25 a 5 7 26 a 6 7 27 a
 | MEADOWSROOK RD & HARBERT CT
SEVEN MALE RD & PLERSON DR
STOWLENGH ST & SMOCK
OPPOLLD ST & FMY RD
OPPOLLD ST & FMY RD
OPPOLLD ST & MANAY RD
STOWLENGH ST & MANAY ST
SEVEN MALE RD & NORTHRIDGE DR
CARDENE WAY & NORTHRIDGE DR
SEVEN MALE RD & CORLINA DR
SEVEN MALE RD & NORTHRIDLE PL DR
HAMS SHORE LN & GORTHVILLE PL DR
HAMS SHORE LN & MODOCREEK BLYD
WOODCREEK BLYD & WOODCREEK BLYD | 10 726a 11 727a 12 728a 13 728a 14 730a 15 730a 16 733a 17 734a 18 736a Run. NMWD 1 316p 2 317p 3 318p 4 318p 5 320p 6 321p 7 334p Run. MMMP 1 737a 2 742a 3 742a
 | 16111 PINE VALLEY DR
CYTRESS POINT DR & LOG HILL RD
CYTRESS POINT DR & Jupter Hils DR
150/7 Jupter Hils DR
CYTRESS POINT DR & JUGUSTA CT
44114 CYTRESS POINT DR & JUGUSTA CT
44114 CYTRESS POINT DR & JUGUSTA CT
8000000 R BLYD & BROADMOOR CR S
BROADMOOR BLYD & BROADMOOR CR S
43523 Prestwick CIR
30
DELTA DR & E NORTHYLLE TR
E MORTHYLLE TR
607111YLLE TR
60711YLLE TR
60711 | 12 744 a
13 745 a
AMERMAN
R.n. CAME
1 401 p
2 402 p
3 404 p
4 405 p
4 405 p
5 406 p
6 407 p
7 409 p
8 412 p
9 413 p
10 414 p
11 416 p
13 417 p
14 418 p
 | MURENY WAY & MURENY GT
MURENY WAY & RODEWOOD CT
49753 PARKSIDE DR
ELEMENTARY
D4
43643 NINE MILE RD W
NINE MILE RD W
A D4ELSEA LN
CASTLEWOOD & MYSTIC FOREST
44862 CASTLEWOOD
23172 MYSTIC FOREST
23220 MYSTIC FOREST
23220 MYSTIC FOREST
4020 COTTSFORD ST
4020 COTTSFORD ST
4020 COTTSFORD ST
40301 COTTSFORD ST | 2 359 p
3 401 p
4 403 p
5 414 p
6 422 p
7 424 b
8 426 p
9 429 p
Fun. NAMO
1 1201 p
2 1205 p
3 1207 p
4 1214 p
5 1216 p
6 1217 p
7 1218 p
8 1219 p
 | 22825 VASLIOS CT
49805 KINKE MILE RD W
22226 HULSJOE CT
520 SOUTT ST
17139 STONEBROOK DR
44524 WHITE PWE CAR E
44070 DEEP HOLLOW CAR
06
47725 BELLAGIO
20490 WESTVEW
21081 Equestian
49969 SEVEN MILE
18952 BAYBERRY
18841 HEATHER RIDGE
17919 CRESTBROOK |
| Burn. KH-HLD 1 3.20 p 2 3.22 p 3 3.22 p 3 3.22 p 3 3.22 p 3 3.25 p 5 3.27 p 6 3.28 p 7 3.30 p Run. KHLP 1 7.35 a 2 7.36 a 3 7.37 a 4 7.39 a 5 7.41 a 6 7.42 a 7 7.44 a Run. P.HILD 1 3.19 p 2 3.20 p 3 3.21 p
 | CS
White Pines DR & BRAYDON CT
White Pines DR & BRAYDON CT
White Pines DR & BERTRAM DR
VOLET LVL& BERTRAM DR
OCYNON CT & FULLER DR
IRVINE DR & VOLET LN
IRVINE DR & MOORGATE ST
22200 ANNA MARIA CT
OS
White Pines DR & BRAYDON CT
White Pines DR & BRAYDON CT
BRAYDON CT | 16 3 42 p 17 3 44 p 18 3 45 p 19 3 46 p 20 3 47 p 21 3 45 p 23 3 50 p 24 3 52 p 25 3 54 p 26 3 55 p Run. DMUVP 1 7 20 a 2 7 21 a 3 7 25 a 5 7 26 a 6 7 27 a 9 7 33 a 10 7 34 a 11 7 35 a 12 7 35 a 13 7 37 a 14 7 38 a

 | MEADOWSROOK RD & HARBERT CT
SEVEN MALE RD & RERSON OR
STOKELEGN ST & SNOCK
OPPOLLD ST & FRY RD
OPPOLLD ST & FRY RD
OPPOLLD ST & MAXOFEL ST
INF76 MAXWELL ST
STOKELEGN ST & MARLYN ST
SEVEN MALE RD & NORTHRDGE OR
CARDENE WAY & NORTHRDGE OR
CARDENE WAY & NORTHRDGE OR
SEVEN MALE RD & NORTHRDGE OR
SEVEN MALE RD & NORTHRDGE OR
SEVEN MALE RD & CORLINA DR
SEVEN MALE W
FALLBROOK CT & WOOCREDER BLYD
WOODCREEK BLYD & WOOCREDEC CT
WATERGREEN CR & COMPANY OR
BIGHT MALE W & SPRING LN
DAYFELLE DR & CAMBRIDGE CT
39726 GOLYAEW DR
WINDRIDGE DR & WINDSOME DR | 10 726a 11 727a 12 728a 13 728a 14 730a 15 730a 16 733a 18 726a 19 734a 18 736a 10 3316p 2 317p 3 318p 5 320p 6 321p 7 334p Run, NMNUD 1 1 735a 2 318p 5 320p 6 321p 7 334p 1 7.37a 2 7.42a 3 7.45a
 | 16111 PARE VALLEY DR
CYTRESS POINT DR & LOG HELL RD
CYTRESS POINT DR & Jupder Hils DR
16047 Jupiter Hils DR
CYTRESS POINT DR & AUGUSTA CT
41114 CYTRESS POINT DR
BROADMOOR N & BROADMOOR CIR S
BROADMOOR N & BROADMOOR CIR S
BROADMOOR N & BROADMOOR CIR S
30
DELTA DR & E MORTHMULE TR
E MORTHYLLE TR & MEADOW TR
40781 NORTHMULE TR
FARFIELD CT & COACHYOOD CIR
874 COACHYOOD CIR
874 COACHYOOD CIR
874 COACHYOOD CIR
874 COACHYOUD CIR
874 COACHYOULE TR
60000 TR
874 COACHYOULE TR
874 COACHYOUD CIR
874 COACH | 12 744 a
13 745 a
AMERMAN
R.n. CAME
1 401 p
2 402 p
3 404 p
4 405 p
5 406 p
6 407 p
7 409 p
8 412 p
9 413 p
10 414 p
11 416 p
13 417 p
14 418 p
Run CAME
1 815 a
2 8.17 a
 | MURENY WAY & MURENY GT
MURENY WAY & MURENY GT
49753 PARKSIDE DR
ELEMENTARY
D4
43643 MINE MILE RD W
MINE MILE RD W
MINE MILE RD W
A486 CATLEWOOD & MYSTIC FOREST
4486 CATLEWOOD & MYSTIC FOREST
4020 COTTISFORD ST
4020 COTTISFORD ST
4020 COTTISFORD ST
4021 COTTISFORD ST
4026 COTTISFORD ST
4036 COTTISFORD ST
404
4051 WYNGATE DR
4050 COTTISFORD ST
404
4051 WYNGATE DR
4050 COTTISFORD ST
404
4051 WYNGATE DR
4050 COTTISFORD ST
404
4050 WINGATE DR
4050 COTTISFORD ST
404
4050 WINGATE DR
4050 COTTISFORD ST | 2 3.59 p
3 401 p
4 403 p
5 414 p
6 422 p
7 424 p
8 426 p
9 429 p
Fun. NAMO
1 1201 p
2 1205 p
3 1207 p
4 1214 p
5 1216 p
6 1217 p
7 1218 p
8 1219 p
9 1221 p
Run: A1MO
1 402 p
2 403 p
3 403 p
4 404 p
5 405 p
6 405 p
 | 22825 VASLIOS CT
49805 KINKE MILE RD W
22266 HULSIOE CT
920 SOUTT ST
17139 STONEBROOK DR
44524 WHITE PINE CAR E
44070 DEEP HOLLOW CAR
06
47725 BELLAGIO
20450 WESTVIEW
20450 WESTVIEW
20450 WESTVIEW
20450 WESTVIEW
20450 WESTVIEW
20450 EXERTINEW
20450 EXERTINEW
204 |
| Burn. KH-HLD. 1 3.20 p 2 3.22 p 3 3.22 p 3 3.22 p 3 3.25 p 5 3.27 p 6 3.28 p 7 3.30 p Ran. K-HLP 1 7.35 a 2 7.36 a 3 7.37 a 4 7.392 b 5 7.41 a 6 7.42 a 7 7.44 a Run. PHILD 1 3.19 p 2 3.20 p 3 3.21 p 4 3.22 p 5 3.23 p 6 3.24 p 7 3.31 p Paux PHILP 1 7.27 a
 | CS
White Pines DR & BRAYDON CT
White Pines DR & BRAYDON CT
White Pines DR & BRAYDON CT
White Pines DR & VIOLET DR
IRVINE DR & VIOLET DR
IRVINE DR & VIOLET LN
IRVINE DR & MOORGATE ST
22200 ANNA MARIA CT
OS
White Pines DR & BRAYDON CT
White Pines DR & BRAYDON CT
Whit | 16 3 42 p 17 3 44 p 18 3 45 p 19 3 46 p 20 3 47 p 21 3 45 p 23 3 50 p 24 3 52 p 25 3 54 p 26 3 55 p 26 3 55 p 7 7 20 a 2 7 21 a 3 7 22 a 4 7 25 a 5 7 26 a 6 7 27 a 9 7 33 a 10 7 34 a 11 7 35 a 12 7 36 a 13 7 37 a 14 7 38 a 15 7 40 a 16 7 42 a

 | MEADOWSROOK RD & HARBERT CT
SEVEN MILE RD & RERSON OR
STOKELEIGH ST & SMOCK
OPPOLLO ST & FRY RD
OPPOLLO ST & FRY RD
OPPOLLO ST & MAXIVEL ST
STOKELEIGH ST & MARILYN ST
SEVEN MILE RD & NORTHRIDGE OR
CARDENE WAY & NORTHRIDGE OR
CARDENE WAY & NORTHRIDGE OR
SEVEN MILE RD & ADRITHRIDGE OR
SEVEN MILE RD & ADRITHRIDGE OR
SEVEN MILE RD & CORLINA DR
SEVEN MILE WAY & NORTHRILE PL DR
41549 EIGHT MILE W
FALLBROOK CT & WOOCREDGE CT
WINTERGREEN CR & EIGHT MILE W
EIGHT MILE WA & SPRING LN
DAVFELLE DR & CAMBRIDGE CT
33725 GOLFVIEW DR
WINDRIDGE DR & WINDSOME DR
WINDRIDGE DR & WINDSOME DR
WINDRIDGE DR & WINDSOME DR
SEVEN MILE RD & MEADOWRROOK RD
MEADOWBROOK RD & HABERT CT
SEVEN MILE RD & MEADOWBROOK RD
MEADOWBROOK RD & HABERT CT
SEVEN MILE RD & MEADOWBROOK RD
MEADOWBROOK RD & HABERT CT
SEVEN MILE RD & MEADOWBROOK RD | 10 726a 11 727a 12 728a 13 728a 14 730a 15 730a 16 733a 17 734a 18 736a Run, NMWD 1 1 316p 2 317p 3 318p 4 318p 5 320p 6 321p 7 334p 7 334p 1 7.37a 2 742a 3 7.42a 4 7.43a 5 7.45a 7 7.47a Run, OWMCO 0.00000000000000000000000000000000000
 | 16111 PARE VALLEY DR
CYTRESS POINT DR & JACKE HAIS DR
16047 J.pdtz HAIS DR
CYTRESS POINT DR & JACKE HAIS DR
16047 J.pdtz HAIS DR
CYTRESS POINT DR & AUGUSTA CT
41114 CYTRESS POINT DR
BROADMOOR N & BROADMOOR CR S
BROADMOOR CR S
BROADMOOR N & BROADMOOR CR S
BROADMOOR N & BROADMOOR CR S
BROADMOOR N & BROADMOOR CR S
BROADMOOR OF N'NULE TR
4070 NORTHYNLLE TR
4070 NORTHYNLE TR
4070 NORTHYNLE TR
4070 NORTHYNLLE TR
4070 NORTHYNLE TR
4070 | 12 744 a
13 745 a
AMERIMAN
R.n. CAME
1 401 p
2 402 p
3 404 p
4 405 p
5 406 p
6 407 p
7 409 p
8 412 p
9 413 p
10 414 p
11 416 p
12 416 p
13 417 p
14 418 p
Run CAME
1 815 a
 | MURDENY WAY & MURDENY GT
MURDENY WAY & RODGEWOOD CT
49753 PARKSIDE DR
ELEMENTARY
04
43643 NINE MILE RD W
NINE MILE RD W & CHELSEA LN
CASTLEWOOD & MYSTIC FOREST
43488 CASTLEWOOD
20172 MYSTIC FOREST
20220 MYSTIC FOREST
20220 MYSTIC FOREST
20220 MYSTIC FOREST
20220 MYSTIC FOREST
20220 MYSTIC FOREST
20230 MYSTIC FOREST
20230 MYSTIC FOREST
20230 MYSTIC FOREST
20240 COTTISFORD ST
40261 WYNGATE DR
43541 COTTISFORD ST
43461 COTTISFORD ST | 2 3.59 p
3 401 p
4 403 p
5 414 p
6 422 p
7 424 p
8 426 p
9 429 p
Fun. NAMO
1 1201 p
2 1206 p
3 1207 p
4 1214 p
5 1216 p
6 1217 p
7 1218 p
8 1219 p
9 1221 p
Rur: AIMO
1 402 p
2 403 p
3 403 p
4 404 p
5 406 p
7 407 p
8 407 p
8 409 p
 | 22825 VASLIOS CT
49805 KINKE MILE RD W
22266 HILLSOE CT
920 SOUTT ST
17139 STONEBROOK DR
44524 WHITE PINE CIR E
44070 DEEP HOLLOW CIR
06
47725 BELLAGIO
20490 WESTVIEW
21081 Equestrun
49969 SEVEN MILE
18837 BAVERRY
18837 BAVERRY
18837 BAVERRY
18347 BAVERRY
18347 BAVERRY
18347 BAVERRY
10
22045 BECX RD
47500 BELLAGIO DR
47500 BELLAGIO DR
47500 BELLAGIO CT
47515 BELLAGIO CT |
| Run. KH4LD 1 3.20 p 2 3.22 p 3 3.22 p 3 3.22 p 3 3.25 p 5 3.27 p 6 3.28 p 7 3.30 p Run. K4LP 1 7.35 a 2 7.35 a 3 7.37 a 4 7.39 a 5 7.41 a 6 7.42 a 7 7.44 a Run. PHUD 1 3.19 p 2 3.20 p 3 3.21 p 4 3.22 p 5 3.21 p 4 3.22 p 5 3.21 p 4 3.22 p 5 3.21 p 4 3.22 p 6 3.24 p 7 3.31 p
 | CS
White Pines DR & BRAYDON CT
White Pines DR & BRAYDON CT
White Pines DR & BRAYDON CT
White DR & VIOLET LN
IRVINE DR & VIOLET LN
IRVINE DR & MOORGATE ST
22220 ANNA MARIA CT
CS
White Pines DR & BRAYDON CT
White Pines DR & BRAYDON CT
Whit | 16 3 42 p 17 3 44 p 18 3 45 p 19 3 46 p 20 3 47 p 21 3 45 p 22 3 49 p 23 3 52 p 24 3 52 p 25 3 54 p 25 3 55 p Run. OMVP 1 7 20 a 2 7 26 a 3 7 23 a 4 7 25 a 6 7 27 a 7 7 28 a 8 7 30 a 10 7 34 a 11 7 35 a 12 7 43 a 13 7 37 a 14 7 38 a 15 7 40 a 16 7 42 a

 | MEADOWBROOK RD & HARBERT CT
SEVEN MALE RD & REPSON DR
STOKELEGH ST & SNOCK
OPPOLLO ST & FRY RD
OPPOLLO ST & FRY RD
OPPOLLO ST & MAXOFEL ST
STONELEIGH ST & MARILYN ST
SEVEN MALE RD & NORTH-RDGE DR
CARDENE WAY & NORTH-RDGE DR
SEVEN MILE RD & CORLINA DR
SEVEN MILE RD & SPANG LN
DAVELLE DR & CAMBRIDGE CT
SEVEN MILE RD & WINDSOME DR
WINDRIDGE DR & SPANG LN
DAVELLE DR & WINDSOME DR
WINDRIDGE DR & SPANG SET
SEVEN MILE RD & MARDER DR
SEVEN MILE RD & MARDER TCT
SEVEN MILE RD & PERSON DR | 10 726a 11 727a 12 728a 13 728a 14 730a 15 730a 16 733a 17 734a 18 736a Ran. NMWO 1 316p 2 317p 3 318p 4 318p 5 320p 6 321p 7 334p 1 737a 2 742a 3 742a 4 743a 5 744a 6 745a 7 747a Ran. OWHO 1 321p 2 322p 3 323p 4 324p 3 323p 3 323p 4 324p
 | 16111 PAE VALLEY DR
CYTRESS POINT DR & LOG HELL RD
CYTRESS POINT DR & Jupter Hils DR
16047 Jupter Hils DR
CYTRESS POINT DR & Jupter Hils DR
16047 Jupter Hils DR
CYTRESS POINT DR & JUGUSTA CT
4111 C CYTRESS POINT DR
BROADMOOR N & BROADMOOR CIR S
BROADMOOR N & BROADMOOR CIR S
BROADMOOR N & BROADMOOR CIR S
43523 Prestwick CIR
30
DELTA DR & E MORTHAILLE TR
E MORTHAILLE TR
40470 MORTHAILLE TR
40470 MORTHAILLE TR
40470 MORTHAILLE TR
40470 MORTHAILLE TR
50
20
43550 SXI MILE RD
DELTA DR & E MORTHAILLE TR
E NORTHAILLE TR
40470 MORTHAILLE TR
4070 NORTHAILLE TR
4070 NORTHAILE TR
4070 NORTHAILE TR
4070 NORTHAILLE TR
4070 NORTHAILE TR
4070 NORTHAILLE TR
4070 NORTHAILLE TR
4070 NORTHAILLE TR
4070 NORTHAILE TR
50
NEWCASTLE CT & MANOR WOOD DR
MANOR WOOD DR & CLIMBIONT CR FE
20 ARMONT CIR E & FOUR SEASONS BLVD | 12 744 a
13 745 a
AMERIMAN
R.n. CAME
1 401 p
2 402 p
3 404 p
4 405 p
4 405 p
5 406 p
6 407 p
7 409 p
8 412 p
9 413 p
10 414 p
11 416 p
13 417 p
14 418 p
R.m. CAME
1 815 a
2 817 a
3 8.18 a
4 8.19 a
5 8.20 a
6 8.22 a
7 8.25 a
8 8.26 a
9 8.27 a
 | MURENY WAY & MURENY GT
MURENY WAY & MURENY GT
49753 PARKSIDE DR
49753 PARKSIDE DR
ELEMENTARY
D4
45643 MINE MILE RD W
MINE MILE RD W & DHELSEA LN
CASTLEWCOD & MYSTIC FOREST
44980 CASTLEWCOD
20172 MYSTIC FOREST
2220 MYSTIC FOREST
40501 COTTISFORD ST
COTTISFORD ST & COTTISFORD CT
40501 COTTISFORD ST
COTTISFORD ST & COTTISFORD ST
40601 COTTISFORD ST
40700 COTTISFORD ST
40700 COTTISFORD ST
40700 COTTISFORD ST
40700 COTISFORD ST
40700 COTTISFORD ST | 2 3.59 p
3 401 p
4 403 p
5 414 p
6 422 p
7 424 p
8 426 p
9 429 p
Fun. NAMO
1 1201 p
2 1205 p
3 1207 p
4 1214 p
5 1216 p
6 1217 p
7 1218 p
8 1221 p
P.L.K. ALMO
1 402 p
2 403 p
3 403 p
3 403 p
5 405 p
6 405 p
6 405 p
8 407 p
8 407 p
 | 22825 VASLIOS CT
49805 KINK MILE RD W
2226 HILLISDE CT
520 SOUTT ST
17139 STONEBROOK DR
44524 WHITE PINE CIR E
44070 DEEP HOLLOW CIR
06
47725 BELLAGIO
20490 WESTVIEW
21081 Equestion
18837 BAYBERRY
18837 BAYBERRY
18837 BAYBERRY
18837 BAYBERRY
18837 BAYBERRY
18837 BAYBERRY
18837 BAYBERRY
18341 HEATHER RIDGE
17919 CRESTBROOK
17477 MYSTIC VALLEY
10
20459 BELLAGIO DR
47530 BELLAGIO DR
47530 BELLAGIO DR
47530 BELLAGIO DR
47530 BELLAGIO DR
47530 BELLAGIO DR |
| Run. KHLD 1 3.20 p 2 3.22 p 3 3.22 p 3 3.22 p 3 3.25 p 5 3.27 p 6 3.28 p 7 3.30 p Ran. KALP 1 7.35 a 2 7.36 a 3 7.37 a 4 7.392 b 5 7.41 a 6 7.42 a 7 7.44 a 8.un. PHILD 1 3.19 p 2 3.20 p 5 3.23 p 6 3.24 p 7 7.44 a 3 3.21 p 4 3.21 p 5 3.23 p 6 3.24 p 7 7.44 a 3 7.45 a 4 7.47 a 5 7.48 a Run Rvit.D 1 3.36 p
 | CS
White Pines DR & BRAYDON CT
White Pines DR & BRAYDON CT
White Pines DR & BRAYDON CT
White Pines DR & POLER DR
EXTRA DE A VOLET LN
IRVINE DR & WOLFEL N
IRVINE DR & WOLFEL N
IRVINE DR & MOORGATE ST
22200 ANNA MARIA CT
OS
White Pines DR & BRAYDON CT
White DR & WOLFT LN
IRVINE DR & WOLFT LN
IRVINE DR & SUBARESIDE LN
STANSTEAD RD & ELMSAKERE DR
21168 STANSTEAD RD
GRASWERE RD & BRAYDENSON RD
49596 Waterstone Este CIR
CH GWIDDEN DR & B DUNSANY RD
GRASWERE RD & B BATLEFORD LN
STANSTEAD RD & BLUSSAKERE DR
GLENHILL DR & ELMSAKERE DR
GLENHILL DR & ELMSAKERE DR
GLENHILL DR & ELMSAKERE DR
31
WATERLAND DR & MILLSIDE DR
 | 16 3 42 p 17 3 44 p 18 3 45 p 19 3 46 p 20 3 47 p 21 3 45 p 22 3 49 p 23 3 50 p 24 3 52 p 25 3 54 p 26 3 55 p 1 7 20 a 2 7 21 a 3 7 22 a 2 7 21 a 3 7 25 a 6 7 27 a 6 7 27 a 9 7 33 a 10 7 34 a 11 7 35 a 12 7 35 a 13 7 37 a 14 7 35 a 15 7 40 a 16 7 42 a 17 7 43 a 18 7 44 a 19 7 45 a
 | MEADOWSROOK RD & HARBERT CT
SEVEN MILE RD & RERSON OR
STOKELEIGH ST & SMOCK
OPPOLLO ST & FRY RD
OPPOLLO ST & FRY RD
OPPOLLO ST & MAXIVEL ST
STOKELEIGH ST & MARILYN ST
SEVEN MILE RD & NORTHRIDGE OR
CARDENE WAY & NORTHRIDGE OR
CARDENE WAY & NORTHRIDGE OR
CARDENE WAY & NORTHRIDGE OR
SEVEN MILE RD & CORLINA DR
SEVEN MILE RD & CORLINA DR
39
LAKE SHORE LN & GRISWOLD ST
GRISWOLD ST & MORTHVILLE PL DR
41849 EIGHT MILE W
FALLBROOK CT & WOODCREEK BLVD
WOODCREEK BLVD & WOODCREEK BLVD
WOODCREEK BLVD & WOODCREEK BLVD
WONDCREEK BLVD & WOODCREEK BLVD
WINTERGREEN CR & EIGHT MILE W
EIGHT MILE W & SPRING LN
DANFELLE DR & CAMBRIDGE CT
33728 GOLFNEW OR
WINDRIDGE DR & WINDSOME DR
WINDRIDGE DR & WINDSOME DR
WINDRIDGE DR & MARDOWROK RD
SEVEN MILE RD & WADD WOROK RD
SEVEN MILE RD & WADD NGROK RD SEVEN ND
SEVEN MILE RD & WADD NGR | 10 726a 11 727a 12 728a 13 728a 14 730a 15 730a 16 733a 17 734a 18 736a Run, NMWD 1 1 316p 2 317p 3 318p 4 318p 5 320p 6 321p 7 334p 8 742a 4 743a 5 744a 6 745a 7 747a Run, OWMCJ 322p 1 321p 2 322p 3 322p 3 322p 3 322p 3 324p 5 325p 6 326p 3 322p 3 322p 3 3
 | 16111 PANE VALLEY DR
CYTRESS POINT DR & LOG HELL RD
CYTRESS POINT DR & Jupder Hils DR
16047 Jupiter Hils DR
CYTRESS POINT DR & AUGUSTA CT
41116 CYTRESS POINT DR
BROADMOOR N & BROADMOOR CIR S
BROADMOOR CIR & MEADOW TR
40781 NORTHYLLE TR
BROADMOOD CIR
BY CENTER ST N
30
43560 SXI MILE RD
DELTA DR & E NORTHYLLE TR
E NORTHYLLE TR & MEADOW TR
40783 NORTHYLLE TR
FARFIELD CT & COACHYOOD CIR
40634 COACHWOOD CIR
MESSON FOINTE & MANOR WOOD DR
MANOR WOOD DR & CLAISMONT CIR E
CLARMONT CIR & & STOMENOGE CT
18212 PARKSHORE DR | 12 744 a
13 745 a
AMERIMAN
R.n. CAME
1 401 p
2 402 p
3 404 p
4 405 p
4 405 p
5 406 p
6 407 p
7 409 p
8 412 p
9 413 p
10 414 p
11 416 p
13 417 p
14 418 p
R.m. CAME
1 815 a
2 817 a
3 8.18 a
4 8.19 a
5 8.20 a
6 8.22 a
7 8.25 a
8 8.26 a
9 8.27 a
10 8.29 a
11 8.29 a
12 8.31 a
 | MURENY WAY & MURENY GT
MURENY WAY & MURENY GT
49753 PARKSIDE DR
49753 PARKSIDE DR
C C C C C C C C C C C C C C C C C C C | 2 3.59 p
3 401 p
4 403 p
5 414 p
6 422 p
7 424 p
8 429 p
Fun. NAMO
1
1201 p
2 1205 p
2 1205 p
3 1207 p
4 1214 p
5 1216 p
6 1217 p
7 1218 p
8 1219 p
9 1221 p
Run: A1MO
1 402 p
2 403 p
3 403 p
4 404 p
5 405 p
6 405 p
6 406 p
7 407 p
8 407 p
9 409 p
10 410 p
11 411 p
13 413 p
14 414 p
15 415 p
16 417 p | 22825 VASLIOS CT
49805 KINKE MILE RD W
22266 HULLSDE CT
920 SOUTT ST
17139 STONEBROOK DR
44524 WHITE PINE CAR E
44070 DEEP HOLLOW CAR
06
47725 BELLAGIO
20490 WESTVIEW
20081 Equestrum
49969 SEVEN MILE
18827 BAYBERRY
18837 BAYBERRY
18837 BAYBERRY
18837 BAYBERRY
18841 HEATHER RIDGE
17919 CRESTBROOK
17477 MYSTIC VALLEY
10
2045 BECX RD
47503 BELLAGIO DR
FLORENCE DR & RAVELLO CT
47503 BELLAGIO DR
47903 BELLAGIO CR
47905 BELLAGIO CR
47905 BELLAGIO CR
47505 BELLAGIO CR
47905 BELLAGIO CR
21525 BECX RD
21525 BECX RD
215 |
| Run. KHLD 1 3.20 p 2 3.22 p 3 3.22 p 3 3.25 p 5 3.27 p 6 3.26 p 7 3.30 p Ran. K-RLP 1 7.35 a 2 7.36 a 3 7.37 a 4 7.392 b 5 7.41 a 6 7.42 a 7 7.44 a Run. PHILD 1 3.19 p 2 3.20 p 3 3.21 p 4 3.22 p 5 3.23 p 6 3.24 p 7 3.31 p Punt. PHILP 1 7.45 a 4 7.47 a 2 7.48 a Run. FvilLD 1 3.36 p 2 3.33 p 4 3.33 p 3 3.37 p </td <td>CS
White Pines DR & BRAYDON CT
White Pines DR & BRAYDON CT
White Pines DR & BRAYDON CT
White Pines DR & BRAYDON CT
DEVRON CP & FULLER DR
EXTRANSE DR & WOLFEL IN
IRVINE DR & WOLFEL IN
IRVINE DR & WOLFEL IN
IRVINE DR & MOORGATE ST
22200 ANNA MARIA CT
OS
White Pines DR & BRAYDON CT
White Pines DR & BRAYDON CT
INFORMATION DR
ELMOSTATION CT
CS
CS
CS
WITE PINES DR & ELMOSTATE DR
ELMOSTATION CT
CS
CS
CS
WITE PINES DR & ELMOSTATE DR
CS
CS
CS
CS
CS
CS
CS
CS
CS
CS</td> <td>16 3 42 p 17 3 44 p 18 3 45 p 19 3 46 p 20 3 47 p 21 3 45 p 23 3 50 p 24 3 52 p 25 3 54 p 26 3 55 p 26 3 55 p 2 7 21 a 3 7 22 a 2 7 21 a 3 7 25 a 5 7 26 a 6 7 27 a 7 7 28 a 8 7 30 a 9 7 33 a 10 7 34 a 13 7 45 a 14 7 38 a 15 7 45 a 16 7 42 a 17 7 43 a 18 7 44 a 19 7 45 a 21 7 45 a 22 7 45 a 23 7 51 a 24 7 52 a 24</td> <td>MEADOWSROOK RD & HARBERT CT
SEVEN MILE RD & RERSON OR
STOKELEGN ST & SMOCK
OPPOLLO ST & FRY RD
OPPOLLO ST & FRY RD
OPPOLLO ST & MARLYN ST
STOKELEIGH ST & MARLYN ST
SEVEN MILE RD & NORTHRIDGE OR
CARDENE WAY & NORTHRIDGE DR
SEVEN MILE RD & NORTHRIDGE DR
SEVEN MILE RD & ORLINA DR
SEVEN MILE RD & CORLINA DR
SEVEN MILE RD & MOORHDGE CT
GRSWOLD ST & MOORHDGE CT
GRSWOLD ST & MOORHDGE CT
SEVEN MILE RD & WADOR DGE CT
SEVEN MILE RD & WADOR DG
SEVEN MILE RD & WADOR DR
SEVEN MILE RD & WADOR DR
STOKELEGH ST & SMOCK
OPPOLLO ST & FRY RD
OPPOLLO ST & FRY RD
OPPOLLO ST & MAXWELL ST
SEVEN WILE RD & MORTHRIDGE DR
SEVEN WILE RD & MORTHRIDGE DR
SEV</td> <td>10 726 a 11 727 a 12 728 a 13 728 a 14 730 a 15 730 a 16 733 a 17 734 a 18 736 a Run, NMWO 1 1 316 p 2 317 p 3 318 p 4 318 p 5 320 p 6 321 p 7 334 p 8 742 a 4 743 a 5 744 a 6 743 a 7 747 a Run, OWMC 1 1 321 p 2 322 p 3 323 p 4 324 p 5 325 p 6 326 p 7 327 p 8 328 p 9 329 p 10 329 p</td> <td>16111 PARE VALLEY DR
CYTRESS POINT DR & LOG HELL RD
CYTRESS POINT DR & Jupder Hils DR
16047 Jupiter Hils DR
CYTRESS POINT DR & AUGUSTA CT
41114 CYTRESS POINT DR
BROADMOOR N & BROADMOOR CIR S
BROADMOOR N & BROADMOOR CIR S
43523 Prestwick CIR
30
DELTA DR & E MORTHMULE TR
40470 NORTHMULE TR
40470 NORTHMULE TR
70
SO
30
45560 SXI MILE RD
DELTA DR & E MORTHMULE TR
874 CONCENTION
874 CONCENTION
874 CONCENTION
874 CONCENTION
8750 NORTHMULE TR
40783 NORTHMULE TR
50
854 COACHWOOD CIR
25
NEWCASTLE CT & MANOR WOOD DR
MANOR WOOD DR & CLARMONT CIR E
CLARMONT CIR & & STOMERIOGE CT
18212 PARKSHORE DR</td> <td>12 744 a
13 745 a
AMERIMAN
R.n. CAME
1 401 p
2 402 p
3 404 p
4 406 p
4 406 p
5 406 p
6 407 p
7 409 p
8 412 p
9 413 p
10 414 p
11 416 p
13 417 p
14 418 p
Run CAME
1 815 a
2 817 a
3 8.18 a
4 819 a
5 820 a
6 822 a
7 825 a
8 826 a
9 827 a
10 829 a
11 829 a
12 831 a
13 833 a
Run LIAWP</td> <td>MURENY WAY & MURENY GT
MURENY WAY & RODEWOOD CT
49753 PARKSIDE DR
ELEMENTARY
04
43643 NINE MILE RD W
NNE MILE RO W & DHELSEA LN
CASTLEWOOD & MYSTIC FOREST
44480 CASTLEWOOD
21172 MYSTIC FOREST
10751C FOREST & MICLENN CT
43628 COTTISFORD ST
40201 COTTISFORD ST
40201 COTTISFORD ST
40361 COTTISFORD ST
40361 COTTISFORD ST
40461 KINKGATE DR
40561 KINKGATE DR
40561 KINKG MILE RD W
CASTLEWOOD & MYSTIC FOREST
40481 COTTISFORD ST
40461 KINKGATE DR
40501 COTTISFORD ST
40561 KINKG MILE RD W
CASTLEWOOD & MYSTIC FOREST
40481 COTTISFORD ST
40561 KINKG MILE RD W
CASTLEWOOD & MYSTIC FOREST
40481 COTTISFORD ST
40561 KINKG MILE RD W
CASTLEWOOD ST
40561 KINKG FOREST
40501 COTTISFORD ST
40501 COTTISFORD ST
4051 COTT</td> <td>2 3.59 p
3 401 p
4 403 p
5 414 p
6 422 p
7 424 p
8 426 p
9 429 p
Fun. NAMO
1 1201 p
2 1205 p
2 1205 p
3 1207 p
4 1214 p
5 1216 p
6 1217 p
7 1218 p
8 1219 p
9 1221 p
Run: A1MO
1 402 p
2 403 p
3 403 p
4 404 p
5 405 p
6 405 p
6 405 p
8 407 p
9 409 p
10 410 p
11 4.11 p
13 4.13 p
14 414 p
15 415 p
16 417 p
17 418 p
18 420 p</td> <td>22825 VASILIOS CT
49805 KINKE MILE RD W
22266 HILLSOE CT
520 SOUTT ST
17139 STONÉBROOK DR
44524 WHITE PINE CIR E
44070 DEEP HOLLOW CIR
06
47725 BELLAGIO
20490 WESTVEW
2001 Equestrun
49969 SEVEN MILE
18827 BAVBERRY
18837 BAVBERRY
18837 BAVBERRY
18837 BAVBERRY
18837 BAVBERRY
18347 BAVBERRY
18347 BAVBERRY
18347 BAVBERRY
18347 BAVBERRY
18347 BAVBERRY
18347 BAVBERRY
18347 BAVBERRY
18347 BAVBERRY
19350 BELLAGIO DR
47503 BELLAGIO DR
47503 BELLAGIO CT
47503 BELLAGIO CT
47503 BELLAGIO CT
47503 BELLAGIO CT
47503 BELLAGIO CT
21102 MATBLRY PARK DR
20450 WESTVIEW DR
20150 WESTVIEW DR
20150 WESTVIEW DR</td>
 | CS
White Pines DR & BRAYDON CT
White Pines DR & BRAYDON CT
White Pines DR & BRAYDON CT
White Pines DR & BRAYDON CT
DEVRON CP & FULLER DR
EXTRANSE DR & WOLFEL IN
IRVINE DR & WOLFEL IN
IRVINE DR & WOLFEL IN
IRVINE DR & MOORGATE ST
22200 ANNA MARIA CT
OS
White Pines DR & BRAYDON CT
White Pines DR & BRAYDON CT
INFORMATION DR
ELMOSTATION CT
CS
CS
CS
WITE PINES DR & ELMOSTATE DR
ELMOSTATION CT
CS
CS
CS
WITE PINES DR & ELMOSTATE DR
CS
CS
CS
CS
CS
CS
CS
CS
CS
CS | 16 3 42 p 17 3 44 p 18 3 45 p 19 3 46 p 20 3 47 p 21 3 45 p 23 3 50 p 24 3 52 p 25 3 54 p 26 3 55 p 26 3 55 p 2 7 21 a 3 7 22 a 2 7 21 a 3 7 25 a 5 7 26 a 6 7 27 a 7 7 28 a 8 7 30 a 9 7 33 a 10 7 34 a 13 7 45 a 14 7 38 a 15 7 45 a 16 7 42 a 17 7 43 a 18 7 44 a 19 7 45 a 21 7 45 a 22 7 45 a 23 7 51 a 24 7 52 a 24

 | MEADOWSROOK RD & HARBERT CT
SEVEN MILE RD & RERSON OR
STOKELEGN ST & SMOCK
OPPOLLO ST & FRY RD
OPPOLLO ST & FRY RD
OPPOLLO ST & MARLYN ST
STOKELEIGH ST & MARLYN ST
SEVEN MILE RD & NORTHRIDGE OR
CARDENE WAY & NORTHRIDGE DR
SEVEN MILE RD & NORTHRIDGE DR
SEVEN MILE RD & ORLINA DR
SEVEN MILE RD & CORLINA DR
SEVEN MILE RD & MOORHDGE CT
GRSWOLD ST & MOORHDGE CT
GRSWOLD ST & MOORHDGE CT
SEVEN MILE RD & WADOR DGE CT
SEVEN MILE RD & WADOR DG
SEVEN MILE RD & WADOR DR
SEVEN MILE RD & WADOR DR
STOKELEGH ST & SMOCK
OPPOLLO ST & FRY RD
OPPOLLO ST & FRY RD
OPPOLLO ST & MAXWELL ST
SEVEN WILE RD & MORTHRIDGE DR
SEVEN WILE RD & MORTHRIDGE DR
SEV | 10 726 a 11 727 a 12 728 a 13 728 a 14 730 a 15 730 a 16 733 a 17 734 a 18 736 a Run, NMWO 1 1 316 p 2 317 p 3 318 p 4 318 p 5 320 p 6 321 p 7 334 p 8 742 a 4 743 a 5 744 a 6 743 a 7 747 a Run, OWMC 1 1 321 p 2 322 p 3 323 p 4 324 p 5 325 p 6 326 p 7 327 p 8 328 p 9 329 p 10 329 p
 | 16111 PARE VALLEY DR
CYTRESS POINT DR & LOG HELL RD
CYTRESS POINT DR & Jupder Hils DR
16047 Jupiter Hils DR
CYTRESS POINT DR & AUGUSTA CT
41114 CYTRESS POINT DR
BROADMOOR N & BROADMOOR CIR S
BROADMOOR N & BROADMOOR CIR S
43523 Prestwick CIR
30
DELTA DR & E MORTHMULE TR
40470 NORTHMULE TR
40470 NORTHMULE TR
70
SO
30
45560 SXI MILE RD
DELTA DR & E MORTHMULE TR
874 CONCENTION
874 CONCENTION
874 CONCENTION
874 CONCENTION
8750 NORTHMULE TR
40783 NORTHMULE TR
50
854 COACHWOOD CIR
25
NEWCASTLE CT & MANOR WOOD DR
MANOR WOOD DR & CLARMONT CIR E
CLARMONT CIR & & STOMERIOGE CT
18212 PARKSHORE DR | 12 744 a
13 745 a
AMERIMAN
R.n. CAME
1 401 p
2 402 p
3 404 p
4 406 p
4 406 p
5 406 p
6 407 p
7 409 p
8 412 p
9 413 p
10 414 p
11 416 p
13 417 p
14 418 p
Run CAME
1 815 a
2 817 a
3 8.18 a
4 819 a
5 820 a
6 822 a
7 825 a
8 826 a
9 827 a
10 829 a
11 829 a
12 831 a
13 833 a
Run LIAWP
 | MURENY WAY & MURENY GT
MURENY WAY & RODEWOOD CT
49753 PARKSIDE DR
ELEMENTARY
04
43643 NINE MILE RD W
NNE MILE RO W & DHELSEA LN
CASTLEWOOD & MYSTIC FOREST
44480 CASTLEWOOD
21172 MYSTIC FOREST
10751C FOREST & MICLENN CT
43628 COTTISFORD ST
40201 COTTISFORD ST
40201 COTTISFORD ST
40361 COTTISFORD ST
40361 COTTISFORD ST
40461 KINKGATE DR
40561 KINKGATE DR
40561 KINKG MILE RD W
CASTLEWOOD & MYSTIC FOREST
40481 COTTISFORD ST
40461 KINKGATE DR
40501 COTTISFORD ST
40561 KINKG MILE RD W
CASTLEWOOD & MYSTIC FOREST
40481 COTTISFORD ST
40561 KINKG MILE RD W
CASTLEWOOD & MYSTIC FOREST
40481 COTTISFORD ST
40561 KINKG MILE RD W
CASTLEWOOD ST
40561 KINKG FOREST
40501 COTTISFORD ST
40501 COTTISFORD ST
4051 COTT | 2 3.59 p
3 401 p
4 403 p
5 414 p
6 422 p
7 424 p
8 426 p
9 429 p
Fun. NAMO
1 1201 p
2 1205 p
2 1205 p
3 1207 p
4 1214 p
5 1216 p
6 1217 p
7 1218 p
8 1219 p
9 1221 p
Run: A1MO
1 402 p
2 403 p
3 403 p
4 404 p
5 405 p
6 405 p
6 405 p
8 407 p
9 409 p
10 410 p
11 4.11 p
13 4.13 p
14 414 p
15 415 p
16 417 p
17 418 p
18 420 p | 22825 VASILIOS CT
49805 KINKE MILE RD W
22266 HILLSOE CT
520 SOUTT ST
17139 STONÉBROOK DR
44524 WHITE PINE CIR E
44070 DEEP HOLLOW CIR
06
47725 BELLAGIO
20490 WESTVEW
2001 Equestrun
49969 SEVEN MILE
18827 BAVBERRY
18837 BAVBERRY
18837 BAVBERRY
18837 BAVBERRY
18837 BAVBERRY
18347 BAVBERRY
18347 BAVBERRY
18347 BAVBERRY
18347 BAVBERRY
18347 BAVBERRY
18347 BAVBERRY
18347 BAVBERRY
18347 BAVBERRY
19350 BELLAGIO DR
47503 BELLAGIO DR
47503 BELLAGIO CT
47503 BELLAGIO CT
47503 BELLAGIO CT
47503 BELLAGIO CT
47503 BELLAGIO CT
21102 MATBLRY PARK DR
20450 WESTVIEW DR
20150 WESTVIEW DR
20150 WESTVIEW DR |
| Burn KHLD 1 3.20 p 2 3.22 p 3 3.22 p 3 3.22 p 3 3.22 p 3 3.25 p 5 3.27 p 6 3.28 p 7 3.30 p Run KMLP 1 7.35 a 2 7.36 a 3 7.37 a 4 7.39 a 5 7.41 a 6 7.42 a 7 7.44 a Run PHILD 1 3.19 p 5 3.24 p 6 3.24 p 7 3.31 p Run PHILP 1 7.37 a 2 7.44 a 3 7.45 a 4 7.47 a 5 7.48 a Run RvitLO 1 3.36 p 3.37 p 3.37 p
 | CS
White Pines DR & BRAYDON CT
White Pines DR & BRAYDON CT
White Pines DR & BRAYDON CT
White Pines DR & BRAYDON CT
RYINE DR & VIOLET LN
IRVINE DR & VIOLET LN
IRVINE DR & MOORGATE ST
22220 ANNA MARIA CT
OS
White Pines DR & BRAYDON CT
White Pines DR
BRAYDON CR & BRAYDON CT
White Pines DR
BRAYDON CR & BRAYDON CT
BRAYDON CR & BRAYDON CT
AT STANSTEAD RD
BRAYDON CR & BRAYDON CR
AS
WATERLAND DR & HILLSIDE DR
Pine Race DR & BRAYDON CT
White Pines DR
BRAYDON CR & PLASSON CR
BRAYDON CR
BRA | 16 3 42 p 17 3 44 p 18 3 45 p 19 3 46 p 20 3 47 p 21 3 48 p 23 3 50 p 24 3 52 p 25 3 54 p 26 3 55 p 17 7 20 a 2 7 21 a 3 7 23 a 4 7 25 a 5 7 26 a 6 7 27 a 7 7 28 a 8 7 30 a 9 7 33 a 10 7 34 a 13 7 35 a 14 7 35 a 15 7 40 a 15 7 40 a 16 7 42 a 17 7 43 a 18 7 44 a 19 7 45 a 21 7 45 a 22 7 51 a 24 7 52 a
23 3 15 p 2
 | MEADOWBROOK RD & HARBERT CT
SEVEN MILE RD & RERSON DR
STOKELEIGH ST & SMOCK
OPPOLLO ST & FRY RD
OPPOLLO ST & FRY RD
OPPOLLO ST & MARLYN ST
SEVEN MILE RD & MORTHRDGE DR
CARDENE WAY & MORTHRDGE DR
SEVEN MILE RD & MORTHRDGE DR
SEVEN MILE RD & GRISWOLD ST
GRISWOLD ST & MARBOUR VL DR
SEVEN MILE RD & CORLINA DR
39
LAKE SHORE LN & GRISWOLD ST
GRISWOLD ST & MORTHVILLE RL DR
EIGHT MILE W & SORTHVILLE RL DR
EIGHT MILE W & SORTHVILLE RL DR
EIGHT MILE W & SORTHVILLE RL DR
EIGHT MILE W & SORTHVILE RL DR
EIGHT MILE W & SORTHVILE RL DR
WINDRIDGE DR & SINJSSOME DR
WINDRIDGE DR & WINDSOME DR
WINDRIDGE DR & MINDSOME DR
WINDRIDGE DR & PERSON DR
SEVEN MILE RD & WANDR DGE DR
SEVEN MILE RD & MARDEN DR
STONELEIGH ST & SANOCK
OPPOLLD ST & MARVELL ST
STONELEIGH ST & MARVEL ST
SEVEN MILE RD & MARDEN DR
CARDENE WAY & NORTHRIDGE DR
SEVEN WILE RD & HARBERT CT
SEVEN MILE RD & MARDEN DR
CARDENE WAY & NORTHRIDGE DR
SEVEN WILE RD & MARDEN DR
CARDENE WAY & NORTHRIDGE DR
SEVEN WILE RD & HARBERT CT
SEVEN MILE RD & MARDEN DR
SEVEN WILE RD & MARDEN DR | 10 726a 11 727a 12 728a 13 728a 14 730a 15 730a 16 733a 17 734a 18 736a Run. NMWO 1 316p 2 317p 3 318p 4 318p 5 320p 6 321p 7 334p 1 737a 2 742a 3 742a 4 743a 5 744a 6 745a 7 745a 7 745a 7 745a 7 322p 3 322p 3 323p 1 324p 5 325p 6 326p 7 323p 1 320p
 | 16111 PAE VALLEY DR
CYTRESS POINT DR & LOG HELL RD
CYTRESS POINT DR & Jupter Hils DR
15047 Jupiter Hils DR
CYTRESS POINT DR & Jupter Hils DR
15047 Jupiter Hils DR
CYTRESS POINT DR & JUGUSTA CT
4111 C CYTRESS POINT DR
BROADMOOR N & BROADMOOR CIR S
BROADMOOR N & BROADMOOR CIR S
BROADMOOR N & BROADMOOR CIR S
43523 Prestwick CIR
30
DELTA DR & E MORTHAULE TR
E MORTHAULE TR & MEADOW TR
40783 MORTHAULE TR
FARFIELD CT & CAACHVOOD CIR
874 CENTER ST N
30
43550 SXI MILE RD
DELTA DR & E MORTHAULE TR
E NORTHAULE TR & MEADOW TR
40783 MORTHAULE TR
E NORTHAULE TR & MEADOW TR
40783 MORTHAULE TR
50
CHATTO NORTHAULE TR
40470 NORTHAULE TR
4070 NORTHAULE TR
4070 NORTHAULE TR
4070 NORTHAULE TR
4070 NORTHAULE TR
4070 NORTHAULE TR
4070 NORTHAULE TR
50
REVEASTLE CT & CAACHVOOD CIR
40634 COACHWOOD CIR
40634 COACHWOOD CIR
40634 COACHWOOD CIR
40634 COACHWOOD CIR
40634 COACHWOOD CIR
40634 COACHWOOD CIR
4070 NORTHAULE TR
4078 NOOD R & CLIPMONT CR E
CLARMONT CIR W & STONERIDGE CT
18212 PARKSHORE OR
PARCHORE DR & STONERIDGE DR
48519 STONERIDGE DR
48520 BINGHAWITCH CT
17455 RIDGE RD | 12 7.44 a 13 7.45 a Run CAME 1 4.01 p 2 4.02 p 3 4.04 p 4 4.05 p 5 4.06 p 6 4.07 p 8 4.12 p 9 4.13 p 10 4.16 p 13 4.17 p 14 4.18 p Run CAME 1 13 4.17 a 14 4.18 p Run CAME 1 13 8.15 a 2 8.17 a 3 8.18 a 4 8.20 a 6 8.22 a 7 8.25 a 8 8.26 a 9 8.27 a 10 8.29 a 11 8.29 a 12 8.31 a 13 8.33 a Run LAWP A
 | MURGERY WAY & ANDERBY GT
MURGERY WAY & ANDERWOOD CT
49753 PARKSIDE DR
49753 PARKSIDE DR
49751 PARKSIDE D | 2 3.59 p
3 401 p
4 403 p
5 414 p
6 422 p
7 424 p
8 426 p
9 429 p
Fun. NAMO
1 1201 p
2 1205 p
3 1207 p
4 1214 p
5 1216 p
6 1217 p
7 1218 p
8 1219 p
9 1221 p
Run: AIMO
1 402 p
2 403 p
3 403 p | 22825 VASILIOS CT
49805 KINK MILE RD W
22266 HILLSOE CT
520 SOUTT ST
1004 STOKEBROOK OR
44524 WHITE PINE CIR E
44070 DEEP HOLLOW CIR
06
47725 BELLAGIO
20190 WESTVEW
2001 Equestion
18807 BAYBERRY
18807 BAYBERRY
10
2005 BELLAGIO DR
47503 BELLAGIO DR
47503 BELLAGIO DR
47503 BELLAGIO DR
47503 BELLAGIO DR
47503 BELLAGIO CT
48005 RAVELLO CT
47515 BELLAGIO DR
47503 BELLAGIO DR
47503 BELLAGIO DR
47503 BELLAGIO CT
21122 MAYBERY PARK DR
20120 BENT MALE W
20983 MAYBURY PARK DR
20120 BESTVEW DR
20150 MESTVEW DR
20150 MESTVEW DR
20150 WESTVEW DR
 |
| Run. KHLD 1 3.20 p 2 3.22 p 3 3.22 p 3 3.22 p 5 3.27 p 6 3.29 p 7 3.30 p Ran. KALP 1 7.35 a 2 7.36 a 3 7.37 a 4 7.39 a 5 7.41 a 6 7.42 a 7 7.44 a 7 7.44 a 8.00 PHILD 1 3.19 p 2 3.20 p 3 3.21 p 4 3.22 p 5 3.23 p 6 3.24 p 7 7.44 a 2 7.44 a 3 7.45 a Run PHILP 1 3.36 p 2 3.35 p 3 3.37 p 4 3.32 p 3 3.42 p
 | CS
White Pipes DR & BRAYDON CT
White Pipes DR & BRAYDON CT
White Pipes DR & BRAYDON CT
White Pipes DR & BERTRAM DR
VOLET LIVE BEALTER DR
IRVINE DR & VIOLET LN
IRVINE DR & VIOLET LN
IRVINE DR & MOORGATE ST
22200 ANNA MARIA CT
OS
White Pines DR & BRAYDON CT
White DR & VIOLET LN
IRVINE DR & WOLFT LN
IRVINE DR & SUDARTE ST
22320 ANNA MARIA CT
22
GLEWRLL DR & ELMSMERE DR
21168 STANSTEAD RD
GRASWERE RD & BATLEFORD LN
CHIGMIDDEN DR S & DUNSANY RD
GRASWERE RD & BATLEFORD LN
CHIGMIDDEN DR S & DUNSANY RD
GRASWERE RD & BATLEFORD LN
STANSTEAD RD & BLINSKARE DR
GLENHILL DR & ELMSWERE DR
3
MATERLAND DR & HILLSIDE DR
Park Piace DR & Park Piace CT
ROBERTS RD & Appletroak DR
2239 ROBERTS RD
49050 NINE MILE RD W
49500 NINE MILE RD W
49500 NINE MILE RD W
49200 NINE MILE RD W
 | 16 3 42 p 17 3 44 p 18 3 45 p 19 3 46 p 20 3 47 p 21 3 45 p 22 3 45 p 23 3 50 p 24 3 52 p 25 3 54 p 26 3 55 p Run. OMVP 1 7 20 a 2 7 21 a 3 7 25 a 6 7 27 a 7 7 28 a 8 7 30 a 9 7 33 a 10 7 34 a 11 7 35 a 12 7 43 a 13 7 43 a 14 7 35 a 15 7 40 a 16 7 42 a 17 7 43 a 18 7 44 a 19 7 45 a 21 7 45 a 22 7 51 a 23 7 51 a 24
 | MEADOWSROOK RD & HARBERT CT
SEVEN MILE RD & PERSON DR
STOKELEGN ST & SMOCK
OPPOLLD ST & FRY RD
OPPOLLD ST & FRY RD
OPPOLLD ST & MAXINUT ST
STOKELEGN ST & MARLYN ST
SEVEN MILE RD & NORTHRDGE DR
CARDENE WAY & NORTHRDGE DR
CARDENE WAY & NORTHRDGE DR
SEVEN MILE RD & CORLINA DR
SEVEN MILE RD & MORTHVILLE RL DR
ATM SE BOHT MILE W
FALLBROOK CT & WOOCREDE CT
WINTERGREEN CR & EIGHT MILE W
EIGHT MILE W & SPRING LN
DAVFELLE DR & CAMBRIDGE CT
SEVEN MILE RD & WADOS DE DR
WINDRIGE DR & WINDSOME DR
WINDRIGE DR & MADON RD
SEVEN MILE RD & WADOS RDE DR
SEVEN MILE RD & MEADON/BROOK RD
MEADOMBROOK RD & HABERT CT
SEVEN MILE RD & MEADON/BROOK RD
MEADOMBROOK RD & HABERT CT
SEVEN MILE RD & MEADON/BROOK RD
MEADOMBROOK RD & HABERT CT
SEVEN MILE RD & MAXVELL ST
STOKELEGN ST & MAXVELL ST
STOKELEGN ST & MAXVELL ST
STOKELEGN ST & MAXVELL ST
STOKELEGN ST & MAXVELL ST
SEVEN WILE RD & MAXDERDE DR
SEVEN WILE RD & MARDURY LDR
SEVEN WILE RD & MARDURY LDR
SEVEN WILE RD & MAXVELL ST
PARK UN & RAFERD RD & MAXDEN DR
SEVEN WILE RD & MAXVELL ST
PARK UN & RAFERD RD & MAXDEN DR
SEVEN WILE RD & MAXVELL ST
PARK UN & RAFERD RD & MAXTHENDR
MEATHERERED RD & MARDURY LDR
SEVEN WILE RD & MAXVELL ST
PARK UN & RAFERD RD & MAXVELL ST
PARK UN & RAFERD RD & MAXDEN DR
SEVEN WILE RD & MAXVELL ST
PARK UN & RAFERD RD & MAXTHENDR
MEATHERERED DR & APPLEBY LN
1732 CUASWOOD DR
VEATHERERED DR & APPLEBY LN
1732 CUASWOOD DR
VILAGE RUN R & DR & DONTRY KOULL DR
ADDY CIR & BENDEY WAY | 10 726 a 11 727 a 12 728 a 13 728 a 14 730 a 15 730 a 16 733 a 17 734 a 18 736 a Run. NMWO 1 316 p 2 317 p 3 318 p 5 320 p 6 321 p 7 334 p 7 742 a 3 742 a 4 743 a 5 744 a 6 742 a 7 747 a Run. OWMC 1 321 p 2 322 p 3 324 p 5 325 p 6 325 p 6 326 p 7 327 p 8 328 p 9 329 p 10 330 p
 | 16111 PARE VALLEY DR
CYTRESS POINT DR & JACK HAIS DR
16047 J.ptrz HAIS DR
CYTRESS POINT DR & JACK HAIS DR
16047 J.ptrz HAIS DR
CYTRESS POINT DR & JAUGUSTA CT
41114 CYTRESS POINT DR
BROADMOOR N & BROADMOOR CR S
BROADMOOR CR
BRANCH CR S A STONERVOOD CR
BRANCH CR S STONERVOOD CR
BRANCH CR S A STONERVOOD CR
BRANCH CR S A STONERVOOD CR
BRANCH CR S STONERVOOD | 12 7.44 a 13 7.45 a Run. CAME 1 4.01 p 2 4.02 p 3 4.04 p 4 4.05 p 4 4.05 p 4 4.05 p 6 4.07 p 7 4.09 p 8 112 p 9 4.13 p 10 6.14 p 11 4.16 p 12 4.16 p 13 4.17 p 14 4.18 p Run CAME 1 8.15 a 2 8.17 a 3 8.18 a 4 8.19 a 5 8.20 a 6 8.22 a 7 8.25 a 8 8.26 a 9 8.27 a 10 8.29 a 11 8.33 a Run J.MAUP 1 1159 a 2 1200 p 3 1202 p 4 1202 p </td <td>MURDENY WAY & MURDENY GT
MURDENY WAY & MURDENY GT
A9753 PARKSIDE DR
CASH ANNE MILE RO W
NNE MILE RO W & DHELSEA LN
CASHLEWCOD & MYSTIC FOREST
4486 CASHLEWCOD
20172 MYSTIC FOREST
WYSTIC FOREST & MULLENN CT
45620
COTTISFORD ST
COTTISFORD ST & COTTISFORD CT
4020 COTTISFORD ST
COTTISFORD ST & COTTISFORD CT
40361 COTTISFORD ST
COTTISFORD ST
CASHLEWCOD
04
CASHLEWCOD
05 T & COTTISFORD ST
COTTISFORD ST
COTTISFORD ST
CASHLEWCOD
20172 MYSTIC FOREST
40361 COTTISFORD ST
CASHLEWCOD
20172 MYSTIC FOREST
404
CASHLEWCOD
20172 MYSTIC FOREST
4051 COTTISFORD ST
CASHLEWCOD
20172 MYSTIC FOREST
40561 COTTISFORD ST
CASHLEWCOD
20172 MYSTIC FOREST
40501 COTTISFORD ST
CASHLEWCOD
20172 MYSTIC FOREST
40501 COTTISFORD ST
CASHLEWCOD
20172 MYSTIC FOREST
40501 COTTISFORD ST
COTTISFORD ST
COTTISF</td> <td>2 3.59 p
3 401 p
4 403 p
5 414 p
6 422 p
7 424 p
8 426 p
9 429 p
Fun. NAMO
1 1201 p
2 1205 p
3 1207 p
4 1214 p
5 1216 p
6 1217 p
7 1218 p
8 1219 p
9 1221 p
Run: A1MO
1 402 p
2 403 p
3 403 p
3 403 p
3 403 p
4 404 p
5 406 p
7 407 p
8 407 p
8 407 p
8 407 p
8 407 p
8 407 p
8 407 p
1 4 11 p
12 412 p
13 4.13 p
14 414 p
15 4 15 p
16 4 17 p
17 4 18 p
16 4 17 p
17 4 18 p
18 4.19 p
19 20 4 27 p
Run: A1MO 11
4 12 p
13 4.13 p
14 3.13 p
14 4.14 p
15 4.15 p
16 4.15 p
16 4.15 p
16 4.17 p
17 4.18 p
18 4.19 p
19 20 4.27 p
Run: A1MO 11
4.12 a
2.3 3.3 a
2.1 a
4.3 a
2.1 a
3.3 2.1 a
4.3 2.1 a
3.3 3.3 2.1 a
3.3 2.1 a
3.3 3.3 2.1 a
3.3 3.3 3.3 2.1 a
3.3 3.3 3.3 3.3 3.3 3.3 3.3 3.3 3.3 3.3</td> <td>222525 VASILIOS CT
49805 KINKE MILE RD W
22256 HULLSDE CT
520 SOUTT ST
17139 STONEBROOK DR
44524 WHITE PIWE CAR E
44070 DEEP HOLLDW CAR
06
47725 BELLAGIO
20430 WESTVIEW
21081 Equestion
49669 SEVEN MILE
18522 BAVBERRY
18841 KEATHER RIDGE
17919 CRESTBROOK
17477 MYSTIC VALLEY
10
22045 BECK RD
47530 BELLAGIO DR
47530 BELLAGIO DR
47530 BELLAGIO DR
47530 BELLAGIO CT
47530 BELLAGIO CT
47530 BELLAGIO CT
47530 BELLAGIO CT
21122 MAYBLRY PARK DR
20983 MAYBLRY PARK DR
20983 MAYBLRY PARK DR
20190 WESTVIEW DR
20102 WESTVIEW DR
20103 SPRJINGFIELD DR
816 SPRJINGFIELD DR
816 SPRJINGFIELD DR
816 SPRJINGFIELD DR
816 SPRJINGFIELD DR
816 SPRJINGFIELD DR
816 SPRJINGFIELD DR</td> | MURDENY WAY & MURDENY GT
MURDENY WAY & MURDENY GT
A9753 PARKSIDE DR
CASH ANNE MILE RO W
NNE MILE RO W & DHELSEA LN
CASHLEWCOD & MYSTIC FOREST
4486 CASHLEWCOD
20172 MYSTIC FOREST
WYSTIC FOREST & MULLENN CT
45620 COTTISFORD ST
COTTISFORD ST & COTTISFORD CT
4020 COTTISFORD ST
COTTISFORD ST & COTTISFORD CT
40361 COTTISFORD ST
COTTISFORD ST
CASHLEWCOD
04
CASHLEWCOD
05 T & COTTISFORD ST
COTTISFORD ST
COTTISFORD ST
CASHLEWCOD
20172 MYSTIC FOREST
40361 COTTISFORD ST
CASHLEWCOD
20172 MYSTIC FOREST
404
CASHLEWCOD
20172 MYSTIC FOREST
4051 COTTISFORD ST
CASHLEWCOD
20172 MYSTIC FOREST
40561 COTTISFORD ST
CASHLEWCOD
20172 MYSTIC FOREST
40501 COTTISFORD ST
CASHLEWCOD
20172 MYSTIC FOREST
40501 COTTISFORD ST
CASHLEWCOD
20172 MYSTIC FOREST
40501 COTTISFORD ST
COTTISFORD ST
COTTISF | 2 3.59 p
3 401 p
4 403 p
5 414 p
6 422 p
7 424 p
8 426 p
9 429 p
Fun. NAMO
1 1201 p
2 1205 p
3 1207 p
4 1214 p
5 1216 p
6 1217 p
7 1218 p
8 1219 p
9 1221 p
Run: A1MO
1 402 p
2 403 p
3 403 p
3 403 p
3 403 p
4 404 p
5 406 p
7 407 p
8 407 p
8 407 p
8 407 p
8 407 p
8 407 p
8 407 p
1 4 11 p
12 412 p
13 4.13 p
14 414 p
15 4 15 p
16 4 17 p
17 4 18 p
16 4 17 p
17 4 18 p
18 4.19 p
19 20 4 27 p
Run: A1MO 11
4 12 p
13 4.13 p
14 3.13 p
14 4.14 p
15 4.15 p
16 4.15 p
16 4.15 p
16 4.17 p
17 4.18 p
18 4.19 p
19 20 4.27 p
Run: A1MO 11
4.12 a
2.3 3.3 a
2.1 a
4.3 a
2.1 a
3.3 2.1 a
4.3 2.1 a
3.3 3.3 2.1 a
3.3 2.1 a
3.3 3.3 2.1 a
3.3 3.3 3.3 2.1 a
3.3 3.3 3.3 3.3 3.3 3.3 3.3 3.3 3.3 3.3 | 222525 VASILIOS CT
49805 KINKE MILE RD W
22256 HULLSDE CT
520 SOUTT ST
17139 STONEBROOK DR
44524 WHITE PIWE CAR E
44070 DEEP HOLLDW CAR
06
47725 BELLAGIO
20430 WESTVIEW
21081 Equestion
49669 SEVEN MILE
18522 BAVBERRY
18841 KEATHER RIDGE
17919 CRESTBROOK
17477 MYSTIC VALLEY
10
22045 BECK RD
47530 BELLAGIO DR
47530 BELLAGIO DR
47530 BELLAGIO DR
47530 BELLAGIO CT
47530 BELLAGIO CT
47530 BELLAGIO CT
47530 BELLAGIO CT
21122 MAYBLRY PARK DR
20983 MAYBLRY PARK DR
20983 MAYBLRY PARK DR
20190 WESTVIEW DR
20102 WESTVIEW DR
20103 SPRJINGFIELD DR
816 SPRJINGFIELD DR
816 SPRJINGFIELD DR
816 SPRJINGFIELD DR
816 SPRJINGFIELD DR
816 SPRJINGFIELD DR
816 SPRJINGFIELD DR |
| Run. KHLD 1 3.20 p 2 3.22 p 3 3.22 p 3 3.22 p 3 3.25 p 5 3.27 p 6 3.26 p 7 3.30 p Ran. KALP 1 7.35 a 2 7.36 a 3 7.37 a 4 7.39 a 5 7.41 a 6 7.42 a 7 7.44 a 8.un. PHILD 1 3.19 p 2 3.20 p 3 3.21 p 3 3.21 p 4 3.22 p 5 3.23 p 6 3.24 p 7 7.44 a 3 7.45 a Run. Rvit.D 1 3.36 p 2 3.35 p 3 3.42 p 8 3.42 p Run. Rvit.P <td>CS
White Pries DR & BRAYDON CT
White Pries DR & BRAYDON CT
White Pries DR & BRAYDON CT
White Pries DR & BRAYDON CT
BYINE DR & VOLET LN
IRVINE DR & VOLET LN
IRVINE DR & VOLET LN
IRVINE DR & MOORGATE ST
22200 ANNA MARIA CT
CS
White Pries DR & BRAYDON CT
White DR & VOLET LN
IRVINE DR & MOORGATE ST
22220 ANNA MARIA CT
42
GLEWRLL OR & ELMSMERE DR
ELMSMERE DR & ELMSMERE DR
21168 STANSTEAD RD
GRASWERE RD & BRAYDERORD LN
CHGWIDDEN DR & S & DUNSANY RD
GRASWERE RD & BATTLEFORD LN
CHGWIDDEN DR & B DUNSANY RD
GRASWERE RD & BATTLEFORD LN
STANSTEAD RD & S & DUNSANY RD
GRASWERE RD & BATTLEFORD LN
STANSTEAD RD & S & DUNSANY RD
GRASWERE RD & BATLEFORD LN
STANSTEAD RD & S & DUNSANY RD
GRASWERE RD & BATLEFORD LN
STANSTEAD RD & S & BUNSARE DR
GLENHILL DR & ELMSMERE DR
3
WATERLAND DR & MILERD W
49550 NINE MILE RD W
49550 NINE MI</td> <td>16 3 42 p 17 3 44 p 18 3 45 p 19 3 46 p 20 3 47 p 21 3 45 p 22 3 45 p 23 3 50 p 24 3 52 p 25 3 54 p 26 3 55 p 1 7 20 a 2 7 21 a 3 7 25 a 5 7 26 a 6 7 27 a 8 7 30 a 9 7 33 a 10 7 34 a 13 7 45 a 14 7 38 a 15 7 40 a 16 7 42 a 20 7 45 a 21 7 45 a 22 7 45 a 23 7 51 a 24 7 52 a 25 3 20 p 6 3 21 p 7 3 22 p 3 3 21 p 7 <t< td=""><td>MEADOWSROOK RD & HARBERT CT
SEVEN MILE RD & APERSON OR
STOKELEGN ST & SMOCK
OPPOLLO ST & FRY RD
OPPOLLO ST & FRY RD
OPPOLLO ST & MAXIVIN ST
STOKELEGN ST & MARLYN ST
SEVEN MILE RD & NORTHRDGE OR
CARDENE WAY & NORTHRDGE OR
CARDENE WAY & NORTHRDGE OR
CARDENE WAY & NORTHRDGE OR
SEVEN MILE RD & CORLINA DR
SEVEN MILE RD & MOORHDGE CT
GRSWOLD ST & MORTHVILLE RL DR
EIGHT MILE W & SPRING LN
DAVFELLE DR & CAMBRIDGE CT
39725 GOLFVEW DR
WINDRIGE DR & SYRING LN
DAVFELLE DR & CAMBRIDGE CT
SEVEN MILE RD & WINDSOME DR
WINDRIGE DR & FOWAY CT
SEVEN MILE RD & WINDSOME DR
WINDRIGE DR & FOWAY CT
SEVEN MILE RD & MAXOR DGE DR
SEVEN MILE RD & MAXOR DCE DR
SEVEN MILE RD & MAXWELL ST
STOKELEGN ST & MAXWELL ST
STOKELEGN ST & MAXWELL ST
STOKELEGN ST & MAXWELL ST
PARK UNE RD & MAXWELL ST
PARK UN & BORLEY WAY
17005 AXP, O'R
17276 AXP</td><td>10 726 a 11 727 a 12 728 a 13 728 a 14 730 a 15 730 a 16 733 a 17 734 a 18 736 a R.n. NMWD 1 316 p 2 317 p 3 318 p 4 3.18 p 5 320 p 6 321 p 7 3.34 p 7 7.43 a 5 7.42 a 7 7.43 a 5 7.42 a 7 7.47 a R.n. OWM20 1 321 p 2 322 p 3 328 p 9 329 p 1 330 p</td><td>16111 PAE VALLEY DR
CYTRESS POINT DR & JOCK HIL RD
CYTRESS POINT DR & JACK HIS DR
15047 J.ptrz HAIS DR
CYTRESS POINT DR & JACUSTA CT
4111 C CYTRESS POINT DR
BROADMOOR N & BROADMOOR CR S
BROADMOOR N & BROADMOOR CR S
40231 COACHVOOD CR
874 COACHVOOD CR
874 COACHVOOD CR
874 COACHVOOD CR
40733 NORTHYLLE TR
40470 NORTHYLLE TR
500 CLACHVOOD CR
40534 COACHVOOD CR
40534 COACHVOOD CR
40534 COACHWOOD CR
405350 STOKENOOD CR
MANOR WOOD CR & CALMENONT CR E
CLARMONT CR W & STOKENDGE CT
18212 PARKSHORE CR
9ARCSHORE DR & STOKENDGE DR
46519 CALMINTON DR
4225
18766 GRAND VISTA</td><td>12 7.44 a 13 7.45 a AMERMAN R.n. CAME 1 4.01 p 2 4.02 p 3 4.04 p 4 4.05 p 6 4.07 p 7 4.09 p 8 4.12 p 9 4.13 p 10 4.16 p 13 4.17 p 14 4.18 p Run CAME 1 8.15 a 2 8.17 a 3 8.18 a 4 8.19 a 5 8.20 a 6 8.22 a 7 8.25 a 8 8.26 a 9 8.27 a 10 8.13 a 13 8.33 a 11 8.29 a 12 8.31 a 13 8.33 a Pun 11.59 a 2 12.00 p 3 12.02 p 4 12.03 p</td><td>MURDENY WAY & MURDENY GT
MURDENY WAY & RODGEWOOD CT
49753 PARKSIDE DR
ELEMENTARY
04
43643 NINE MILE RD W
NNE MILE RO W & DHELSEA LN
CASTLEWOOD & MYSTIC FOREST
44480 CASTLEWOOD SI
20172 MYSTIC FOREST
10751C FOREST & MICLENN CT
43628 COTTISFORD ST
COTTISFORD ST & COTTISFORD CT
44213 WYNGATE DR
43651 COTTISFORD ST
COTTISFORD ST & COTTISFORD CT
44268 XENLE MILE RD W
CASTLEWOOD & MYSTIC FOREST
43461 COTTISFORD ST
COTTISFORD ST
COTTISFORD ST
4064 XENE MILE RD W
CASTLEWOOD & MYSTIC FOREST
43461 COTTISFORD ST
COTTISFORD ST
4064 XENE MILE RD W
CASTLEWOOD ST
4064 XENE MILE RD W
CASTLEWOOD ST
40751 COTTISFORD ST</td><td>2 3.59 p
3 401 p
4 403 p
5 414 p
6 422 p
7 424 p
8 426 p
9 429 p
Fun. NAMO
1 1201 p
2 1205 p
3 1207 p
4 1214 p
5 1216 p
6 1217 p
7 1218 p
8 1219 p
9 1221 p
Run: A1MO
1 402 p
2 403 p
3 403 p
4 404 p
5 405 p
5 405 p
7 407 p
8 407 p
8 407 p
9 409 p
10 410 p
11 411 p
12 412 p
13 4.13 p
14 414 p
15 415 p
16 417 p
17 418 p
18 4.19 p
19 20 427 p
Run: A1MO 11
8 407 p
9 409 p
10 4.10 p
11 4.11 p
12 412 p
13 4.13 p
14 414 p
15 4.15 p
16 4.17 p
17 4.18 p
18 4.19 p
19 20 427 p
Run: A1MO 11
8 4.19 p
10 4.10 p
11 8.12 a
2 8.13 a
3 8.21 a
4 8.21 a
5 8.22 a
6 8.22 a
7 8.24 a</td><td>22252 VASILIOS CT
49805 KINKE MILE RD W
2226 HILLSOE CT
2226 HILLSOE CT
18043 STONÉBROOK DR
44524 WHITE PINE CAR E
44070 DEEP HOLLOW CAR
06
47725 BELLAGIO
20490 WESTVIEW
20081 EQUESTIONEW
20190 WESTVIEW
20191 EQUESTIONEW
20190 WESTVIEW
10
20450 WESTVIEW
11887 BAYBERRY
18887 BAYBERRY
190
2005 BELLAGIO DR
21525 BECX RD
21525 BECX RD
20100 EGHT MELE W
20456 WESTVIEW DR
20100 WESTVIEW DR
20103 SPRINGFIELD DR
816 SPRINGFIELD SR
816 SPRINGFIELD SR</td></t<></td> | CS
White Pries DR & BRAYDON CT
White Pries DR & BRAYDON CT
White Pries DR & BRAYDON CT
White Pries DR & BRAYDON CT
BYINE DR & VOLET LN
IRVINE DR & VOLET LN
IRVINE DR & VOLET LN
IRVINE DR & MOORGATE ST
22200 ANNA MARIA CT
CS
White Pries DR & BRAYDON CT
White DR & VOLET LN
IRVINE DR & MOORGATE ST
22220 ANNA MARIA CT
42
GLEWRLL OR & ELMSMERE DR
ELMSMERE DR & ELMSMERE DR
21168 STANSTEAD RD
GRASWERE RD & BRAYDERORD LN
CHGWIDDEN DR & S & DUNSANY RD
GRASWERE RD & BATTLEFORD LN
CHGWIDDEN DR & B DUNSANY RD
GRASWERE RD & BATTLEFORD LN
STANSTEAD RD & S & DUNSANY RD
GRASWERE RD & BATTLEFORD LN
STANSTEAD RD & S & DUNSANY RD
GRASWERE RD & BATLEFORD LN
STANSTEAD RD & S & DUNSANY RD
GRASWERE RD & BATLEFORD LN
STANSTEAD RD & S & BUNSARE DR
GLENHILL DR & ELMSMERE DR
3
WATERLAND DR & MILERD W
49550 NINE MILE RD W
49550 NINE MI | 16 3 42 p 17 3 44 p 18 3 45 p 19 3 46 p 20 3 47 p 21 3 45 p 22 3 45 p 23 3 50 p 24 3 52 p 25 3 54 p 26 3 55 p 1 7 20 a 2 7 21 a 3 7 25 a 5 7 26 a 6 7 27 a 8 7 30 a 9 7 33 a 10 7 34 a 13 7 45 a 14 7 38 a 15 7 40 a 16 7 42 a 20 7 45 a 21 7 45 a 22 7 45 a 23 7 51 a 24 7 52 a 25 3 20 p 6 3 21 p 7 3 22 p 3 3 21 p 7 <t< td=""><td>MEADOWSROOK RD & HARBERT CT
SEVEN MILE RD & APERSON OR
STOKELEGN ST & SMOCK
OPPOLLO ST & FRY RD
OPPOLLO ST & FRY RD
OPPOLLO ST & MAXIVIN ST
STOKELEGN ST & MARLYN ST
SEVEN MILE RD & NORTHRDGE OR
CARDENE WAY & NORTHRDGE OR
CARDENE WAY & NORTHRDGE OR
CARDENE WAY & NORTHRDGE OR
SEVEN MILE RD & CORLINA DR
SEVEN MILE RD & MOORHDGE CT
GRSWOLD ST & MORTHVILLE RL DR
EIGHT MILE W & SPRING LN
DAVFELLE DR & CAMBRIDGE CT
39725 GOLFVEW DR
WINDRIGE DR & SYRING LN
DAVFELLE DR & CAMBRIDGE CT
SEVEN MILE RD & WINDSOME DR
WINDRIGE DR & FOWAY CT
SEVEN MILE RD & WINDSOME DR
WINDRIGE DR & FOWAY CT
SEVEN MILE RD & MAXOR DGE DR
SEVEN MILE RD & MAXOR DCE DR
SEVEN MILE RD & MAXWELL ST
STOKELEGN ST & MAXWELL ST
STOKELEGN ST & MAXWELL ST
STOKELEGN ST & MAXWELL ST
PARK UNE RD & MAXWELL ST
PARK UN & BORLEY WAY
17005 AXP, O'R
17276 AXP</td><td>10 726 a 11 727 a 12 728 a 13 728 a 14 730 a 15 730 a 16 733 a 17 734 a 18 736 a R.n. NMWD 1 316 p 2 317 p 3 318 p 4 3.18 p 5 320 p 6 321 p 7 3.34 p 7 7.43 a 5 7.42 a 7 7.43 a 5 7.42 a 7 7.47 a R.n. OWM20 1 321 p 2 322 p 3 328 p 9 329 p 1 330 p</td><td>16111 PAE VALLEY DR
CYTRESS POINT DR & JOCK HIL RD
CYTRESS POINT DR & JACK HIS DR
15047 J.ptrz HAIS DR
CYTRESS POINT DR & JACUSTA CT
4111 C CYTRESS POINT DR
BROADMOOR N & BROADMOOR CR S
BROADMOOR N & BROADMOOR CR S
40231 COACHVOOD CR
874 COACHVOOD CR
874 COACHVOOD CR
874 COACHVOOD CR
40733 NORTHYLLE TR
40470 NORTHYLLE TR
500 CLACHVOOD CR
40534 COACHVOOD CR
40534 COACHVOOD CR
40534 COACHWOOD CR
405350 STOKENOOD CR
MANOR WOOD CR & CALMENONT CR E
CLARMONT CR W & STOKENDGE CT
18212 PARKSHORE CR
9ARCSHORE DR & STOKENDGE DR
46519 CALMINTON DR
4225
18766 GRAND VISTA</td><td>12 7.44 a 13 7.45 a AMERMAN R.n. CAME 1 4.01 p 2 4.02 p 3 4.04 p 4 4.05 p 6 4.07 p 7 4.09 p 8 4.12 p 9 4.13 p 10 4.16 p 13 4.17 p 14 4.18 p Run CAME 1 8.15 a 2 8.17 a 3 8.18 a 4 8.19 a 5 8.20 a 6 8.22 a 7 8.25 a 8 8.26 a 9 8.27 a 10 8.13 a 13 8.33 a 11 8.29 a 12 8.31 a 13 8.33 a Pun 11.59 a 2 12.00 p 3 12.02 p 4 12.03 p</td><td>MURDENY WAY & MURDENY GT
MURDENY WAY & RODGEWOOD CT
49753 PARKSIDE DR
ELEMENTARY
04
43643 NINE MILE RD W
NNE MILE RO W & DHELSEA LN
CASTLEWOOD & MYSTIC FOREST
44480 CASTLEWOOD SI
20172 MYSTIC FOREST
10751C FOREST & MICLENN CT
43628 COTTISFORD ST
COTTISFORD ST & COTTISFORD CT
44213 WYNGATE DR
43651 COTTISFORD ST
COTTISFORD ST & COTTISFORD CT
44268 XENLE MILE RD W
CASTLEWOOD & MYSTIC FOREST
43461 COTTISFORD ST
COTTISFORD ST
COTTISFORD ST
4064 XENE MILE RD W
CASTLEWOOD & MYSTIC FOREST
43461 COTTISFORD ST
COTTISFORD ST
4064 XENE MILE RD W
CASTLEWOOD ST
4064 XENE MILE RD W
CASTLEWOOD ST
40751 COTTISFORD ST</td><td>2 3.59 p
3 401 p
4 403 p
5 414 p
6 422 p
7 424 p
8 426 p
9 429 p
Fun. NAMO
1 1201 p
2 1205 p
3 1207 p
4 1214 p
5 1216 p
6 1217 p
7 1218 p
8 1219 p
9 1221 p
Run: A1MO
1 402 p
2 403 p
3 403 p
4 404 p
5 405 p
5 405 p
7 407 p
8 407 p
8 407 p
9 409 p
10 410 p
11 411 p
12 412 p
13 4.13 p
14 414 p
15 415 p
16 417 p
17 418 p
18 4.19 p
19 20 427 p
Run: A1MO 11
8 407 p
9 409 p
10 4.10 p
11 4.11 p
12 412 p
13 4.13 p
14 414 p
15 4.15 p
16 4.17 p
17 4.18 p
18 4.19 p
19 20 427 p
Run: A1MO 11
8 4.19 p
10 4.10 p
11 8.12 a
2 8.13 a
3 8.21 a
4 8.21 a
5 8.22 a
6 8.22 a
7 8.24 a</td><td>22252 VASILIOS CT
49805 KINKE MILE RD W
2226 HILLSOE CT
2226 HILLSOE CT
18043 STONÉBROOK DR
44524 WHITE PINE CAR E
44070 DEEP HOLLOW CAR
06
47725 BELLAGIO
20490 WESTVIEW
20081 EQUESTIONEW
20190 WESTVIEW
20191 EQUESTIONEW
20190 WESTVIEW
10
20450 WESTVIEW
11887 BAYBERRY
18887 BAYBERRY
190
2005 BELLAGIO DR
21525 BECX RD
21525 BECX RD
20100 EGHT MELE W
20456 WESTVIEW DR
20100 WESTVIEW DR
20103 SPRINGFIELD DR
816 SPRINGFIELD SR
816 SPRINGFIELD SR</td></t<> | MEADOWSROOK RD & HARBERT CT
SEVEN MILE RD & APERSON OR
STOKELEGN ST & SMOCK
OPPOLLO ST & FRY RD
OPPOLLO ST & FRY RD
OPPOLLO ST & MAXIVIN ST
STOKELEGN ST & MARLYN ST
SEVEN MILE RD & NORTHRDGE OR
CARDENE WAY & NORTHRDGE OR
CARDENE WAY & NORTHRDGE OR
CARDENE WAY & NORTHRDGE OR
SEVEN MILE RD & CORLINA DR
SEVEN MILE RD & MOORHDGE CT
GRSWOLD ST & MORTHVILLE RL DR
EIGHT MILE W & SPRING LN
DAVFELLE DR & CAMBRIDGE CT
39725 GOLFVEW DR
WINDRIGE DR & SYRING LN
DAVFELLE DR & CAMBRIDGE CT
SEVEN MILE RD & WINDSOME DR
WINDRIGE DR & FOWAY CT
SEVEN MILE RD & WINDSOME DR
WINDRIGE DR & FOWAY CT
SEVEN MILE RD & MAXOR DGE DR
SEVEN MILE RD & MAXOR DCE DR
SEVEN MILE RD & MAXWELL ST
STOKELEGN ST & MAXWELL ST
STOKELEGN ST & MAXWELL ST
STOKELEGN ST & MAXWELL ST
PARK UNE RD & MAXWELL ST
PARK UN & BORLEY WAY
17005 AXP, O'R
17276 AXP | 10 726 a 11 727 a 12 728 a 13 728 a 14 730 a 15 730 a 16 733 a 17 734 a 18 736 a R.n. NMWD 1 316 p 2 317 p 3 318 p 4 3.18 p 5 320 p 6 321 p 7 3.34 p 7 7.43 a 5 7.42 a 7 7.43 a 5 7.42 a 7 7.47 a R.n. OWM20 1 321 p 2 322 p 3 328 p 9 329 p 1 330 p | 16111 PAE VALLEY DR
CYTRESS POINT DR & JOCK HIL RD
CYTRESS POINT DR & JACK HIS DR
15047 J.ptrz HAIS DR
CYTRESS POINT DR & JACUSTA CT
4111 C CYTRESS POINT DR
BROADMOOR N & BROADMOOR CR S
BROADMOOR N & BROADMOOR CR S
40231 COACHVOOD CR
874 COACHVOOD CR
874 COACHVOOD CR
874 COACHVOOD CR
40733 NORTHYLLE TR
40470 NORTHYLLE TR
500 CLACHVOOD CR
40534 COACHVOOD CR
40534 COACHVOOD CR
40534 COACHWOOD CR
405350 STOKENOOD CR
MANOR WOOD CR & CALMENONT CR E
CLARMONT CR W & STOKENDGE CT
18212 PARKSHORE CR
9ARCSHORE DR & STOKENDGE DR
46519 CALMINTON DR
4225
18766 GRAND VISTA | 12 7.44 a 13 7.45 a AMERMAN R.n. CAME 1 4.01 p 2 4.02 p 3 4.04 p 4 4.05 p 6 4.07 p 7 4.09 p 8 4.12 p 9 4.13 p 10 4.16 p 13 4.17 p 14 4.18 p Run CAME 1 8.15 a 2 8.17 a 3 8.18 a 4 8.19 a 5 8.20 a 6 8.22 a 7 8.25 a 8 8.26 a 9 8.27 a 10 8.13 a 13 8.33 a 11 8.29 a 12 8.31 a 13 8.33 a Pun 11.59 a 2 12.00 p 3 12.02 p 4 12.03 p | MURDENY WAY & MURDENY GT
MURDENY WAY & RODGEWOOD CT
49753 PARKSIDE DR
ELEMENTARY
04
43643 NINE MILE RD W
NNE MILE RO W & DHELSEA LN
CASTLEWOOD & MYSTIC FOREST
44480 CASTLEWOOD SI
20172 MYSTIC FOREST
10751C FOREST & MICLENN CT
43628 COTTISFORD ST
COTTISFORD ST & COTTISFORD CT
44213 WYNGATE DR
43651 COTTISFORD ST
COTTISFORD ST & COTTISFORD CT
44268 XENLE MILE RD W
CASTLEWOOD & MYSTIC FOREST
43461 COTTISFORD ST
COTTISFORD ST
COTTISFORD ST
4064 XENE MILE RD W
CASTLEWOOD & MYSTIC FOREST
43461 COTTISFORD ST
COTTISFORD ST
4064 XENE MILE RD W
CASTLEWOOD ST
4064 XENE MILE RD W
CASTLEWOOD ST
40751 COTTISFORD ST | 2 3.59 p
3 401 p
4 403 p
5 414 p
6 422 p
7 424 p
8 426 p
9 429 p
Fun. NAMO
1 1201 p
2 1205 p
3 1207 p
4 1214 p
5 1216 p
6 1217 p
7 1218 p
8 1219 p
9 1221 p
Run: A1MO
1 402 p
2 403 p
3 403 p
4 404 p
5 405 p
5 405 p
7 407 p
8 407 p
8 407 p
9 409 p
10 410 p
11 411 p
12 412 p
13 4.13 p
14 414 p
15 415 p
16 417 p
17 418 p
18 4.19 p
19 20 427 p
Run: A1MO 11
8 407 p
9 409 p
10 4.10 p
11 4.11 p
12 412 p
13 4.13 p
14 414 p
15 4.15 p
16 4.17 p
17 4.18 p
18 4.19 p
19 20 427 p
Run: A1MO 11
8 4.19 p
10 4.10 p
11 8.12 a
2 8.13 a
3 8.21 a
4 8.21 a
5 8.22 a
6 8.22 a
7 8.24 a | 22252 VASILIOS CT
49805 KINKE MILE RD W
2226 HILLSOE CT
2226 HILLSOE CT
18043 STONÉBROOK DR
44524 WHITE PINE CAR E
44070 DEEP HOLLOW CAR
06
47725 BELLAGIO
20490 WESTVIEW
20081 EQUESTIONEW
20190 WESTVIEW
20191 EQUESTIONEW
20190 WESTVIEW
10
20450 WESTVIEW
11887 BAYBERRY
18887 BAYBERRY
190
2005 BELLAGIO DR
21525 BECX RD
21525 BECX RD
20100 EGHT MELE W
20456 WESTVIEW DR
20100 WESTVIEW DR
20103 SPRINGFIELD DR
816 SPRINGFIELD SR
816 SPRINGFIELD SR |
| Bun. KHLD 1 3.20 p 2 3.22 p 3 3.22 p 3 3.22 p 3 3.22 p 5 3.27 p 6 3.24 p 7 3.30 p Run. K-4LP 1 7.35 a 2 7.36 a 3 7.37 a 4 7.39 a 4 7.39 a 5 7.41 a 6 7.42 a 7 7.44 a Run. PHILD 1 3.19 p 6 3.24 p 7 3.31 p Run. PHILP 1 7.37 a 2 7.44 a 3 7.45 a 4 7.47 a 5 3.35 p 2 3.36 p 2 3.35 p 3 3.42 p 8 3.42 p 8 3.42 p
 | CS
White Press DR & BRAYDON CT
White Press DR & BRAYDON CT
White Press DR & BRAYDON CT
White Press DR & BRAYDON CT
RYINE DR & VIOLET LN
IRVINE DR & VIOLET LN
IRVINE DR & MOORGATE ST
22220 ANNA MARIA CT
OS
White Prines DR & BRAYDON CT
White Prines DR & BRAYDON CT
42
42
45696 Waterstone Este CR
42
43
WATERLAND DR & HILLSIDE DR
Park Place DR & Park Place CT
ROBERTS RD & Applebrooke DR
22039 ROBERTS RD
43
43
43
43
43
45600 NINE MILE RD W
45500 NINE MI | 16 3 42 p 17 3 44 p 18 3 45 p 19 3 46 p 20 3 47 p 21 3 45 p 23 3 50 p 24 3 52 p 25 3 54 p 26 3 55 p 26 3 55 p 27 7 20 a 2 7 21 a 3 7 225 a 5 7 26 a 6 7 27 a 7 7 28 a 8 7 30 a 9 7 33 a 10 7 34 a 13 7 37 a 14 7 35 a 15 7 40 a 15 7 40 a 16 7 42 a 17 7 45 a 20 7 45 a 21 7 45 a 22 7 49 a 23 7 51 a 24 7 52 a
 5 3 20 p 6
 | MEADOWSROOK RD & HARBERT CT
SEVEN MILE RD & RERSON OR
STOKELEGH ST & SMOCK
OPPOLLO ST & FRY RD
OPPOLLO ST & FRY RD
OPPOLLO ST & MARLYN ST
STONELEIGH ST & MARLYN ST
SEVEN MILE RD & NORTHRDGE DR
SEVEN MILE RD & NORTHRDGE DR
SEVEN MILE RD & NORTHRDGE DR
SEVEN MILE RD & CORLINA DR
SEVEN MILE RD & MORTHVILLE PL DR
41849 EIGHT MILE W
FALLBROCK CT & WOOCREDEK BLVD
WOOCCREEK BLVD & WOOCREDE CT
WINTERGREEN CR & EIGHT MILE W
EIGHT MILE W & SORTHVILE PL DR
41849 EIGHT MILE W
SAUGROCK CT & WOOCREDE CT
WINTERGREEN CR & EIGHT MILE W
EIGHT MILE RD & CAMBRIDGE CT
33723 GOLFAEW OR
WINDRIDGE DR & WINDSOME DR
WINDRIDGE DR & WINDSOME DR
WINDRIDGE DR & WINDSOME DR
SEVEN MILE RD & WANDR DGE DR
SEVEN MILE RD & MARDENT CT
SEVEN MILE RD & MARDENT CT
SEVEN MILE RD & MARDENT CT
SEVEN MILE RD & MARDEN DR
STONELEIGH ST & MARLYN ST
SEVEN MILE RD & MARDENT CT
SEVEN MILE RD & MARDENT RD
OPPOLLD ST & MARVELL ST
PARK LN & FARDERA DR
MICHTRISFERD DR & KANCHTSFORD RD
WEATHERFIELD DR & MARDENT KNOLL DR
MICHTRISFERD DR & KANCHTSFORD RD
WEATHERFIELD DR & KANCHTSFORD RD | 10 726 a 11 727 a 12 728 a 13 728 a 14 730 a 16 733 a 17 734 a 18 736 a 19 734 a 18 736 a 10 733 a 17 734 a 18 736 a 10 316 p 2 317 p 3 318 p 4 318 p 5 320 p 6 321 p 7 334 p 1 737 a 2 742 a 3 742 a 4 743 a 5 744 a 6 745 a 3 322 p 3 323 p 1 332 p 1 330 p 12 331 p 13 322 p 1 330 p
 | 16111 PAE VALLEY DR
CYTRESS POINT DR & COG HELL RD
CYTRESS POINT DR & ALQUER HIS DR
15047 J.ptrz HAS DR
CYTRESS POINT DR & AUGUSTA CT
41114 CYTRESS POINT DR
BROADMOOR N & BROADMOOR CIR S
BROADMOOR BLVD & BROADMOOR CIR S
43523 Preshwick CIR
30
DELTA DR & E MORTHAULE TR
E MORTHAULE TR & MEADOW TR
40783 NORTHAULE TR
FARRELD CT & COACAWOOD CIR
874 CENTER ST N
30
43560 SOX MALE RD
DELTA DR & E MORTHAULE TR
FARRELD CT & COACAWOOD CIR
874 CENTER ST N
30
43560 SOX MALE RD
DELTA DR & E MORTHAULE TR
FARRELD CT & COACAWOOD CIR
874 CENTER ST N
30
43560 SOX MALE RD
DELTA DR & E MORTHAULE TR
FARRELD CT & COACAWOOD CIR
40233 NORTHAULE TR
FARRELD CT & COACAWOOD CIR
40234 COACHWOOD CIR
40235 COACHWOOD CIR
40234 COACHWOOD CIR
40235 DINGRUMPTON CI E
18130 RUSCE RD
18130 RUSC | 12 7.44 a 13 7.45 a Run: CAME 1 4.01 p 2 4.02 p 3 4.04 p 4 4.05 p 5 4.06 p 6 4.07 p 7 4.09 p 8 4.12 p 9 4.13 p 10 6.14 p 11 4.16 p 12 4.16 p 13 4.17 p 14 4.18 p Run: CAME 1 8.15 a 2 8.17 a 3 8.18 a 4 8.19 a 5 8.20 a 6 8.22 a 7 8.25 a 8 8.26 a 9 8.27 a 10 8.29 a 11 8.33 a Run: XXMP 1 12.03 p 2 12.04 p 2 12.05 p 3 12.05 p 3 12.05 p
 | MURDENY WAY & MURDENY GT
MURDENY WAY & MURDENY GT
A9753 PARKSIDE DR
CASH ANNE MILE RO W
NNE MILE RO W & DHELSEA LN
CASHLEWCOD & MYSTIC FOREST
4486 LOSTIC FOREST
2220 MYSTIC FOREST
WYSTIC FOREST & MOLEAN CT
45621 OUTISFORD ST
COTTISFORD ST & COTTISFORD CT
4050 LOTTISFORD ST
COTTISFORD ST & COTTISFORD CT
4050 LOTTISFORD ST
CASHLEWCOD
04
4050 MINE MILE RD W
CASTLEWCOD
05 T & COTTISFORD ST
COTTISFORD ST & COTTISFORD CT
4050 LOTTISFORD ST
CASHLEWCOD
04
CASTLEWCOD
05 T & COTTISFORD ST
CASHLEWCOD
05 T & COTTISFORD ST
CASHLEWCOD
05 T & COTTISFORD ST
CASHLEWCOD
05 T & COTTISFORD ST
CASHLEWCOD
21 72 MYSTIC FOREST
4050 LOTTISFORD ST
CASHLEWCOD
21 72 MYSTIC FOREST
2220 MYSTIC FOREST
4050 LOTTISFORD ST
CASHLEWCOD
21 72 MYSTIC FOREST
4050 LOTTISFORD ST
CASHLEWCOD
21 72 MYSTIC FOREST
4050 LOTTISFORD ST
COTTISFORD ST
COT | 2 3.59 p
3 401 p
4 403 p
5 414 p
6 422 p
7 424 p
8 426 p
9 429 p
Fun. NAMO
1 1201 p
2 1205 p
3 1207 p
4 1214 p
5 1216 p
6 1217 p
7 1218 p
8 1229 p
9 1221 p
Rar: A1MO
1 402 p
2 403 p
3 403 p
4 404 p
5 405 p
6 406 p
7 407 p
9 409 p
10 410 p
8 407 p
9 409 p
10 410 p
1 411 p
12 412 p
13 413 p
14 414 p
15 415 p
16 417 p
17 418 p
18 407 p
9 409 p
10 410 p
2 1205 p
2 402 p
2 403 p
3 403 p
4 404 p
2 403 p
3 403 p
4 404 p
1 410 p
1 411 p
12 412 p
13 413 p
14 414 p
15 415 p
16 417 p
17 418 p
18 415 p
16 417 p
17 418 p
18 419 p
19 420 p
20 427 p
Run: A1MOR 10
1 8.12 a
3 821 a
4 821 a
5 822 a
6 822 a | 22252 VASLIOS CT
49805 KINKE MILE RD W
22266 HULSOBE CT
520 SOUTT ST
17139 STONÉBROOK OR
44524 WHITE PINE CIR E
44070 DEEP HOLLOW CIR
06
47755 BELLAGIO
20430 WESTVIEW
21081 Equestion
49969 SEVEN MILE
19852 BAVBERRY
18837 BAVBERRY
18837 BAVBERRY
18837 BAVBERRY
18341 HEATHER RIDGE
17919 CRESTBROOK
17477 MYSTIC VALLEY
10
2045 BECK RD
47503 BELLAGIO DR
47503 BELLAGIO DR
47503 BELLAGIO DR
47503 BELLAGIO
CT
42005 RAVELLO CT
42005 RAVELLO CT
42015 RAVELLO CT
21102 MAYBURY PARK DR
20458 WESTVIEW DR
20150 MESTVIEW DR
20150 MESTVIEW DR
20150 MESTVIEW DR
20150 SERIVERING RELD CT
1003 SPRINGFIELD DR
816 SFRINGFIELD DR
2165 BECK RD
2103 SPRINGFIELD DR
20150 SERIVEW DR
20150 MESTVIEW DR
20150 MESTVIEW DR
20150 SERIVER DR
20150 SERIVER DR
20150 MESTVIEW DR
20150 SERIVER DR
20150 MESTVIEW DR
20150 SERIVER DR
20150 S |
| Run. HHLD 1 320 p 2 322 p 3 322 p 3 322 p 3 322 p 5 327 p 6 328 p 7 330 p Ran. KALP 1 735 a 2 736 a 3 7.37 a 4 7.39 a 5 7.41 a 6 7.42 a 7 7.44 a 8.m. PHILD 1 3.19 p 2 3.20 p 3 3.21 p 4 3.22 p 5 3.23 p 6 3.24 p 7 7.44 a 2 7.44 a 3 7.45 a Run RvittD 1 3.36 p 2 3.338 p 3 3.42 p 8 3.42 p <trtd>8 <trtd>7 <trtd< td=""><td>CS
White Pries DR & BRAYDON CT
White Pries DR & BRAYDON CT
White Pries DR & BRAYDON CT
White Pries DR & BRAYDON CT
DEVRON CT & FUALER DR
IRVINE DR & VIOLET LN
IRVINE DR & VIOLET LN
IRVINE DR & BOARD A BERTRAM DR
VOLET LN & BERTRAM DR
VOLET LN & BERTRAM DR
DEVRON CT & FUALER DR
IRVINE DR & MOORGATE ST
22320 ANNA MARIA CT
CS
GLEWRLL DR & ELMSMERE DR
IRVINE DR & MOORGATE ST
22320 ANNA MARIA CT
42
GLEWRL DR & ELMSMERE DR
ELMSMERE DR & SUBARER DR
21168 STANSTEAD RD
GRASWERE RD & BATTLEFORD LN
CHIGWIDDEN DR S & DUNSANY RD
49595 Waterstone Este CR
42
49995 Waterstone Este CR
42
49995 Waterstone Este CR
42
40
40
40
40
40
40
40
40
40
40</td><td>16 3 42 p 17 3 44 p 18 3 45 p 19 3 46 p 20 3 47 p 21 3 45 p 22 3 45 p 23 3 50 p 24 3 52 p 25 3 54 p 26 3 55 p 26 3 55 p 27 7 23 a 3 7 23 a 4 7 25 a 5 7 26 a 6 7 27 a 7 7 28 a 8 7 30 a 9 7 33 a 10 7 34 a 13 7 35 a 14 7 38 a 15 7 40 a 16 7 42 a 17 7 43 a 18 7 44 a 19 7 45 a 21 7 45 a 22 7 51 a 23 3 15 p 2 3 20 p 6</td><td>MEADOWSROOK RD & HARBERT CT
SEVEN MILE RD & A PLERSON DR
STOKELEGH ST & SMOCK
OPPOLLD ST & FRY RD
OPPOLLD ST & FRY RD
OPPOLLD ST & MAXINUT ST
STOKELEGH ST & MARLYN ST
SEVEN MILE RD & NORTHRDGE DR
CARDENE WAY & NORTHRDGE DR
SEVEN MILE RD & NORTHRDGE DR
SEVEN MILE RD & CORLINA DR
SEVEN MILE RD & MORTHVILLE PL DR
41849 EGHT MILE W
EIGHT MILE W & SPRING LN
DAVEELE DR & CAMBRIDGE CT
3728 GOLYAEW DR
WINDRIDGE DR & WINDSOME DR
WINDRIDGE DR & MINDSOME DR
SEVEN MILE RD & MEADOWSROOK RD
MEADOWSROOK RD & HABERT CT
SEVEN MILE RD & MARDOWSROOK RD
MEADOWSROOK RD & HABERT CT
SEVEN MILE RD & MEADOWSROOK RD
MEADOWSROOK RD & HABERT CT
SEVEN MILE RD & MEADOWSROOK RD
MEADOWSROOK RD & HABERT CT
SEVEN MILE RD & NORTHRIDGE DR
CARDENE WAY IN RO DA MAXWELL ST
PARK LIN & RAM</td><td>10 726a 11 727a 12 728a 13 728a 14 730a 15 730a 16 733a 17 734a 18 736a Run. NMWD 1 316p 2 317p 3 318p 4 318p 5 320p 6 321p 7 334p 7 743a 5 742a 6 743a 7 747a Run. OMMEP 1 321p 2 322p 3 323p 1 321p 1 321p 2 322p 3 323p 1 321p 3 322p 3 323p 1 330p 13 322p<td>16111 PAE VALLEY DR
CYTRESS POINT DR & LOG HELL RD
CYTRESS POINT DR & Jupder Hils DR
15047 Jupiter Hils DR
CYTRESS POINT DR & AUGUSTA CT
4111 CYTRESS POINT DR
BROADMOOR N & BROADMOOR CIR S
BROADMOOR N & BROADMOOR CIR S
BROADMOOR NA & BROADMOOR CIR S
42523 Preshwick CIR
30
DELTA DR & E MORTHAULE TR
E MORTHAULE TR
40470 MORTHAULE TR
50
DELTA DR & E MORTHAULE TR
40470 MORTHAULE TR
40470 MORTHAULE TR
40470 MORTHAULE TR
50
DELTA DR & E MORTHAULE TR
50
DELTA DR & MORTHAUE TR
50
DELTA</td><td>12 744 a 13 745 a AMERIMAN R.n. CAME 1 401 p 4 405 p 3 404 p 4 405 p 4 405 p 5 406 p 6 407 p 7 409 p 8 12 p 9 413 p 10 614 p 11 416 p 12 416 p 13 417 p 14 418 p Run CAME 1 815 a 4 820 a 5 820 a 6 822 a 7 825 a 8 826 a 9 827 a 10 829 a 11 833 a Run JJAMP 1 1159 a 2 1200 p 3 1205 p 3 1205 p 3 1205 p 3<td>MURDENY WAY & MURDENY GT
MURDENY WAY & MURDENY GT
A9753 PARKSIDE DR
CASA MINE MILE RO W
NNE MILE RO W & DAELSEA LN
CASTLEWCOO & MYSTIC FOREST
4486 LOSTLEWCOO
20172 MYSTIC FOREST
2020 MYSTIC FOREST
WYSTIC FOREST & MOLEAN CT
45621 OUTISFORD ST
COTTISFORD ST & COTTISFORD CT
4020 COTTISFORD ST
COTTISFORD ST & COTTISFORD CT
40301 COTTISFORD ST
COTTISFORD ST
COTTISFORD</td><td>2 3.59 p
3 401 p
4 403 p
5 414 p
6 422 p
7 424 p
8 426 p
9 429 p
Fun. MAMO
1 1201 p
2 1205 p
3 1207 p
4 1214 p
5 1216 p
9 1221 p
8 1219 p
9 1221 p
Run: A1MO
1 402 p
2 403 p
3 403 p
3 403 p
4 404 p
5 405 p
5 405 p
5 405 p
10 410 p
11 411 p
12 412 p
13 4.13 p
14 414 p
15 415 p
16 417 p
17 4 18 p
18 4.19 p
19 20 427 p
Run: A1MO
11 411 p
12 412 p
13 4.13 p
14 414 p
15 415 p
16 417 p
17 4 18 p
18 4.19 p
19 20 427 p
Run: A1MO
11 420 p
2 403 p
3 403 p
3 403 p
3 403 p
3 403 p
5 405 p
5 405 p
10 4.10 p
11 4.11 p
12 412 p
13 4.13 p
14 4 14 p
15 4 15 p
16 4 17 p
17 4 18 p
18 4.19 p
19 20 427 p
Run: A1MOR 10
1 8 4.20 p
2 0 427 p
Run: A1MOR 10
1 8 8.20 a
3 821 a
4 821 a
5 822 a
1 8 20 a
1 8 27 a
1 8 20 a
1 8 31 a
1 8 31 a
1 8 31 a</td><td>22825 VASILIOS CT
49805 KINKE MILE RD W
2226 HULLSDE CT
2226 HULLSDE CT
18043 STONEBROOK DR
44524 WHITE PINE CAR E
44070 DEEP HOLLOW CAR
06
47725 BELLAGIO
20430 WESTVIEW
21081 Equestion
49669 SEVEN MILE
18522 BAVBERRY
18841 KEATHER RIDGE
17919 CRESTBROOK
17477 MYSTIC VALLEY
10
20450 BELLAGIO DR
47530 BELLAGIO DR
47530 BELLAGIO DR
47530 BELLAGIO DR
47530 BELLAGIO DR
21321 BECK RD
21321 BECK RD
21321 BECK RD
20450 WESTVEW DR
20561 WESTVEW DR
20561 WESTVEW DR
20516 WESTVEW DR
20150 MAYBURY PARK DR
20150 MAYBURY PARK
47500 BELLAGIO DR
47500 BESTVEW DR
20561 WESTVEW DR
20150 MAYBURY PARK DR
20150 MAYBURY PARK
20150 MAYBURY PARK
20150 MAYBURY PARK
20150 WESTVEW DR
20150 MAYBURY PARK
20150 WESTVEW DR
20150 MAYBURY PARK
20150 WESTVEW DR
20150 WESTVEW DR
20150 WESTVEW DR
20150 WESTVEW DR
20150 BELLAGIO DR
4500 CR
4500 CR
450</td></td></td></trtd<></trtd></trtd> | CS
White Pries DR & BRAYDON CT
White Pries DR & BRAYDON CT
White Pries DR & BRAYDON CT
White Pries DR & BRAYDON CT
DEVRON CT & FUALER DR
IRVINE DR & VIOLET LN
IRVINE DR & VIOLET LN
IRVINE DR & BOARD A BERTRAM DR
VOLET LN & BERTRAM DR
VOLET LN & BERTRAM DR
DEVRON CT & FUALER DR
IRVINE DR & MOORGATE ST
22320 ANNA MARIA CT
CS
GLEWRLL DR & ELMSMERE DR
IRVINE DR & MOORGATE ST
22320 ANNA MARIA CT
42
GLEWRL DR & ELMSMERE DR
ELMSMERE DR & SUBARER DR
21168 STANSTEAD RD
GRASWERE RD & BATTLEFORD LN
CHIGWIDDEN DR S & DUNSANY RD
49595 Waterstone Este CR
42
49995 Waterstone Este CR
42
49995 Waterstone Este CR
42
40
40
40
40
40
40
40
40
40
40 | 16 3 42 p 17 3 44 p 18 3 45 p 19 3 46 p 20 3 47 p 21 3 45 p 22 3 45 p 23 3 50 p 24 3 52 p 25 3 54 p 26 3 55 p 26 3 55 p 27 7 23 a 3 7 23 a 4 7 25 a 5 7 26 a 6 7 27 a 7 7 28 a 8 7 30 a 9 7 33 a 10 7 34 a 13 7 35 a 14 7 38 a 15 7 40 a 16 7 42 a 17 7 43 a 18 7 44 a 19 7 45 a 21 7 45 a 22 7 51 a 23 3 15 p 2 3 20 p 6 | MEADOWSROOK RD & HARBERT CT
SEVEN MILE RD & A PLERSON DR
STOKELEGH ST & SMOCK
OPPOLLD ST & FRY RD
OPPOLLD ST & FRY RD
OPPOLLD ST & MAXINUT ST
STOKELEGH ST & MARLYN ST
SEVEN MILE RD & NORTHRDGE DR
CARDENE WAY & NORTHRDGE DR
SEVEN MILE RD & NORTHRDGE DR
SEVEN MILE RD & CORLINA DR
SEVEN MILE RD & MORTHVILLE PL DR
41849 EGHT MILE W
EIGHT MILE W & SPRING LN
DAVEELE DR & CAMBRIDGE CT
3728 GOLYAEW DR
WINDRIDGE DR & WINDSOME DR
WINDRIDGE DR & MINDSOME DR
SEVEN MILE RD & MEADOWSROOK RD
MEADOWSROOK RD & HABERT CT
SEVEN MILE RD & MARDOWSROOK RD
MEADOWSROOK RD & HABERT CT
SEVEN MILE RD & MEADOWSROOK RD
MEADOWSROOK RD & HABERT CT
SEVEN MILE RD & MEADOWSROOK RD
MEADOWSROOK RD & HABERT CT
SEVEN MILE RD & NORTHRIDGE DR
CARDENE WAY IN RO DA MAXWELL ST
PARK LIN & RAM | 10 726a 11 727a 12 728a 13 728a 14 730a 15 730a 16 733a 17 734a 18 736a Run. NMWD 1 316p 2 317p 3 318p 4 318p 5 320p 6 321p 7 334p 7 743a 5 742a 6 743a 7 747a Run. OMMEP 1 321p 2 322p 3 323p 1 321p 1 321p 2 322p 3 323p 1 321p 3 322p 3 323p 1 330p 13 322p <td>16111 PAE VALLEY DR
CYTRESS POINT DR & LOG HELL RD
CYTRESS POINT DR & Jupder Hils DR
15047 Jupiter Hils DR
CYTRESS POINT DR & AUGUSTA CT
4111 CYTRESS POINT DR
BROADMOOR N & BROADMOOR CIR S
BROADMOOR N & BROADMOOR CIR S
BROADMOOR NA & BROADMOOR CIR S
42523 Preshwick CIR
30
DELTA DR & E MORTHAULE TR
E MORTHAULE TR
40470 MORTHAULE TR
50
DELTA DR & E MORTHAULE TR
40470 MORTHAULE TR
40470 MORTHAULE TR
40470 MORTHAULE TR
50
DELTA DR & E MORTHAULE TR
50
DELTA DR & MORTHAUE TR
50
DELTA</td> <td>12 744 a 13 745 a AMERIMAN R.n. CAME 1 401 p 4 405 p 3 404 p 4 405 p 4 405 p 5 406 p 6 407 p 7 409 p 8 12 p 9 413 p 10 614 p 11 416 p 12 416 p 13 417 p 14 418 p Run CAME 1 815 a 4 820 a 5 820 a 6 822 a 7 825 a 8 826 a 9 827 a 10 829 a 11 833 a Run JJAMP 1 1159 a 2 1200 p 3 1205 p 3 1205 p 3 1205 p 3<td>MURDENY WAY & MURDENY GT
MURDENY WAY & MURDENY GT
A9753 PARKSIDE DR
CASA MINE MILE RO W
NNE MILE RO W & DAELSEA LN
CASTLEWCOO & MYSTIC FOREST
4486 LOSTLEWCOO
20172 MYSTIC FOREST
2020 MYSTIC FOREST
WYSTIC FOREST & MOLEAN CT
45621 OUTISFORD ST
COTTISFORD ST & COTTISFORD CT
4020 COTTISFORD ST
COTTISFORD ST & COTTISFORD CT
40301 COTTISFORD ST
COTTISFORD ST
COTTISFORD</td><td>2 3.59 p
3 401 p
4 403 p
5 414 p
6 422 p
7 424 p
8 426 p
9 429 p
Fun. MAMO
1 1201 p
2 1205 p
3 1207 p
4 1214 p
5 1216 p
9 1221 p
8 1219 p
9 1221 p
Run: A1MO
1 402 p
2 403 p
3 403 p
3 403 p
4 404 p
5 405 p
5 405 p
5 405 p
10 410 p
11 411 p
12 412 p
13 4.13 p
14 414 p
15 415 p
16 417 p
17 4 18 p
18 4.19 p
19 20 427 p
Run: A1MO
11 411 p
12 412 p
13 4.13 p
14 414 p
15 415 p
16 417 p
17 4 18 p
18 4.19 p
19 20 427 p
Run: A1MO
11 420 p
2 403 p
3 403 p
3 403 p
3 403 p
3 403 p
5 405 p
5 405 p
10 4.10 p
11 4.11 p
12 412 p
13 4.13 p
14 4 14 p
15 4 15 p
16 4 17 p
17 4 18 p
18 4.19 p
19 20 427 p
Run: A1MOR 10
1 8 4.20 p
2 0 427 p
Run: A1MOR 10
1 8 8.20 a
3 821 a
4 821 a
5 822 a
1 8 20 a
1 8 27 a
1 8 20 a
1 8 31 a
1 8 31 a
1 8 31 a</td><td>22825 VASILIOS CT
49805 KINKE MILE RD W
2226 HULLSDE CT
2226 HULLSDE CT
18043 STONEBROOK DR
44524 WHITE PINE CAR E
44070 DEEP HOLLOW CAR
06
47725 BELLAGIO
20430 WESTVIEW
21081 Equestion
49669 SEVEN MILE
18522 BAVBERRY
18841 KEATHER RIDGE
17919 CRESTBROOK
17477 MYSTIC VALLEY
10
20450 BELLAGIO DR
47530 BELLAGIO DR
47530 BELLAGIO DR
47530 BELLAGIO DR
47530 BELLAGIO DR
21321 BECK RD
21321 BECK RD
21321 BECK RD
20450 WESTVEW DR
20561 WESTVEW DR
20561 WESTVEW DR
20516 WESTVEW DR
20150 MAYBURY PARK DR
20150 MAYBURY PARK
47500 BELLAGIO DR
47500 BESTVEW DR
20561 WESTVEW DR
20150 MAYBURY PARK DR
20150 MAYBURY PARK
20150 MAYBURY PARK
20150 MAYBURY PARK
20150 WESTVEW DR
20150 MAYBURY PARK
20150 WESTVEW DR
20150 MAYBURY PARK
20150 WESTVEW DR
20150 WESTVEW DR
20150 WESTVEW DR
20150 WESTVEW DR
20150 BELLAGIO DR
4500 CR
4500 CR
450</td></td> | 16111 PAE VALLEY DR
CYTRESS POINT DR & LOG HELL RD
CYTRESS POINT DR & Jupder Hils DR
15047 Jupiter Hils DR
CYTRESS POINT DR & AUGUSTA CT
4111 CYTRESS POINT DR
BROADMOOR N & BROADMOOR CIR S
BROADMOOR N & BROADMOOR CIR S
BROADMOOR NA & BROADMOOR CIR S
42523 Preshwick CIR
30
DELTA DR & E MORTHAULE TR
E MORTHAULE TR
40470 MORTHAULE TR
50
DELTA DR & E MORTHAULE TR
40470 MORTHAULE TR
40470 MORTHAULE TR
40470 MORTHAULE TR
50
DELTA DR & E MORTHAULE TR
50
DELTA DR & MORTHAUE TR
50
DELTA | 12 744 a 13 745 a AMERIMAN R.n. CAME 1 401 p 4 405 p 3 404 p 4 405 p 4 405 p 5 406 p 6 407 p 7 409 p 8 12 p 9 413 p 10 614 p 11 416 p 12 416 p 13 417 p 14 418 p Run CAME 1 815 a 4 820 a 5 820 a 6 822 a 7 825 a 8 826 a 9 827 a 10 829 a 11 833 a Run JJAMP 1 1159 a 2 1200 p 3 1205 p 3 1205 p 3 1205 p 3 <td>MURDENY WAY & MURDENY GT
MURDENY WAY & MURDENY GT
A9753 PARKSIDE DR
CASA MINE MILE RO W
NNE MILE RO W & DAELSEA LN
CASTLEWCOO & MYSTIC FOREST
4486 LOSTLEWCOO
20172 MYSTIC FOREST
2020 MYSTIC FOREST
WYSTIC FOREST & MOLEAN CT
45621 OUTISFORD ST
COTTISFORD ST & COTTISFORD CT
4020 COTTISFORD ST
COTTISFORD ST & COTTISFORD CT
40301 COTTISFORD ST
COTTISFORD ST
COTTISFORD</td> <td>2 3.59 p
3 401 p
4 403 p
5 414 p
6 422 p
7 424 p
8 426 p
9 429 p
Fun. MAMO
1 1201 p
2 1205 p
3 1207 p
4 1214 p
5 1216 p
9 1221 p
8 1219 p
9 1221 p
Run: A1MO
1 402 p
2 403 p
3 403 p
3 403 p
4 404 p
5 405 p
5 405 p
5 405 p
10 410 p
11 411 p
12 412 p
13 4.13 p
14 414 p
15 415 p
16 417 p
17 4 18 p
18 4.19 p
19 20 427 p
Run: A1MO
11 411 p
12 412 p
13 4.13 p
14 414 p
15 415 p
16 417 p
17 4 18 p
18 4.19 p
19 20 427 p
Run: A1MO
11 420 p
2 403 p
3 403 p
3 403 p
3 403 p
3 403 p
5 405 p
5 405 p
10 4.10 p
11 4.11 p
12 412 p
13 4.13 p
14 4 14 p
15 4 15 p
16 4 17 p
17 4 18 p
18 4.19 p
19 20 427 p
Run: A1MOR 10
1 8 4.20 p
2 0 427 p
Run: A1MOR 10
1 8 8.20 a
3 821 a
4 821 a
5 822 a
1 8 20 a
1 8 27 a
1 8 20 a
1 8 31 a
1 8 31 a
1 8 31 a</td> <td>22825 VASILIOS CT
49805 KINKE MILE RD W
2226 HULLSDE CT
2226 HULLSDE CT
18043 STONEBROOK DR
44524 WHITE PINE CAR E
44070 DEEP HOLLOW CAR
06
47725 BELLAGIO
20430 WESTVIEW
21081 Equestion
49669 SEVEN MILE
18522 BAVBERRY
18841 KEATHER RIDGE
17919 CRESTBROOK
17477 MYSTIC VALLEY
10
20450 BELLAGIO DR
47530 BELLAGIO DR
47530 BELLAGIO DR
47530 BELLAGIO DR
47530 BELLAGIO DR
21321 BECK RD
21321 BECK RD
21321 BECK RD
20450 WESTVEW DR
20561 WESTVEW DR
20561 WESTVEW DR
20516 WESTVEW DR
20150 MAYBURY PARK DR
20150 MAYBURY PARK
47500 BELLAGIO DR
47500 BESTVEW DR
20561 WESTVEW DR
20150 MAYBURY PARK DR
20150 MAYBURY PARK
20150 MAYBURY PARK
20150 MAYBURY PARK
20150 WESTVEW DR
20150 MAYBURY PARK
20150 WESTVEW DR
20150 MAYBURY PARK
20150 WESTVEW DR
20150 WESTVEW DR
20150 WESTVEW DR
20150 WESTVEW DR
20150 BELLAGIO DR
4500 CR
4500 CR
450</td> | MURDENY WAY & MURDENY GT
MURDENY WAY & MURDENY GT
A9753 PARKSIDE DR
CASA MINE MILE RO W
NNE MILE RO W & DAELSEA LN
CASTLEWCOO & MYSTIC FOREST
4486 LOSTLEWCOO
20172 MYSTIC FOREST
2020 MYSTIC FOREST
WYSTIC FOREST & MOLEAN CT
45621 OUTISFORD ST
COTTISFORD ST & COTTISFORD CT
4020 COTTISFORD ST
COTTISFORD ST & COTTISFORD CT
40301 COTTISFORD ST
COTTISFORD | 2 3.59 p
3 401 p
4 403 p
5 414 p
6 422 p
7 424 p
8 426 p
9 429 p
Fun. MAMO
1 1201 p
2 1205 p
3 1207 p
4 1214 p
5 1216 p
9 1221 p
8 1219 p
9 1221 p
Run: A1MO
1 402 p
2 403 p
3 403 p
3 403 p
4 404 p
5 405 p
5 405 p
5 405 p
10 410 p
11 411 p
12 412 p
13 4.13 p
14 414 p
15 415 p
16 417 p
17 4 18 p
18 4.19 p
19 20 427 p
Run: A1MO
11 411 p
12 412 p
13 4.13 p
14 414 p
15 415 p
16 417 p
17 4 18 p
18 4.19 p
19 20 427 p
Run: A1MO
11 420 p
2 403 p
3 403 p
3 403 p
3 403 p
3 403 p
5 405 p
5 405 p
10 4.10 p
11 4.11 p
12 412 p
13 4.13 p
14 4 14 p
15 4 15 p
16 4 17 p
17 4 18 p
18 4.19 p
19 20 427 p
Run: A1MOR 10
1 8 4.20 p
2 0 427 p
Run: A1MOR 10
1 8 8.20 a
3 821 a
4 821 a
5 822 a
1 8 20 a
1 8 27 a
1 8 20 a
1 8 31 a
1 8 31 a
1 8 31 a | 22825 VASILIOS CT
49805 KINKE MILE RD W
2226 HULLSDE CT
2226 HULLSDE CT
18043 STONEBROOK DR
44524 WHITE PINE CAR E
44070 DEEP HOLLOW CAR
06
47725 BELLAGIO
20430 WESTVIEW
21081 Equestion
49669 SEVEN MILE
18522 BAVBERRY
18841 KEATHER RIDGE
17919 CRESTBROOK
17477 MYSTIC VALLEY
10
20450 BELLAGIO DR
47530 BELLAGIO DR
47530 BELLAGIO DR
47530 BELLAGIO DR
47530 BELLAGIO DR
21321 BECK RD
21321 BECK RD
21321 BECK RD
20450 WESTVEW DR
20561 WESTVEW DR
20561 WESTVEW DR
20516 WESTVEW DR
20150 MAYBURY PARK DR
20150 MAYBURY PARK
47500 BELLAGIO DR
47500 BESTVEW DR
20561 WESTVEW DR
20150 MAYBURY PARK DR
20150 MAYBURY PARK
20150 MAYBURY PARK
20150 MAYBURY PARK
20150 WESTVEW DR
20150 MAYBURY PARK
20150 WESTVEW DR
20150 MAYBURY PARK
20150 WESTVEW DR
20150 WESTVEW DR
20150 WESTVEW DR
20150 WESTVEW DR
20150 BELLAGIO DR
4500 CR
4500 CR
450 |
| Run. KHLD 1 320p 2 322p 3 322p 3 322p 3 322p 6 323p 7 330p Ran. KALP 1 735a 2 7330p Ran. KALP 1 735a 4 7392 5 741a 6 742a 7 744a Run. PHILD 1 319p 2 320p 3 321p 4 322p 5 323p 6 324p 7 74fa 3 745a Run. RHLP 1 336p 2 335p 3 340p 6 341p 7 733a 7 733a 7 735a <td>CS
White Pries DR & BRAYDON CT
White Pries DR & BRAYDON CT
White Pries DR & BRAYDON CT
White Pries DR & POLER DR
CONTROLLER DR
HAVINE DR & WOLET LN
HAVINE DR & WOLET LN
HAVINE DR & MOORGATE ST
22200 ANNA MARIA CT
CS
White Pries DR & BRAYDON CT
White DR & WOLET LN
HAVINE DR & MOORGATE ST
22220 ANNA MARIA CT
22
GLDWBLL DR & ELMSMERE DR
ELMSMERE DR & ELMSMERE DR
21168 STANSTEAD RD
GRASWERE RD & BRATLEFORD LN
CHGWIDDEN DR & & DUNSANY RD
GRASWERE RD & BRATLEFORD LN
CHGWIDDEN DR & & DUNSANY RD
GRASWERE RD & BATTLEFORD LN
CHGWIDDEN DR & & DUNSANY RD
GRASWERE RD & BATLEFORD LN
STANSTEAD RD & S LDUNSANY RD
GRASWERE RD & BATLEFORD LN
STANSTEAD RD & S LDUNSANY RD
GRASWERE RD & BATLEFORD LN
STANSTEAD RD & S LDUNSANY RD
GRASWERE RD & BATLEFORD LN
STANSTEAD RD & S LDUNSANY RD
GRASWERE RD & BATLEFORD LN
STANSTEAD RD & S LDUNSANY RD
GRASWERE RD & MATERLAND DR
Park Place DR & Park Place CT
ROBERTS RD & Appletrooke DR
22339 ROBERTS RD
49005 NINE MILE RD W
49200 NINE MILE RD W
49200 NINE MILE RD W
49200 RINE MILE</td> <td>16 342 p 17 344 p 18 345 p 19 346 p 20 347 p 21 345 p 22 345 p 23 350 p 24 352 p 25 354 p 26 355 p 1 723 a 2 721 a 3 723 a 4 725 a 5 726 a 6 727 a 7 728 a 9 733 a 10 734 a 11 735 a 12 736 a 13 742 a 14 738 a 15 743 a 16 742 a 17 743 a 18 744 a 19 745 a 21 743 a 22 749 a 23 315 p 2 316 p <tr< td=""><td>MEADOWSROOK RD & HARBERT CT
SEVEN MILE RD & A PLERSON OR
STOKELEGN ST & SMOCK
OPPOLLO ST & FRY RD
OPPOLLO ST & FRY RD
OPPOLLO ST & MAXIVEL ST
INFO MAXIVEL ST
STOKELEGN ST & MARLYN ST
SEVEN MILE RD & NORTHRDGE OR
CARDENE WAY & NORTHRDGE OR
CARDENE WAY & NORTHRDGE OR
CARDENE WAY & NORTHRDGE OR
CARDENE WAY & NORTHRDGE OR
SEVEN MILE RD & CORLINA DR
SEVEN MILE RD & MOORHDGE CT
WOODCREEK BLVD & WOODCREGE CT
WINTERGREEN CR & EIGHT MILE W
EIGHT MILE W & SPRING UN
DAVFELLE DR & CAMBRIDGE CT
392
SEVEN MILE RD & WANDS DGE DR
WINDRIGE DR & WINDSOME DR
WINDRIGE DR & SANNG DN
DAVFELLE DR & CAMBRIDGE CT
SEVEN MILE RD & WANDS DGE DR
SEVEN MILE RD & WANDS DGE DR
SEVEN MILE RD & WANDS DGE DR
SEVEN MILE RD & MAXING DGE DR
SEVEN MILE RD & MAXWELL ST
STOKELEGH ST & MAXIVEL ST
STOKELEGH ST & MAXIVEL ST
STOKELEGH ST & MAXIVEL ST
SEVEN MILE RD & MAXIVEL ST
SEVEN WILE RD & MAXING DGE DR
SEVEN WILE RD & MAXIVEL ST
SEVEN MILE RD & MAXIVEL ST
STOKELEGH ST & MAXIVEL ST
PARK UN E RD A MAXWELL ST
PARK UN E RD A MAXWELL ST
PARK UN & BORTHRIDGE DR
SEVEN WILE RD & MAXIVEL ST
PARK UN & BORTHRIDGE DR
SEVEN WILE RD & MAXIVEL ST
PARK UN & BORTHRIDGE DR
SEVEN WILE RD & MAXIVEL ST
PARK UN & BORTHRIDGE DR
SEVEN WILE RD & MAXWELL ST
PARK UN & BORTHRIDGE DR
SEVEN WILE RD & MAXWELL ST
PARK UN & BORTHRIDGE DR
SEVEN WILE RD & MAXWELL ST
PARK UN & BORTHRIDGE DR
SEVEN WILE RD & MAXWELL ST
PARK UN & RAYBURN CR
NUCHTSFORD RD & WHITE HAVEN DR
WEATHERFELD DR & ANNEL ST
PARK UN & RAYBURN CR
NUCHTSFORD RD & MAYTE HAVEN DR
WEATHERFELD DR & ANNEL ST
PARK UN & RAYBURN CR
NUCHTSFORD RD A MAYTE HAVEN DR
WEATHERFELD DR & APPLEBY UN</td><td>10 726a 11 727a 12 728a 13 728a 14 730a 15 730a 16 733a 17 734a 18 736a Run. NMWD 1 316p 2 317p 3 318p 4 318p 5 320p 6 321p 7 334p 7 747a 8 742a 7 747a Run. OMMEP 1 737a 2 742a 6 745a 7 747a Run. OMMEP 1 330p 1 330p</td><td>16111 PAE VALLEY DR
CYTRESS POINT DR & JOCK HIL RD
CYTRESS POINT DR & JACK HIS DR
15047 J.ptrz HAIS DR
CYTRESS POINT DR & JACUSTA CT
4111 C CYTRESS POINT DR
BROADMOOR N & BROADMOOR CR S
BROADMOOR N & BROADMOOR CR S
42523 Preshwek CR
30
DELTA DR & E MORTHAULE TR
E MORTHAULE TR
40470 MORTHAULE TR
40470 MORTHAULE TR
40470 MORTHAULE TR
40470 MORTHAULE TR
40470 MORTHAULE TR
40470 MORTHAULE TR
50
DELTA DR & E MORTHAUE TR
50
DELTA DR & E MORTHAULE TR
50
DELTA DR & E MORTHAUE TR
50
DELTA DR & M</td><td>12 7.44 a 13 7.45 a AMERIMAN R.n. CAME 1 4.01 p 2 4.02 p 3 4.04 p 4 4.05 p 5 4.06 p 6 4.07 p 7 4.09 p 8 4.12 p 9 4.13 p 10 6.14 p 11 4.16 p 13 4.17 p 14 4.18 p Run CAME 1 8.15 a 2 8.17 a 3 8.18 a 5 8.20 a 6 8.22 a 7 8.25 a 9 8.27 a 10 8.29 a 11 8.33 a Run JAMP 1 1.59 a 2 1200 p 3 1.204 p 2 1204 p 2 1205 p 3 1204 p 2 1205 p <td>MURDENY WAY & RUDGENY OCT
MURDENY WAY & RUDGENYOOD CT
43753 PARKSIDE DR
ELEMENTARY
04
43643 NINE MILE RD W
NNE MILE RO W & DHELSEA LN
CASTLEWOOD & MYSTIC FOREST
44480 CASTLEWOOD
21172 MYSTIC FOREST
10751C POREST & MOLENN CT
43628 COTTISFORD ST
40020 COTTISFORD ST
40020 COTTISFORD ST
40051 COTTISFORD ST
40511 COTTISFORD ST
405</td><td>2 3.59 p
3 401 p
4 403 p
5 414 p
6 422 p
7 424 p
8 426 p
9 429 p
Fun. MAMO
1 1201 p
2 1205 p
3 1207 p
4 1214 p
5 1216 p
6 1217 p
7 1218 p
8 1219 p
9 1221 p
Run: A1MO
1 402 p
2 403 p
3 403 p
4 404 p
5 405 p
6 405 p
6 406 p
7 407 p
8 407 p
8 407 p
9 409 p
10 410 p
11 411 p
12 412 p
13 413 p
14 414 p
15 415 p
16 417 p
17 418 p
18 4.19 p
10 4.10 p
11 4.11 p
12 412 p
13 4.13 p
14 420 p
2 403 p
3 403 p
8 407 p
8 407 p
8 407 p
9 409 p
10 4.10 p
11 4.11 p
12 4.12 p
13 4.13 p
14 4.14 p
15 4.15 p
16 4.17 p
17 4.18 p
16 4.17 p
17 4.18 p
18 4.19 p
10 8.20 a
2 8.13 a
3 8.21 a
4 8.21 a
5 8.22 a
6 8.22 a
1 8.22 a
1 8.22 a
1 8.32 a
1 8.32 a
1 8.33 a
1 7 8.33 a
1 7</td><td>22252 VASILIOS CT
49805 KINKE MILE RD W
2226 HULSOE CT
920 SOUTT ST
17139 STONEBROOK DR
44524 WHITE PIWE CAR E
44070 DEEP HOLLOW CAR
06
47725 BELLAGIO
20430 WESTVIEW
21081 Equestion
4969 SEVEN MILE
1852 BAVBERRY
18887 BAVBERRY
1889 CELLAGIO DR
47530 BELLAGIO DR
47530 BELLAGIO CT
47530 BELLAGIO CT
47530 BELLAGIO CT
47530 BELLAGIO CT
47530 BELLAGIO CT
47530 BELLAGIO CT
21122 BECK RD
21321 BECK RD
21321 BECK RD
20455 WESTVIEW DR
20516 WESTVIEW DR
20516</td></td></tr<></td> | CS
White Pries DR & BRAYDON CT
White Pries DR & BRAYDON CT
White Pries DR & BRAYDON CT
White Pries DR & POLER DR
CONTROLLER DR
HAVINE DR & WOLET LN
HAVINE DR & WOLET LN
HAVINE DR & MOORGATE ST
22200 ANNA MARIA CT
CS
White Pries DR & BRAYDON CT
White DR & WOLET LN
HAVINE DR & MOORGATE ST
22220 ANNA MARIA CT
22
GLDWBLL DR & ELMSMERE DR
ELMSMERE DR & ELMSMERE DR
21168 STANSTEAD RD
GRASWERE RD & BRATLEFORD LN
CHGWIDDEN DR & & DUNSANY RD
GRASWERE RD & BRATLEFORD LN
CHGWIDDEN DR & & DUNSANY RD
GRASWERE RD & BATTLEFORD LN
CHGWIDDEN DR & & DUNSANY RD
GRASWERE RD & BATLEFORD LN
STANSTEAD RD & S LDUNSANY RD
GRASWERE RD & BATLEFORD LN
STANSTEAD RD & S LDUNSANY RD
GRASWERE RD & BATLEFORD LN
STANSTEAD RD & S LDUNSANY RD
GRASWERE RD & BATLEFORD LN
STANSTEAD RD & S LDUNSANY RD
GRASWERE RD & BATLEFORD LN
STANSTEAD RD & S LDUNSANY RD
GRASWERE RD & MATERLAND DR
Park Place DR & Park Place CT
ROBERTS RD & Appletrooke DR
22339 ROBERTS RD
49005 NINE MILE RD W
49200 NINE MILE RD W
49200 NINE MILE RD W
49200 RINE MILE | 16 342 p 17 344 p 18 345 p 19 346 p 20 347 p 21 345 p 22 345 p 23 350 p 24 352 p 25 354 p 26 355 p 1 723 a 2 721 a 3 723 a 4 725 a 5 726 a 6 727 a 7 728 a 9 733 a 10 734 a 11 735 a 12 736 a 13 742 a 14 738 a 15 743 a 16 742 a 17 743 a 18 744 a 19 745 a 21 743 a 22 749 a 23 315 p 2 316 p <tr< td=""><td>MEADOWSROOK RD & HARBERT CT
SEVEN MILE RD & A PLERSON OR
STOKELEGN ST & SMOCK
OPPOLLO ST & FRY RD
OPPOLLO ST & FRY RD
OPPOLLO ST & MAXIVEL ST
INFO MAXIVEL ST
STOKELEGN ST & MARLYN ST
SEVEN MILE RD & NORTHRDGE OR
CARDENE WAY & NORTHRDGE OR
CARDENE WAY & NORTHRDGE OR
CARDENE WAY & NORTHRDGE OR
CARDENE WAY & NORTHRDGE OR
SEVEN MILE RD & CORLINA DR
SEVEN MILE RD & MOORHDGE CT
WOODCREEK BLVD & WOODCREGE CT
WINTERGREEN CR & EIGHT MILE W
EIGHT MILE W & SPRING UN
DAVFELLE DR & CAMBRIDGE CT
392
SEVEN MILE RD & WANDS DGE DR
WINDRIGE DR & WINDSOME DR
WINDRIGE DR & SANNG DN
DAVFELLE DR & CAMBRIDGE CT
SEVEN MILE RD & WANDS DGE DR
SEVEN MILE RD & WANDS DGE DR
SEVEN MILE RD & WANDS DGE DR
SEVEN MILE RD & MAXING DGE DR
SEVEN MILE RD & MAXWELL ST
STOKELEGH ST & MAXIVEL ST
STOKELEGH ST & MAXIVEL ST
STOKELEGH ST & MAXIVEL ST
SEVEN MILE RD & MAXIVEL ST
SEVEN WILE RD & MAXING DGE DR
SEVEN WILE RD & MAXIVEL ST
SEVEN MILE RD & MAXIVEL ST
STOKELEGH ST & MAXIVEL ST
PARK UN E RD A MAXWELL ST
PARK UN E RD A MAXWELL ST
PARK UN & BORTHRIDGE DR
SEVEN WILE RD & MAXIVEL ST
PARK UN & BORTHRIDGE DR
SEVEN WILE RD & MAXIVEL ST
PARK UN & BORTHRIDGE DR
SEVEN WILE RD & MAXIVEL ST
PARK UN & BORTHRIDGE DR
SEVEN WILE RD & MAXWELL ST
PARK UN & BORTHRIDGE DR
SEVEN WILE RD & MAXWELL ST
PARK UN & BORTHRIDGE DR
SEVEN WILE RD & MAXWELL ST
PARK UN & BORTHRIDGE DR
SEVEN WILE RD & MAXWELL ST
PARK UN & RAYBURN CR
NUCHTSFORD RD & WHITE HAVEN DR
WEATHERFELD DR & ANNEL ST
PARK UN & RAYBURN CR
NUCHTSFORD RD & MAYTE HAVEN DR
WEATHERFELD DR & ANNEL ST
PARK UN & RAYBURN CR
NUCHTSFORD RD A MAYTE HAVEN DR
WEATHERFELD DR & APPLEBY UN</td><td>10 726a 11 727a 12 728a 13 728a 14 730a 15 730a 16 733a 17 734a 18 736a Run. NMWD 1 316p 2 317p 3 318p 4 318p 5 320p 6 321p 7 334p 7 747a 8 742a 7 747a Run. OMMEP 1 737a 2 742a 6 745a 7 747a Run. OMMEP 1 330p 1 330p</td><td>16111 PAE VALLEY DR
CYTRESS POINT DR & JOCK HIL RD
CYTRESS POINT DR & JACK HIS DR
15047 J.ptrz HAIS DR
CYTRESS POINT DR & JACUSTA CT
4111 C CYTRESS POINT DR
BROADMOOR N & BROADMOOR CR S
BROADMOOR N & BROADMOOR CR S
42523 Preshwek CR
30
DELTA DR & E MORTHAULE TR
E MORTHAULE TR
40470 MORTHAULE TR
40470 MORTHAULE TR
40470 MORTHAULE TR
40470 MORTHAULE TR
40470 MORTHAULE TR
40470 MORTHAULE TR
50
DELTA DR & E MORTHAUE TR
50
DELTA DR & E MORTHAULE TR
50
DELTA DR & E MORTHAUE TR
50
DELTA DR & M</td><td>12 7.44 a 13 7.45 a AMERIMAN R.n. CAME 1 4.01 p 2 4.02 p 3 4.04 p 4 4.05 p 5 4.06 p 6 4.07 p 7 4.09 p 8 4.12 p 9 4.13 p 10 6.14 p 11 4.16 p 13 4.17 p 14 4.18 p Run CAME 1 8.15 a 2 8.17 a 3 8.18 a 5 8.20 a 6 8.22 a 7 8.25 a 9 8.27 a 10 8.29 a 11 8.33 a Run JAMP 1 1.59 a 2 1200 p 3 1.204 p 2 1204 p 2 1205 p 3 1204 p 2 1205 p <td>MURDENY WAY & RUDGENY OCT
MURDENY WAY & RUDGENYOOD CT
43753 PARKSIDE DR
ELEMENTARY
04
43643 NINE MILE RD W
NNE MILE RO W & DHELSEA LN
CASTLEWOOD & MYSTIC FOREST
44480 CASTLEWOOD
21172 MYSTIC FOREST
10751C POREST & MOLENN CT
43628 COTTISFORD ST
40020 COTTISFORD ST
40020 COTTISFORD ST
40051 COTTISFORD ST
40511 COTTISFORD ST
405</td><td>2 3.59 p
3 401 p
4 403 p
5 414 p
6 422 p
7 424 p
8 426 p
9 429 p
Fun. MAMO
1 1201 p
2 1205 p
3 1207 p
4 1214 p
5 1216 p
6 1217 p
7 1218 p
8 1219 p
9 1221 p
Run: A1MO
1 402 p
2 403 p
3 403 p
4 404 p
5 405 p
6 405 p
6 406 p
7 407 p
8 407 p
8 407 p
9 409 p
10 410 p
11 411 p
12 412 p
13 413 p
14 414 p
15 415 p
16 417 p
17 418 p
18 4.19 p
10 4.10 p
11 4.11 p
12 412 p
13 4.13 p
14 420 p
2 403 p
3 403 p
8 407 p
8 407 p
8 407 p
9 409 p
10 4.10 p
11 4.11 p
12 4.12 p
13 4.13 p
14 4.14 p
15 4.15 p
16 4.17 p
17 4.18 p
16 4.17 p
17 4.18 p
18 4.19 p
10 8.20 a
2 8.13 a
3 8.21 a
4 8.21 a
5 8.22 a
6 8.22 a
1 8.22 a
1 8.22 a
1 8.32 a
1 8.32 a
1 8.33 a
1 7 8.33 a
1 7</td><td>22252 VASILIOS CT
49805 KINKE MILE RD W
2226 HULSOE CT
920 SOUTT ST
17139 STONEBROOK DR
44524 WHITE PIWE CAR E
44070 DEEP HOLLOW CAR
06
47725 BELLAGIO
20430 WESTVIEW
21081 Equestion
4969 SEVEN MILE
1852 BAVBERRY
18887 BAVBERRY
1889 CELLAGIO DR
47530 BELLAGIO DR
47530 BELLAGIO CT
47530 BELLAGIO CT
47530 BELLAGIO CT
47530 BELLAGIO CT
47530 BELLAGIO CT
47530 BELLAGIO CT
21122 BECK RD
21321 BECK RD
21321 BECK RD
20455 WESTVIEW DR
20516 WESTVIEW DR
20516</td></td></tr<> | MEADOWSROOK RD & HARBERT CT
SEVEN MILE RD & A PLERSON OR
STOKELEGN ST & SMOCK
OPPOLLO ST & FRY RD
OPPOLLO ST & FRY RD
OPPOLLO ST & MAXIVEL ST
INFO MAXIVEL ST
STOKELEGN ST & MARLYN ST
SEVEN MILE RD & NORTHRDGE OR
CARDENE WAY & NORTHRDGE OR
CARDENE WAY & NORTHRDGE OR
CARDENE WAY & NORTHRDGE OR
CARDENE WAY & NORTHRDGE OR
SEVEN MILE RD & CORLINA DR
SEVEN MILE RD & MOORHDGE CT
WOODCREEK BLVD & WOODCREGE CT
WINTERGREEN CR & EIGHT MILE W
EIGHT MILE W & SPRING UN
DAVFELLE DR & CAMBRIDGE CT
392
SEVEN MILE RD & WANDS DGE DR
WINDRIGE DR & WINDSOME DR
WINDRIGE DR & SANNG DN
DAVFELLE DR & CAMBRIDGE CT
SEVEN MILE RD & WANDS DGE DR
SEVEN MILE RD & WANDS DGE DR
SEVEN MILE RD & WANDS DGE DR
SEVEN MILE RD & MAXING DGE DR
SEVEN MILE RD & MAXWELL ST
STOKELEGH ST & MAXIVEL ST
STOKELEGH ST & MAXIVEL ST
STOKELEGH ST & MAXIVEL ST
SEVEN MILE RD & MAXIVEL ST
SEVEN WILE RD & MAXING DGE DR
SEVEN WILE RD & MAXIVEL ST
SEVEN MILE RD & MAXIVEL ST
STOKELEGH ST & MAXIVEL ST
PARK UN E RD A MAXWELL ST
PARK UN E RD A MAXWELL ST
PARK UN & BORTHRIDGE DR
SEVEN WILE RD & MAXIVEL ST
PARK UN & BORTHRIDGE DR
SEVEN WILE RD & MAXIVEL ST
PARK UN & BORTHRIDGE DR
SEVEN WILE RD & MAXIVEL ST
PARK UN & BORTHRIDGE DR
SEVEN WILE RD & MAXWELL ST
PARK UN & BORTHRIDGE DR
SEVEN WILE RD & MAXWELL ST
PARK UN & BORTHRIDGE DR
SEVEN WILE RD & MAXWELL ST
PARK UN & BORTHRIDGE DR
SEVEN WILE RD & MAXWELL ST
PARK UN & RAYBURN CR
NUCHTSFORD RD & WHITE HAVEN DR
WEATHERFELD DR & ANNEL ST
PARK UN & RAYBURN CR
NUCHTSFORD RD & MAYTE HAVEN DR
WEATHERFELD DR & ANNEL ST
PARK UN & RAYBURN CR
NUCHTSFORD RD A MAYTE HAVEN DR
WEATHERFELD DR & APPLEBY UN | 10 726a 11 727a 12 728a 13 728a 14 730a 15 730a 16 733a 17 734a 18 736a Run. NMWD 1 316p 2 317p 3 318p 4 318p 5 320p 6 321p 7 334p 7 747a 8 742a 7 747a Run. OMMEP 1 737a 2 742a 6 745a 7 747a Run. OMMEP 1 330p | 16111 PAE VALLEY DR
CYTRESS POINT DR & JOCK HIL RD
CYTRESS POINT DR & JACK HIS DR
15047 J.ptrz HAIS DR
CYTRESS POINT DR & JACUSTA CT
4111 C CYTRESS POINT DR
BROADMOOR N & BROADMOOR CR S
BROADMOOR N & BROADMOOR CR S
42523 Preshwek CR
30
DELTA DR & E MORTHAULE TR
E MORTHAULE TR
40470 MORTHAULE TR
40470 MORTHAULE TR
40470 MORTHAULE TR
40470 MORTHAULE TR
40470 MORTHAULE TR
40470 MORTHAULE TR
50
DELTA DR & E MORTHAUE TR
50
DELTA DR & E MORTHAULE TR
50
DELTA DR & E MORTHAUE TR
50
DELTA DR & M | 12 7.44 a 13 7.45 a AMERIMAN R.n. CAME 1 4.01 p 2 4.02 p 3 4.04 p 4 4.05 p 5 4.06 p 6 4.07 p 7 4.09 p 8 4.12 p 9 4.13 p 10 6.14 p 11 4.16 p 13 4.17 p 14 4.18 p Run CAME 1 8.15 a 2 8.17 a 3 8.18 a 5 8.20 a 6 8.22 a 7 8.25 a 9 8.27 a 10 8.29 a 11 8.33 a Run JAMP 1 1.59 a 2 1200 p 3 1.204 p 2 1204 p 2 1205 p 3 1204 p 2 1205 p <td>MURDENY WAY & RUDGENY OCT
MURDENY WAY & RUDGENYOOD CT
43753 PARKSIDE DR
ELEMENTARY
04
43643 NINE MILE RD W
NNE MILE RO W & DHELSEA LN
CASTLEWOOD & MYSTIC FOREST
44480 CASTLEWOOD
21172 MYSTIC FOREST
10751C POREST & MOLENN CT
43628 COTTISFORD ST
40020 COTTISFORD ST
40020 COTTISFORD ST
40051 COTTISFORD ST
40511 COTTISFORD ST
405</td> <td>2 3.59 p
3 401 p
4 403 p
5 414 p
6 422 p
7 424 p
8 426 p
9 429 p
Fun. MAMO
1 1201 p
2 1205 p
3 1207 p
4 1214 p
5 1216 p
6 1217 p
7 1218 p
8 1219 p
9 1221 p
Run: A1MO
1 402 p
2 403 p
3 403 p
4 404 p
5 405 p
6 405 p
6 406 p
7 407 p
8 407 p
8 407 p
9 409 p
10 410 p
11 411 p
12 412 p
13 413 p
14 414 p
15 415 p
16 417 p
17 418 p
18 4.19 p
10 4.10 p
11 4.11 p
12 412 p
13 4.13 p
14 420 p
2 403 p
3 403 p
8 407 p
8 407 p
8 407 p
9 409 p
10 4.10 p
11 4.11 p
12 4.12 p
13 4.13 p
14 4.14 p
15 4.15 p
16 4.17 p
17 4.18 p
16 4.17 p
17 4.18 p
18 4.19 p
10 8.20 a
2 8.13 a
3 8.21 a
4 8.21 a
5 8.22 a
6 8.22 a
1 8.22 a
1 8.22 a
1 8.32 a
1 8.32 a
1 8.33 a
1 7 8.33 a
1 7</td> <td>22252 VASILIOS CT
49805 KINKE MILE RD W
2226 HULSOE CT
920 SOUTT ST
17139 STONEBROOK DR
44524 WHITE PIWE CAR E
44070 DEEP HOLLOW CAR
06
47725 BELLAGIO
20430 WESTVIEW
21081 Equestion
4969 SEVEN MILE
1852 BAVBERRY
18887 BAVBERRY
1889 CELLAGIO DR
47530 BELLAGIO DR
47530 BELLAGIO CT
47530 BELLAGIO CT
47530 BELLAGIO CT
47530 BELLAGIO CT
47530 BELLAGIO CT
47530 BELLAGIO CT
21122 BECK RD
21321 BECK RD
21321 BECK RD
20455 WESTVIEW DR
20516 WESTVIEW DR
20516</td> | MURDENY WAY & RUDGENY OCT
MURDENY WAY & RUDGENYOOD CT
43753 PARKSIDE DR
ELEMENTARY
04
43643 NINE MILE RD W
NNE MILE RO W & DHELSEA LN
CASTLEWOOD & MYSTIC FOREST
44480 CASTLEWOOD
21172 MYSTIC FOREST
10751C POREST & MOLENN CT
43628 COTTISFORD ST
40020 COTTISFORD ST
40020 COTTISFORD ST
40051 COTTISFORD ST
40511 COTTISFORD ST
405 | 2 3.59 p
3 401 p
4 403 p
5 414 p
6 422 p
7 424 p
8 426 p
9 429 p
Fun. MAMO
1 1201 p
2 1205 p
3 1207 p
4 1214 p
5 1216 p
6 1217 p
7 1218 p
8 1219 p
9 1221 p
Run: A1MO
1 402 p
2 403 p
3 403 p
4 404 p
5 405 p
6 405 p
6 406 p
7 407 p
8 407 p
8 407 p
9 409 p
10 410 p
11 411 p
12 412 p
13 413 p
14 414 p
15 415 p
16 417 p
17 418 p
18 4.19 p
10 4.10 p
11 4.11 p
12 412 p
13 4.13 p
14 420 p
2 403 p
3 403 p
8 407 p
8 407 p
8 407 p
9 409 p
10 4.10 p
11 4.11 p
12 4.12 p
13 4.13 p
14 4.14 p
15 4.15 p
16 4.17 p
17 4.18 p
16 4.17 p
17 4.18 p
18 4.19 p
10 8.20 a
2 8.13 a
3 8.21 a
4 8.21 a
5 8.22 a
6 8.22 a
1 8.22 a
1 8.22 a
1 8.32 a
1 8.32 a
1 8.33 a
1 7 | 22252 VASILIOS CT
49805 KINKE MILE RD W
2226 HULSOE CT
920 SOUTT ST
17139 STONEBROOK DR
44524 WHITE PIWE CAR E
44070 DEEP HOLLOW CAR
06
47725 BELLAGIO
20430 WESTVIEW
21081 Equestion
4969 SEVEN MILE
1852 BAVBERRY
18887 BAVBERRY
1889 CELLAGIO DR
47530 BELLAGIO DR
47530 BELLAGIO CT
47530 BELLAGIO CT
47530 BELLAGIO CT
47530 BELLAGIO CT
47530 BELLAGIO CT
47530 BELLAGIO CT
21122 BECK RD
21321 BECK RD
21321 BECK RD
20455 WESTVIEW DR
20516 |
| Bun. HHLD 1 322 p 3 322 p 6 324 p 7 330 p Run. KHLP 1 735 a 2 7.36 a 3 7.37 a 4 7.39 a 5 7.41 a 6 7.42 a 7 7.44 a Run. PHLD 1 319 p 2 320 p 3 321 p 4 322 p 5 323 p 6 7.45 a Run. PHLP 1 336 p 2 336 p 3 342 p 8 342 p 8 342 p 8 342 p 8 342 p
 | CS
White Press DR & BRAYDON CT
White Press DR & BRAYDON CT
White Press DR & BRAYDON CT
White Press DR & BRAYDON CT
RYINE DR & VIOLET LN
IRVINE DR & VIOLET LN
IRVINE DR & WOLET LN
IRVINE DR & MOORGATE ST
22220 ANNA MARIA CT
CS
White Press DR & BRAYDON CT
White Press DR & SUBARESSIDE LN
STANSTEAD RD & ELMSAKERE DR
ELMSAKERE DR & SUMMERSSIDE LN
STANSTEAD RD & ELMSAKERE DR
ELMSAKERE DR & SUMMERSSIDE LN
STANSTEAD RD & BATTLEFORD LN
CHIGWIDDEN DR S & DURSANY RD
GRASMERE RD & BATTLEFORD LN
STANSTEAD RD & ELMSAKERE DR
GLENHILL DR & ELMSAKERE DR
GLENHILL DR & BUTLEFORD LN
STANSTEAD RD & BATTLEFORD LN
STANSTEAD RD & SHILLSIDE DR
Park Pace DR & PAR PACE CT
ROBERTS RD & Applebrooke DR
2239 ROBERTS RD
ROBERTS RD
ROBERTS RD & Applebrooke DR
Park Pace DR & MATERLAND DR
Park Pace DR & ANTERLAND DR
PARK PACE DR & A | 16 3 42 p 17 3 44 p 18 3 45 p 19 3 46 p 20 3 47 p 21 3 45 p 22 3 45 p 23 3 50 p 24 3 52 p 25 3 54 p 26 3 55 p 26 3 55 p 27 7 21 a 3 7 20 a 2 7 21 a 3 7 22 a 2 7 27 a 3 7 23 a 9 7 33 a 10 7 34 a 13 7 35 a
 14 7 35 a 15 7 43 a 16 7 42 a 20 7 45 a 21 7 45 a 22 7 49 a 23 751 a 18 7 44 a 19 7 32 a 10 32 a 3 3 37 p 3 <t< td=""><td>MEADOWSROOK RD & HARBERT CT
SEVEN MILE RD & RERSON OR
STOKELEGH ST & SMOCK
OPPOLLO ST & FRY RD
OPPOLLO ST & FRY RD
OPPOLLO ST & MARLYN ST
SEVEN MILE RD & NORTHRDGE DR
CARDENE WAY & NORTHRDGE DR
SEVEN MILE RD & NORTHRDGE DR
SEVEN MILE RD & CORLINA DR
SEVEN MILE RD & WOOCREGE CT
WINTERGREEN CR & EIGHT MILE W
EIGHT MILE W & SPRING LN
DAVFELLE DR & CAMBRIOGE CT
33723 GOLFVEW DR
WINDRIDGE DR & WINDSOME DR
WINDRIDGE DR & WINDSOME DR
SEVEN MILE RD & WOOCREDE CT
SEVEN MILE RD & WOOCREDE CT
SEVEN MILE RD & MARDOWROOK RD
MEADOWSROOK RD & HABERTI CT
SEVEN MILE RD & MARDOW RD
SEVEN MILE RD & MARDOW RD
SEVEN MILE RD & MARDY CT
SEVEN MILE RD & MARDY CT
SEVEN MILE RD & MARDY CT
SEVEN MILE RD & MARDOW RD
SEVEN WILE RD & MARDY CT
SEVEN MILE RD & MARDY RD
OPPOLLO ST & MARY CT
SEVEN MILE RD & MARDY RD
OPPOLLO ST & MARY CT
SEVEN MILE RD & MARDY RD
DAVENDER FIELD DR & MARY SELL ST
PARK LN & KARBERT DR
MARDY CR
SEVEN MILE RD & MARDY RD
NUCHTAFORE DR & MARY ELST
PARK LN & ANDETHALLE RD
AND ROFTHAULE RD
AND RAND RA MARY RD R
MARDY CRA DR & MARY RD</td><td>10 726a 11 727a 12 728a 13 728a 14 730a 15 730a 16 733a 17 734a 18 736a Run, NAWO 1 1 316p 2 317p 3 318p 4 318p 5 320p 6 321p 7 334p 8 742a 6 743a 5 744a 6 745a 7 747a Run, OWMC 1 3 322p 2 322p 3 324p 7 747a 8 328p 9 329p 11 320p 12 331p 13 320p 13 321p 13</td><td>16111 PAE VALLEY DR
CYTRESS POINT DR & COG HELL RD
CYTRESS POINT DR & LOG HELL RD
CYTRESS POINT DR & AUGUSTA CT
41114 CYTRESS POINT DR
BROADMOOR N & BROADMOOR CIR S
BROADMOOR NA & BROADMOOR CIR S
42523 Preshwick CIR
30
DELTA DR & E MORTHAULE TR
E MORTHAULE TR & MEADOW TR
40783 NORTHAULE TR
FINFELD CT & COMPANDOR CIR S
42530 DORTHAULE TR
40710 NORTHAULE TR
40710 NORTHAULE TR
40710 NORTHAULE TR
40720 NORTHAULE TR
50
CONTINUE TR & MEADOW TR
40730 NORTHAULE TR
50
CARMONT CIR & E ANANGR WOOD DR
MANOR WOOD DR & CAURMONT CIR E
CLARMONT CIR & & STONENDGE DR
40534 COACHWOOD CIR
52
NEWCASTLE CT & MANOR WOOD DR
MANOR WOOD DR & CAURMONT CIR E
CLARMONT CIR W & STONENDGE CT
18212 PARSHORE DR
4503 STONERDGE DR
4523 STONERDGE DR
4523 STONERDGE DR
4523 STONERDGE DR
4523 DINGHAMPTON CT
17455 RIDGE RD
18130 RIDGE RD
18140 RIDGE RD
18150 RIDGE RD
1</td><td>12 744 a 13 745 a AMERMAN R.n. CAME 1 401 p 3 404 p 4 405 p 3 404 p 4 405 p 5 406 p 6 407 p 7 409 p 8 12 p 9 413 p 10 416 p 13 417 p 14 418 p Run CAME 1 815 a 2 817 a 3 818 a 4 819 a 5 820 a 6 822 a 7 825 a 8 826 a 3 311 a 13 833 a Run JAMP 1 159 a 2 1200 p 3 1202 p 4 1205 p 3 1205 p 3 1205 p 3</td><td>MURDENY WAY & MURDENY GT
MURDENY WAY & RODEWOOD CT
49753 PARKSIDE DR
ELEMENTARY
DI
49643 NINE MILE RD W
ANKE MILE RD W & CHELSEA IN
CASTLEWOOD & MYSTIC FOREST
44482 CASTLEWOOD
20172 MYSTIC FOREST
20220 MYSTIC FOREST
20220 MYSTIC FOREST
44020 COTTISFORD ST
44020 COTTISFORD ST
44020 COTTISFORD ST
44020 COTTISFORD ST
44021 WINGATE DR
44051 WINGATE DR</td><td>2 3.59 p 3 401 p 4 400 p 5 414 p 6 422 p 7 424 p 8 426 p 9 429 p Fun. NAMO 1 1201 p 2 1205 p 3 1207 p 4 1214 p 5 1216 p 6 1217 p 7 1218 p 8 1221 p Run: A1MO 1 402 p 2 403 p 3 403 p 4 404 p 5 405 p 6 406 p 7 407 p 8 407 p 9 408 p 10 4.10 p 11 4.12 p 13 4.13 p 14 4.14 p 15 4.15 p 16 4.17 p 17 4.18 p 19 4.20 p</td><td>22252 VASILIOS CT
49805 KINKE MILE RD W
22266 HILSJOE CT
520 SOUTT ST
17139 STONEBROOK OR
44524 WHITE PINE CIR E
44070 DEEP HOLLOW CIR
06
47725 BELLAGIO
20190 WESTVIEW
20191 Equestion
49969 SEVEN MILE
1887E BAYBERRY
1887E BAYBERRY
1990 BELLAGIO DR
47509 BELLAGIO DR
21525 BECK RD
21525 BECK RD
20120 WESTVIEW DR
20120 WESTVIEW DR
20130 SPRINGFIELD DR
21525 BECK RD
4000 EIGHT MILE W
20458 WESTVIEW DR
20150 BELLAGIO DR
21525 BECK RD
1003 SPRINGFIELD CT
1003 SPRINGFIELD CT
1004 SPRINGFIELD CT
1005 SPRINGFIELD</td></t<> | MEADOWSROOK RD & HARBERT CT
SEVEN MILE RD & RERSON OR
STOKELEGH ST & SMOCK
OPPOLLO ST & FRY RD
OPPOLLO ST & FRY RD
OPPOLLO ST & MARLYN ST
SEVEN MILE RD & NORTHRDGE DR
CARDENE WAY & NORTHRDGE DR
SEVEN MILE RD & NORTHRDGE DR
SEVEN MILE RD & CORLINA DR
SEVEN MILE RD & WOOCREGE CT
WINTERGREEN CR & EIGHT MILE W
EIGHT MILE W & SPRING LN
DAVFELLE DR & CAMBRIOGE CT
33723 GOLFVEW DR
WINDRIDGE DR & WINDSOME DR
WINDRIDGE DR & WINDSOME DR
SEVEN MILE RD & WOOCREDE CT
SEVEN MILE RD & WOOCREDE CT
SEVEN MILE RD & MARDOWROOK RD
MEADOWSROOK RD & HABERTI CT
SEVEN MILE RD & MARDOW RD
SEVEN MILE RD & MARDOW RD
SEVEN MILE RD & MARDY CT
SEVEN MILE RD & MARDY CT
SEVEN MILE RD & MARDY CT
SEVEN MILE RD & MARDOW RD
SEVEN WILE RD & MARDY CT
SEVEN MILE RD & MARDY RD
OPPOLLO ST & MARY CT
SEVEN MILE RD & MARDY RD
OPPOLLO ST & MARY CT
SEVEN MILE RD & MARDY RD
DAVENDER FIELD DR & MARY SELL ST
PARK LN & KARBERT DR
MARDY CR
SEVEN MILE RD & MARDY RD
NUCHTAFORE DR & MARY ELST
PARK LN & ANDETHALLE RD
AND ROFTHAULE RD
AND RAND RA MARY RD R
MARDY CRA DR & MARY RD | 10 726a 11 727a 12 728a 13 728a 14 730a 15 730a 16 733a 17 734a 18 736a Run, NAWO 1 1 316p 2 317p 3 318p 4 318p 5 320p 6 321p 7 334p 8 742a 6 743a 5 744a 6 745a 7 747a Run, OWMC 1 3 322p 2 322p 3 324p 7 747a 8 328p 9 329p
 11 320p 12 331p 13 320p 13 321p 13 | 16111 PAE VALLEY DR
CYTRESS POINT DR & COG HELL RD
CYTRESS POINT DR & LOG HELL RD
CYTRESS POINT DR & AUGUSTA CT
41114 CYTRESS POINT
DR
BROADMOOR N & BROADMOOR CIR S
BROADMOOR NA & BROADMOOR CIR S
42523 Preshwick CIR
30
DELTA DR & E MORTHAULE TR
E MORTHAULE TR & MEADOW TR
40783 NORTHAULE TR
FINFELD CT & COMPANDOR CIR S
42530 DORTHAULE TR
40710 NORTHAULE TR
40710 NORTHAULE TR
40710 NORTHAULE TR
40720 NORTHAULE TR
50
CONTINUE TR & MEADOW TR
40730 NORTHAULE TR
50
CARMONT CIR & E ANANGR WOOD DR
MANOR WOOD DR & CAURMONT CIR E
CLARMONT CIR & & STONENDGE DR
40534 COACHWOOD CIR
52
NEWCASTLE CT & MANOR WOOD DR
MANOR WOOD DR & CAURMONT CIR E
CLARMONT CIR W & STONENDGE CT
18212 PARSHORE DR
4503 STONERDGE DR
4523 STONERDGE DR
4523 STONERDGE DR
4523 STONERDGE DR
4523 DINGHAMPTON CT
17455 RIDGE RD
18130 RIDGE RD
18140 RIDGE RD
18150 RIDGE RD
1 | 12 744 a 13 745 a AMERMAN R.n. CAME 1 401 p 3 404 p 4 405 p 3 404 p 4 405 p 5 406 p 6 407 p 7 409 p 8 12 p 9 413 p 10 416 p 13 417 p 14 418 p Run CAME 1 815 a 2 817 a 3 818 a 4 819 a 5 820 a 6 822 a 7 825 a 8 826 a 3 311 a 13 833 a Run JAMP 1 159 a 2 1200 p 3 1202 p 4 1205 p 3 1205 p 3 1205 p 3 | MURDENY WAY & MURDENY GT
MURDENY WAY & RODEWOOD CT
49753 PARKSIDE DR
ELEMENTARY
DI
49643 NINE MILE RD W
ANKE MILE RD W & CHELSEA IN
CASTLEWOOD & MYSTIC FOREST
44482 CASTLEWOOD
20172 MYSTIC FOREST
20220 MYSTIC FOREST
20220 MYSTIC FOREST
44020 COTTISFORD ST
44020 COTTISFORD ST
44020 COTTISFORD ST
44020 COTTISFORD ST
44021 WINGATE DR
44051 WINGATE DR | 2 3.59 p 3 401 p 4 400 p 5 414 p 6 422 p 7 424 p 8 426 p 9 429 p Fun. NAMO 1 1201 p 2 1205 p 3 1207 p 4 1214 p 5 1216 p 6 1217 p 7 1218 p 8 1221 p Run: A1MO 1 402 p 2 403 p 3
 403 p 4 404 p 5 405 p 6 406 p 7 407 p 8 407 p 9 408 p 10 4.10 p 11 4.12 p 13 4.13 p 14 4.14 p 15 4.15 p 16 4.17 p 17 4.18 p 19 4.20 p | 22252 VASILIOS CT
49805 KINKE MILE RD W
22266 HILSJOE CT
520 SOUTT ST
17139 STONEBROOK OR
44524 WHITE PINE CIR E
44070 DEEP HOLLOW CIR
06
47725 BELLAGIO
20190 WESTVIEW
20191 Equestion
49969 SEVEN MILE
1887E BAYBERRY
1887E BAYBERRY
1990 BELLAGIO DR
47509 BELLAGIO DR
21525 BECK RD
21525 BECK RD
20120 WESTVIEW DR
20120 WESTVIEW DR
20130 SPRINGFIELD DR
21525 BECK RD
4000 EIGHT MILE W
20458 WESTVIEW DR
20150 BELLAGIO DR
21525 BECK RD
1003 SPRINGFIELD CT
1003 SPRINGFIELD CT
1004 SPRINGFIELD CT
1005 SPRINGFIELD |
| Run. HHLD 1 3.22 p 3 3.22 p 6 3.24 p 7 3.30 p Run. KHLP 1 7.35 a 2 7.35 a 3 7.37 a 4 7.39 a 5 7.41 a 6 7.42 a 7 7.44 a 8.07 7.44 a 8.07 7.44 a 9.200 3.21 p 4 3.22 p 5 3.21 p 4 3.22 p 5 3.24 p 7 3.31 p Run PHILP 1 3.36 p 3 3.35 p 3 3.42 p 8 3.42 p 8 3.42 p 8 3.42 p 8 3.42 p<
 | CS
White Pries DR & BRAYDON CT
White Pries DR & BRAYDON CT
White Pries DR & BRAYDON CT
White Pries DR & VIOLET LN
IRVINE DR & VIOLET LN
IRVINE DR & VIOLET LN
IRVINE DR & MOORGATE ST
22220 ANNA MARIA CT
CS
White Pries DR & BRAYDON CT
White Pries DR & SUBALER DR
IRVINE DR & WOLET LN
IRVINE DR & WOLET LN
IRVINE DR & WOLET LN
IRVINE DR & WOLER DR
IRVINE DR & WOLET LN
IRVINE DR & WOLER DR
IRVINE DR & SUBALERSDE LN
STAKSTEAD RD & ELMSMERE DR
CH GWIDDEN DR S & DUNSANY RD
49696 Waterstone Este CR
42
43
WATERLAND DR & HILLSDE DR
Park Pace DR & WALLSDE DR
Park Pace DR & MALLSDE DR
Park Pace DR & MALERD W
45500 NINE MILE RD W
455000 NINE MILE RD W
455000 NINE MILE RD W
45500 | 16 342p 17 344p 18 345p 19 346p 20 347p 21 345p 22 349p 23 350p 24 352p 25 354p 26 355p Run. DMVP 1 723a 3 723a 3 725a 6 727a 7 728a 8 7.33a 10 7.34a 11 7.35a 12 7.43a 15 7.43a 16 7.42a 21 7.45a 22 7.45a 23 7.51a 24 7.52a 7 7.45a
 20 7.65a 21 7.45a 22 7.45a 23 7.51a 23 3.21p <td< td=""><td>MEADOWBROOK RD & HARBERT CT
SEVEN MALE RD & AERSON DR
STOKELEGH ST & SMOCK
OPPOLLD ST & FRY RD
OPPOLLD ST & FAY RD
OPPOLLD ST & MAXIYYI ST
SEVEN MALE RD & MORTHRDGE DR
CARDENE WAY & NORTHRDGE DR
SEVEN MALE RD & MORTHRDGE DR
SEVEN MALE RD & MORTHRDGE DR
SEVEN MALE RD & MORTHRDGE DR
SEVEN MALE RD & CORLINA DR
SEVEN MALE RD & MORTHVILLE RL DR
EIGHT MALE W & SPRING LN
DAVELLE DR & CARBANDOE CT
WANTERGEEN CR & EIGHT MALE W
EIGHT MALE W & SPRING LN
DAVELLE DR & CAMBANDOE CT
SEVEN MALE RD & WANDR DGE DR
SEVEN MALE RD & WANDR MOR
WANDRIDGE DR & FOWAY CT
SEVEN MALE RD & WANDR MOR
SEVEN MALE RD & MARSHIG CT
SEVEN MALE RD & M</td><td>10 726a 11 727a 12 728a 13 728a 14 730a 16 733a 17 734a 18 736a 17 734a 18 736a 17 734a 18 736a 11 316p 2 317p 3 318p 4 318p 5 320p 6 321p 7 334p 7 742a 4 743a 5 744a 6 745a 7 742a 4 743a 7 747a Run. 0000000 12 322p 3 323p 13 322p 3 323p 15 336p 15 336p 15</td><td>16111 PAE VALLEY DR
CYTRESS POINT DR & COG HELL RD
CYTRESS POINT DR & LOGUSTL CT
4111 CYTRESS POINT DR
BROADMOOR N & BROADMOOR CIR S
BROADMOOR N & BROADMOOR CIR S
BROADMOOR N & BROADMOOR CIR S
42523 Preshwick CIR
30
DELTA DR & E MORTHAULE TR
E MORTHAULE TR
4070 MORTHAUE TR
4070 MOR</td><td>12 744 a 13 745 a AMERMAN R.n. CAME 1 401 p 4 405 p 3 404 p 4 405 p 5 406 p 6 407 p 7 409 p 8 12 p 9 413 p 10 £14 p 11 416 p 12 416 p 13 417 p 14 418 p Run CAME 1 815 a 2 817 a 3 818 a 4 819 a 5 820 a 6 822 a 7 825 a 8 826 a 9 827 a 10 829 a 11 829 a 11 829 a 12 831 a 13 833 a Runt XXMP 1 1205 p 3</td><td>MURDENY WAY & MURDENY GT
MURDENY WAY & RODEWOOD CT
49753 PARKSIDE DR
ELEMENTARY
DI
40643 NINE MILE RD W
ANKE MILE RD W & CHELSEA IN
CASTLEWOOD & MYSTIC FOREST
44482 CASTLEWOOD
20172 MYSTIC FOREST
20220 MYSTIC FOREST
20220 MYSTIC FOREST
44020 COTTISFORD ST
44020 COTTISFORD ST
44020 COTTISFORD ST
44020 COTTISFORD ST
44020 COTTISFORD ST
44020 COTTISFORD ST
44021 COTTISFORD ST
44021 COTTISFORD ST
44021 COTTISFORD ST
44051 KINE MILE RD W
40501 COTTISFORD ST
4040 COTTISFORD ST
4050 COTTISFORD ST
40</td><td>2 3.59 p 3 401 p 4 400 p 5 414 p 6 422 p 7 424 p 8 426 p 9 429 p Fun. NAMO 1 1201 p 2 1205 p 3 1207 p 4 1214 p 5 1216 p 6 1221 p R.m. A1MO 1 402 p 2 403 p 3 403 p 4 404 p 5 405 p 6 406 p 7 407 p 8 407 p 9 409 p 10 4.10 p 12 4.12 p 13 4.13 p 19 4.20 p 20 4.27 p 20 4.27 p 20 4.27 p 13 8.13 a 3 8.21 a 5 8.22 a</td><td>22252 VASLIOS CT
49805 KINK MILE RD W
2226 HULSDE CT
520 SOUTT ST
17139 STONEBROOK OR
44524 WHITE PINE CIR E
44070 DEEP HOLLOW CIR
06
47725 BELLAGIO
20190 WESTVIEW
20181 Equestion
4999 SEVEN MILE
1887 BAYBERRY
1887 BAYBER
100 CT
1719 CRESTRADO CR
47500 BELLAGIO CR
47500 BELLAGIO CR
47500 BELLAGIO CR
47500 BELLAGIO CR
47500 BELLAGIO CR
47515 BELLAGIO CR
21525 BECK RD
21525 BECK RD
20120 WESTVIEW DR
20120 WESTVIEW DR
20120 WESTVIEW DR
20120 WESTVIEW DR
20130 SPRINGFIELD CR
1003 SPRINGFIELD CR
1004 SPRINGFIELD CR
1005 SPRINGFIELD CR
1005 SPRINGFIELD CR
1007 SPRINGFIELD CR
1008 SPRINGFIELD CR
1008 SPRINGFIELD CR
1008 SPRINGFIELD CR
1009 SPR</td></td<> | MEADOWBROOK RD & HARBERT CT
SEVEN MALE RD & AERSON DR
STOKELEGH ST & SMOCK
OPPOLLD ST & FRY RD
OPPOLLD ST & FAY RD
OPPOLLD ST & MAXIYYI ST
SEVEN MALE RD & MORTHRDGE DR
CARDENE WAY & NORTHRDGE DR
SEVEN MALE RD & MORTHRDGE DR
SEVEN MALE RD & MORTHRDGE DR
SEVEN MALE RD & MORTHRDGE DR
SEVEN MALE RD & CORLINA DR
SEVEN MALE RD & MORTHVILLE RL DR
EIGHT MALE W & SPRING LN
DAVELLE DR & CARBANDOE CT
WANTERGEEN CR & EIGHT MALE W
EIGHT MALE W & SPRING LN
DAVELLE DR & CAMBANDOE CT
SEVEN MALE RD & WANDR DGE DR
SEVEN MALE RD & WANDR MOR
WANDRIDGE DR & FOWAY CT
SEVEN MALE RD & WANDR MOR
SEVEN MALE RD & MARSHIG CT
SEVEN MALE RD & M | 10 726a 11 727a 12 728a 13 728a 14 730a 16 733a 17 734a 18 736a 17 734a 18 736a 17 734a 18 736a 11 316p 2 317p 3 318p 4 318p 5 320p 6 321p 7 334p 7 742a 4 743a 5 744a 6 745a 7 742a 4 743a 7 747a Run. 0000000 12 322p 3 323p 13 322p 3 323p 15 336p 15 336p 15
 | 16111 PAE VALLEY DR
CYTRESS POINT DR & COG HELL RD
CYTRESS POINT DR & LOGUSTL CT
4111 CYTRESS POINT DR
BROADMOOR N & BROADMOOR CIR S
BROADMOOR N & BROADMOOR CIR S
BROADMOOR N & BROADMOOR CIR S
42523 Preshwick CIR
30
DELTA DR & E MORTHAULE TR
E MORTHAULE TR
4070 MORTHAUE TR
4070 MOR | 12 744 a 13 745 a AMERMAN R.n. CAME 1 401 p 4 405 p 3 404 p 4 405 p 5 406 p 6 407 p 7 409 p 8 12 p 9 413 p 10 £14 p 11 416 p 12 416 p 13 417 p 14 418 p Run CAME 1 815 a 2 817 a 3 818 a 4 819 a 5 820 a 6 822 a 7 825 a 8 826 a 9 827 a 10 829 a 11 829 a 11 829 a 12 831 a 13 833 a Runt XXMP 1 1205 p 3
 | MURDENY WAY & MURDENY GT
MURDENY WAY & RODEWOOD CT
49753 PARKSIDE DR
ELEMENTARY
DI
40643 NINE MILE RD W
ANKE MILE RD W & CHELSEA IN
CASTLEWOOD & MYSTIC FOREST
44482 CASTLEWOOD
20172 MYSTIC FOREST
20220 MYSTIC FOREST
20220 MYSTIC FOREST
44020 COTTISFORD ST
44020 COTTISFORD ST
44020 COTTISFORD ST
44020 COTTISFORD ST
44020 COTTISFORD ST
44020 COTTISFORD ST
44021 COTTISFORD ST
44021 COTTISFORD ST
44021 COTTISFORD ST
44051 KINE MILE RD W
40501 COTTISFORD ST
4040 COTTISFORD ST
4050 COTTISFORD ST
40 | 2 3.59 p 3 401 p 4 400 p 5 414 p 6 422 p 7 424 p 8 426 p 9 429 p Fun. NAMO 1 1201 p 2 1205 p 3 1207 p 4 1214 p 5 1216 p 6 1221 p R.m. A1MO 1 402 p 2 403 p 3 403 p 4 404 p 5 405 p 6 406 p 7 407 p 8 407 p 9 409 p 10 4.10 p 12 4.12 p 13 4.13 p 19 4.20 p 20 4.27 p 20 4.27 p 20 4.27 p 13 8.13 a 3 8.21 a 5 8.22 a
 | 22252 VASLIOS CT
49805 KINK MILE RD W
2226 HULSDE CT
520 SOUTT ST
17139 STONEBROOK OR
44524 WHITE PINE CIR E
44070 DEEP HOLLOW CIR
06
47725 BELLAGIO
20190 WESTVIEW
20181 Equestion
4999 SEVEN MILE
1887 BAYBERRY
1887 BAYBER
100 CT
1719 CRESTRADO CR
47500 BELLAGIO CR
47500 BELLAGIO CR
47500 BELLAGIO CR
47500 BELLAGIO CR
47500 BELLAGIO CR
47515 BELLAGIO CR
21525 BECK RD
21525 BECK RD
20120 WESTVIEW DR
20120 WESTVIEW DR
20120 WESTVIEW DR
20120 WESTVIEW DR
20130 SPRINGFIELD CR
1003 SPRINGFIELD CR
1004 SPRINGFIELD CR
1005 SPRINGFIELD CR
1005 SPRINGFIELD CR
1007 SPRINGFIELD CR
1008 SPRINGFIELD CR
1008 SPRINGFIELD CR
1008 SPRINGFIELD CR
1009 SPR |
| Run. KHLD 1 320p 2 322p 3 322p 3 322p 3 322p 3 322p 3 322p 6 323p 7 330p Ran. KALP 1 735a 2 736a 3 7.37a 4 7.392 5 7.41a 6 7.42a 7 7.44a 8un. PHLD 1 3.19p 2 3.20p 3 3.21p 4 3.22p 5 3.23p 6 3.24p 7 7.45a Run. RHLP 1 7.37a 2 7.44a 3 7.45a Run. RHLP 1 3.32p 3 3.32p 3
 | CS White Pries DR & BRAYDON CT White Pries DR & WOLET LN IRVINE DR & WOLET LN IRVINE DR & WOLET LN IRVINE DR & MOORGATE ST 22220 ANNA MARIA CT CS White Pries DR & BRAYDON CT White Pries DR & SUBALER DR IRVINE DR & WOLET LN IRVINE DR & MOORGATE ST 22220 ANNA MARIA CT 42 GLEMMEL DR & ELMSMERE DR ELMSMERE DR & BLATLEFORD LN STAKSTEAD RD & ELMSMERE DR GRASMERE RD & BATLEFORD LN STAKSTEAD RD & ELMSMERE DR GRASMERE RD & BATLEFORD LN STAKSTEAD RD & ELMSMERE DR GLEMHEL DR & BATLEFORD LN STAKSTEAD RD & MAITERLAND DR Park Place DR & BATLEFORD LN STAKSTEAD RD & MATERLAND DR Park Place DR & BATLEFORD LR 22339 ROBERTS RD ROBERTS RD ROBERTS RD ROBERTS RD & AMBERLUND CT NINE MILE RD W & AMARERLAND DR HILLS DE DR & AMTERLAND DR HILLS DE MA & AMTERLAND DR HILLS DE DR & AMARERLUND CT NINE MILE RD W & AMARERLUND CT | 16 3 42 p 17 3 44 p 18 3 45 p 19 3 46 p 20 3 47 p 21 3 45 p 22 3 49 p 23 3 52 p 24 3 52 p 25
 3 54 p 26 3 55 p 7 7 28 a 8 7 30 a 10 7 34 a 11 7 35 a 12 7 36 a 13 7 33 a 10 7 34 a 11 7 35 a 15 7 40 a 16 7 42 a 17 7 43 a 18 7 45 a 19 7 45 a 20 7 45 a 21 7 45 a 22 7 85 a 23 7 51 a 24 7 52 a Run. EMMO 1 12 3 35 p 2 7 37 a 3
 | MEADOWBROOK RD & HARBERT CT
SEVEN MALE RD & REPSON DR
STOKELEGH ST & SMOCK
OPPOLLD ST & FRY RD
OPPOLLD ST & FRY RD
OPPOLLD ST & FRY RD
OPPOLLD ST & MARLYN ST
SEVEN MALE RD & MORTHRDGE DR
CARDENE WAY & NORTHRDGE DR
SEVEN MALE RD & MORTHRDGE DR
SEVEN MALE RD & MORTHRALE PL DR
41849 ERST MALE W
FALLBROOK CT & WOODCREEK BLVD
WOODCREEK BLVD & WOODREDGE CT
WAITERGREEN CR & EIGHT MALE W
EIGHT MALE W & SPRING LN
DAVELLE DR & CAMBRIDGE CT
SEVEN MALE RD & WAIDSOME DR
WINDRIDGE DR & SWIDSOME DR
SEVEN MALE RD & MEADOWROCK RD
SEVEN MALE RD & MARSENT CT
SEVEN MALE RD & MARSENT CT
SEVEN MALE RD & NORTHRIDGE DR
STOKELEGH ST & MARLYN ST
SEVEN MALE RD & NORTHRIDGE DR
SEVEN MALE RD & NORTHRIDGE DR
VALAGE REN DR & COUNTRY NOLL DR
NOGHTSFORD RD & WHITE HAVEN DR
WEATHERRELD DR & ANGHLEST
PARK LIN & RAVENDEN DR
NINGHTSFORD RD & WATTE HAVEN DR
WEATHERRELD DR & ANGHLEST
PARK LIN & RAVENDEN DR
NINGHTSFORD RD & MATTE HAVEN DR
WEATHERRELD DR & ANGHLEST
PARK LIN & RAVENDEN DR
NINGHTSFORD RD & WATTE HAVEN DR
WEATHERRELD DR & ANGENTSFORD RD
WEATHERRELD DR & AN | 10 7.26a 11 7.27a 12 7.28a 13 7.28a 14 7.30a 16 7.33a 17 7.34a 18 7.36a 17 7.34a 18 7.36a 10 7.37a 2 3.18p 4 3.18p 5 3.20p 6 3.21p 7 3.34p 7 7.42a 4 7.43a 5 7.42a 6 7.65a 7 7.47a Run. 0.00000 1 7.33a 7 7.47a Run. 0.000000 10 3.32p 4 7.33a 11 3.32p 12 3.32p 13 3.32p 14 3.35p 15 3.36p 16 7.33a
 | 16111 PAE VALLEY DR
CYTRESS POINT DR & COG HELL RD
CYTRESS POINT DR & LOGUSTA CT
4111 CYTRESS POINT DR
BROADMOOR N & BROADMOOR CR S
BROADMOOR N & BROADMOOR CR S
42523 Preshwek CR
30
DELTA DR & E MORTHAULE TR
E MORTHAULE TR
40470 MORTHAULE | 12 744 a 13 745 a AMERMAN R.n. CAME 1 401 p 4 405 p 3 404 p 4 405 p 4 405 p 4 405 p 6 407 p 7 409 p 8 12 p 9 413 p 10 £14 p 11 416 p 12 416 p 13 417 p 14 418 p Run CAME 1 815 a 2 817 a 3 818 a 4 819 a 5 820 a 6 822 a 7 825 a 8 826 a 9 827 a 10 829 a 11 829 a 11 829 a 11 829 a 12 1200 p 2 1200 p 3
 | MURDENY WAY & ANDERNY GT
MURDENY WAY & RODEWOOD CT
49753 PARKSIDE DR
ELEMENTARY
DI
40643 NINE MILE RD W
ANE MILE RD W & CHELSEA IN
CASTLEWOOD & MYSTIC FOREST
44482 CASTLEWOOD
20172 MYSTIC FOREST
20220 MYSTIC FOREST
20220 MYSTIC FOREST
44020 COTTISFORD ST
44020 COTTISFORD ST
44020 COTTISFORD ST
44020 COTTISFORD ST
44020 COTTISFORD ST
44021 COTTISFORD ST
4020 COTTISFORD ST
4020 COTTISFORD ST
4020 COTTISFORD ST
4020 COTTISFORD ST
4020 COTTISFORD ST
4020 COTTISFORD ST
4021 COTTISFORD ST
4021 COTTISFORD ST
4022 MINE MILE
03
39
390 FARBROOK
325 POGERS
540 FARBROOK
325 POGERS
540 FARBROOK
325 POGERS
777 THOFE
50 FORMSTC FOREST
2301 MYSTC FOREST
2301 MYSTC FOREST
2301 MYSTC FOREST
2305 MINESOROUGH
4445 STLEWOOD
2322 MINESTC FOREST
2305 MINESOROUGH
4445 STLEWOOD
2322 MINESTC FOREST
2305 MINESOROUGH
39
390 FARBROOK
325 POGERS
540 FARBROOK
325 POGERS
541 MYSTC FOREST
2301 MYSTC FOREST
2305 MINESOROUGH
4445 STLEWOOD
2325 MINESTC FOREST
2305 MINESOROUGH
4445 STLEWOOD
2325 MINESTC FOREST
2305 MINESOROUGH
4445 STLEWOOD
2325 MINESTC FOREST
2305 MINESOROUGH
4445 STLEWOOD
2325 MINESTC FOREST
2305 MINESOROUGH
4445 STLEWOOD
2305 MINESOROUGH
4445 STLEWOOD
2305 MINESOROUGH
4445 STLEWOOD
2445 STLEWOOD
2445 STLEWOOD
2445 STLEWOOD
2445 STLEWOOD
2445 STLEWOOD
2445 STLE | 2 3.59 p 3 401 p 4 400 p 5 414 p 6 422 p 7 424 p 8 426 p 9 429 p Fun. NAMO 1 1201 p 2 1205 p 3 1207 p 4 1214 p 5 1216 p 6 402 p 2 1207 p 4 1217 p 7 1218 p 8 1221 p R.m. A1MO 1 403 p 3 403 p 4 404 p 5 405 p 6 406 p 7 407 p 8 407 p 9 409 p 10 4.10 p 11 4.12 p 13 4.13 p 15 4.15 p 16 4.17 p 17 4.18 p 19 4.20 p
 | 22252 VASLIOS CT
49005 KINKE MILE RD W
2226 HULSDE CT
520 SOUTT ST
17130 STONEBROOK OR
44524 WHITE PINE CIR E
44070 DEEP HOLLOW CIR
06
47725 BELLAGIO
20190 WESTVIEW
21081 Equestion
49969 SEVEN MILE
18875 BAYBERRY
18841 HEATHER RIDGE
17919 CRESTBROOK
17477 MYSTIC VALLEY
10
20458 BECX RD
47530 BELLAGIO DR
47530 BELLAGIO DR
47530 BELLAGIO DR
47530 BELLAGIO DR
47530 BELLAGIO DR
47530 BELLAGIO CT
4003 FAVELIO CT
47515 BELLAGIO DR
47530 BELLAGIO CR
17515 BELLAGIO CR
21321 BECK RD
21321 BECK RD
20459 KESTVEW DR
20150 MAYBLRY PARK DR
20150 MAYBLRY PARK DR
20150 MAYBLRY PARK
49710 EGHT MILE W
20458 KESTVEW DR
20150 MAYBLRY PARK DR
20150 MAYBLRY PARK DR
20150 MAYBLRY PARK
49710 EGHT MILE W
20459 KESTVEW DR
20150 KESTVEW DR
20150 SPRINGFIELD CT
1003 SPRINGFIELD CT
47530 BELLAGIO DR
47530 BELLAGIO CR
47530 BELLAGIO CR
47530 BELLAGIO CT
21122 MAYBLRY PARK DR
20150 MAYBLRY PARK DR
20160 KESTVEW DR
20160 KESTVEW DR
20170 KESTVEW DR
20180 SPRINGFIELD CT
1003 SPRINGFIELD CT
47530 BELLAGIO DR
515 SPRINGFIELD CT
47530 BELLAGIO DR
2152 BECK RD
21321 BECK RD
21 |
| Bun. KHLD 1 320p 2 322p 3 322p 3 322p 3 322p 3 322p 3 322p 3 322p 6 324p 7 330p Run. KdLP 1 7.35a 3 7.37a 4 7.392 5 7.41a 6 7.42a 7 7.44a Run. PHILD 1 319p 2 320p 3 321p 4 322p 5 323p 6 7.41a 7 7.44a 7 331p Run. FHLP 1 335p 3 342p 8 342p 8 342p 8 342p 8 322
 | CS
White Prices DR & BRAYDON CT
White Prices DR & BRAYDON CT
White Prices DR & DERTRAM DR
VOLET, DK & BEALTER DR
EXTRONIC & BEALTAN
IRVINE DR & MOLET LN
IRVINE DR & MOLET LN
IRVINE DR & WOLET LN
IRVINE DR & MOLERSIDE LN
STAKTEAD RD & ELMSMERE DR
ELMSMERE DR & SUMMERSIDE LN
STAKTEAD RD & ELMSMERE DR
ELMSMERE DR & SUMMERSIDE LN
STAKTEAD RD & BATTLEFORD LN
CHGWIDDEN DR & S DURSAMY RD
GRASMERE RD & BATTLEFORD LN
CHGWIDDEN DR & B DURSAMY RD
GRASMERE RD & BATTLEFORD LN
STAKTEAD RD & SLUSSARE DR
GLENHILL DR & ELMSMERE DR
GLENHILL DR & BUTSLEFORD LN
STAKTEAD RD & S LUSSANY RD
GRASMERE RD & BATTLEFORD LN
STAKTEAD RD & S LUSSANY RD
GRASMERE RD & SCHASMY RD
GRASMERE RD & SCHASMY RD
GRASMERE RD & SCHASMY RD
GRASMERE RD & SCHASMY RD
GRASMERE DR DR & SCHASMY RD
GRASMERE RD A SCHASMY RD
GRASMERE DR DR & SCHASMERE DR
19
NNE MILE RD W & AMERGALE ST
NNE MILE RD W & AMERGALE ST
NME MILE RD W & AMERGALE ST
NME MILE RD W & | 16 342p 17 344p 18 345p 19 346p 20 347p 21 345p 22 345p 23 350p 24 352p 25 354p 26 355p 1 720a 2 721a 3 720a 2 721a 3
725a 6 727a 7 728a 8 733a 9 733a 10 7.34a 11 7.35a 12 7.43a 13 7.43a 16 7.42a 20 7.45a 21 7.45a 22 7.43a 18 7.44a 19 7.45a 21 7.45a 22 3.15p 23 3.15p 23 3.15p 23 3.20p 6 <
 | MEADOWBROOK RD & HARBERT CT
SEVEN MALE RD & RERSON DR
STOKELEGH ST & SMOCK
OPPOLLO ST & FRY RD
OPPOLLO ST & FRY RD
OPPOLLO ST & MARLYN ST
SEVEN MALE RD & MORTHRDGE DR
CARDENE WAY & MORTHRDGE DR
SEVEN MALE RD & MORTHRDGE DR
SEVEN MALE RD & MORTHRDGE DR
SEVEN MALE RD & GRISNOUD ST
GRISNOUD ST & MORTHVILLE RL DR
SEVEN MALE RD & CORLINA DR
SEVEN MALE RD & MORTHVILLE RL DR
SEVEN MALE RD & WORTHVILLE RL DR
SEGHT MALE W & SORTHVILLE RL DR
SEVEN MALE RD & WARDOWERE CT
WINTERGREEN CR & EIGHT MALE W
EIGHT MALE W & SPRING LN
DAVFELLE DR & CAMBRIDGE CT
SEVEN MALE RD & PERSON DR
SEVEN MALE RD & PERSON DR
SEVEN MALE RD & PERSON DR
STORELEGH ST & SMOCK
OPPOLLO ST & MAXWELL ST
STORELEGH ST & SMOCK
OPPOLLO ST & MARWELL ST
STORELEGH ST & MARLYN ST
SEVEN MALE RD & MARBERT CT
SEVEN MALE RD & MARBERT CT
SEVEN MALE RD & MARDOW DC
SEVEN MALE RD & MARDERT CT
SEVEN MALE RD & MARDERT RD
SEVEN MALE RD & MARDERT RD
NGGTTSFORD RD & MARTHERAVEN DR
WEATHERFELD DR & KANCHTSFORD RD
WEATHERFELD DR & KANCHTSFORD RD
WEATHE | 10 726a 11 727a 12 728a 13 728a 14 730a 15 730a 16 733a 17 734a 18 736a Run, NAWO 1 2 317p 3 318p 4 318p 5 320p 6 321p 7 334p 8 742a 6 743a 5 744a 6 745a 7 747a Run, OMMC 1 1 321p 2 322p 3 323p 1 322p 3 322p 1 322p 1 322p 1 330p 13 332p 14 335p 15 336p 13 3
 | 16111 PAE VALLEY DR
CYTRESS POINT DR & COG HELL RD
CYTRESS POINT DR & AUGUSTUL CT
41116 CYTRESS POINT DR
BROADMOOR N & BROADMOOR CR S
BROADMOOR N & BROADMOOR CR S
42523 Preshwelt CR
4024 CACHYOLE TR & MEADOW TR
40783 NORTH-YALLE TR
40470 NORTH-YALLE TR
50
CASSO SXI MAE RD
DELTA DR & E NORTH-YALLE TR
4070 NORTH-YALLE TR
50
CASSO NORTH-YALLE TR
50
CASSO NORTH-YALLE TR
50
CASSO SXI MAE RD
CLARMONT CR & STONENDOD CR
40534 COACHWOOD CR
40534 COACHWOOD CR
4053500 POINTE & MANOR WOOD DR
MANOR WOOD DR & CASSONS BLVD
CLARMONT CR W & STONENDGE CT
18212 PARSHORE DR
74NCSHORE DR & STONENDGE DR
40519 STONERDGE DR
40519 NORTH-CR & STONERDGE DR
40519 STONERDG | 12 744 a 13 745 a AMERMAN R.n. CAME 1 401 p 3 404 p 4 405 p 3 404 p 4 405 p 5 406 p 6 407 p 7 409 p 8 12 p 9 413 p 10 414 p 11 416 p 13 417 p 14 418 p Run CAME 1 815 a 2 817 a 3 818 a 4 819 a 5 820 a 6 822 a 7 825 a 8 826 a 9 821 a 10 829 a 11 829 a 11 829 a 12 831 a 2 1200 p 3 1202 p 1 1205 p 3
 | MURDENY WAY & RUDGENY GT
MURDENY WAY & RUDGENYOOD CT
43753 PARKSIDE DR
ELEMENTARY
D4
43643 NINE MILE RD W
ANKE MILE RD W & CHELSEA LN
CASTLEWOOD & MYSTIC FOREST
44082 CASTLEWOOD
20172 MYSTIC FOREST
20220 MYSTIC FOREST
WYSTIC FOREST & MICLEN CT
43628 COTTISFORD ST
COTTISFORD ST & COTTISFORD CT
4020 COTTISFORD ST
COTTISFORD ST & COTTISFORD CT
40213 WYNGATE DR
4020 COTTISFORD ST
COTTISFORD ST & COTTISFORD CT
40213 WYNGATE DR
4020 COTTISFORD ST
COTTISFORD ST & COTTISFORD CT
40213 WYNGATE DR
4020 COTTISFORD ST
COTTISFORD ST & COTTISFORD CT
402172 INTSTIC FOREST
4020 COTTISFORD ST
COTTISFORD ST
4020 COTTISFORD ST | 2 3.59 p 3 401 p 4 403 p 5 414 p 6 422 p 8 426 p 9 429 p Fun. NAMO 1 1201 p 2 1205 p 3 10201 p 4 1214 p 5 1216 p 6 1217 p 7 1218 p 8 1221 p 9 120 p 2 403 p 4 404 p 5 405 p 6 406 p 7 407 p 9 409 p 10 410 p 11 411 p 12 412 p 13 413 p | 22252 VASPLOS CT
49805 KINKE MILE RD W
2226 HULSDE CT
520 SOUTT ST
17139 STONEBROOK OR
18043 STONEBROOK OR
44524 WHITE PINE CIR E
44070 DEEP HOLLOW CIR
06
47755 BELLAGIO
20190 WESTVIEW
20181 Equestion
49969 SEVEN MILE
18837 BUYERRY
18841 HEATHER RIDGE
17919 CRESTBROOK
17477 MYSTIC VALLEY
10
20458 BECK RD
47503 BELLAGIO DR
47503 BELLAGIO DR
47503 BELLAGIO DR
47503 BELLAGIO DR
47503 BELLAGIO
DR
47503 BELLAGIO CT
47515 BELLAGIO DR
47509 BELLAGIO CT
47515 BELLAGIO DR
47509 BELLAGIO CT
47515 BELLAGIO DR
21323 BECK RD
21323 BECK RD
21323 BECK RD
21324 BECK RD
21323 BECK RD
21325 BECK RD
21324 BECK RD
21325 BECK RD
21324 BECK RD
21325 BECK RD
21325 BECK RD
21327 DEGHT MILE W
20963 MAYBURY PARK DR
20750 MAYBURY PARK DR
20750 MAYBURY PARK DR
20120 WESTVIEW DR
20120 WESTVIEW DR
20120 WESTVIEW DR
20130 SPRJWGFIELD DR
816 SPRJWGFIELD CT
4003 SPRJWGFIELD CT
4003 SPRJWGFIELD CT
4003 SPRJWGFIELD CT
1003 SPRJWGFIELD CT
47530 BELLAGIO DR
7155 BELLAGIO DR
20516 WESTVIEW DR
20520 BECK RD
21321 BECK RD
20350 WESTVIEW DR
20516 WESTVIEW DR
20516 WESTVIEW DR
20516 WESTVIEW DR
20520 BEJLAGIO DR
71755 BELLAGIO DR
71757 BELAGIO DR
71757 BELAGIO DR
71757 BELAGIO DR
71757 BELAGIO DR
71757 BELAGIO DR
71757 BELA |
| Run. HHLD 1 320p 2 322p 3 322p 3 322p 3 322p 3 322p 3 322p 3 322p 6 324p 7 330p Run. KdLP 1 735a 2 7.35a 3 7.37a 4 7.392 5 7.41a 6 7.42a 7 7.44a Run. PHLP 1 3.19p 2 3.23p 3 3.21p 4 3.22p 6 3.24p 7 7.45a 4 7.47a 5 7.48a Run. FHLP 1 3.36p 3 3.42p 8 3.42p 8 3.42p 8
 | CS White Prices DR & BRAYDON CT White Prices DR & BRAYDON CT White Prices DR & BRAYDON CT White Prices DR & VIOLET LN IRVINE DR & VIOLET LN IRVINE DR & VIOLET LN IRVINE DR & MOORGATE ST 22220 ANNA MARIA CT CS White Prices DR & BRAYDON CT White Prices DR & BLANSMERE DR ELMSMERE DR & SULLER DR ELMSMERE DR & SULMAERSIDE LN STANSTEAD RD & ELMSMERE DR ELMSMERE DR & BATHLEFORD LN CHIGMIDDEN DR S & DUNSANY RD 49595 Waterstone Este CR 42 49595 Waterstone Este CR 42 49595 Waterstone Este CR 43 WATERLAND DR & HILLSIDE DR Park Place DR & BATLEFORD LN STANSTEAD RD & ELMSMERE DR GLEN-FILL DR & ABLLISIDE DR Park Place DR & MATERLAND DR 43200 NINE MILE RD W 45200 NINE MILE RD W 45500 NINE MILE RD W 45000 NIN MITE PRICE DR 45000 NIN MITE | 16 342p 17 344p 18 342p 19 346p 20 347p 21 345p 22 349p 23 352p 24 352p 25 354p 26 355p Run. DMVPP 1 723a 3 723a 4 725a 5
 726a 6 727a 7 728a 8 7.30a 9 7.33a 10 7.4a 11 7.35a 12 7.46a 15 7.45a 16 7.42a 21 7.45a 22 7.51a 23 7.51a 24 7.52a 25 3.15p 3 3.21p 2 3.21p 3 7.43a 10 3.22p 8 3.21p 11
 | MEADOWBROOK RD & HARBERT CT
SEVEN MALE RD & RERSON DR
STOKELEGH ST & SMOCK
OPPOLLO ST & FRY RD
OPPOLLO ST & FRY RD
OPPOLLO ST & MARLYN ST
SEVEN MALE RD & MORTHYNST
SEVEN MALE RD & MORTHYNST
SEVEN MALE RD & MORTHYNST
SEVEN MALE RD & MORTHYNLE RL DR
SEVEN MALE RD & WANDR DGE CT
WINTERGREEN CR & EICHT MALE W
EIGHT MALE W & SPRING LN
DAYFELLE DR & CAMBRIDGE CT
SEVEN MALE RD & PERSON DR
SEVEN MALE RD & MADOWROOK RD
MEDORDOK RD & MARSERT CT
SEVEN MALE RD & PERSON DR
STOKELEGH ST & SMOCK
OPPOLLD ST & MARVELL ST
STOKELEGH ST & MARVELL ST
STOKELEGH ST & MARVELL ST
STOKELEGH ST & MARVELL ST
PARC LN & ANDER DR & COUNTRY ROD
OPPOLLD ST & MARVELL ST
PARC IN & ANDER DR
MORTSFORD RD & MARBERT UN
SEVEN MALE RD & MARBURY ND
OPPOLLD ST & MARVELL ST
PARC LN & ANDERNA DR
NOGHTSFORD RD & MARBURY ND
SEVEN MALE RD ND R & CONSTRY KNOLL DR
ADDY CILLAGE RUN DR & MARBURY ND
SEVEN MARBURY OR & CONSTRY KNOLL DR
ADDY CILLAGE RUN DR & MARBURY ND
SEVEN MARBURY OR & CONSTRY KNOLL DR
ADDY CILLAGE RUN DR & CONSTRY KNOLL DR
ADDY CANNOOD DR
VALAGE RU | 10 7.26a 11 7.27a 12 7.28a 13 7.28a 14 7.30a 16 7.33a 17 7.34a 18 7.36a 17 7.34a 18 7.36a 10 3.16p 2 3.17p 3 3.18p 4 3.18p 5 3.20p 6 3.21p 7 3.34p 7 7.43a 5 7.44a 6 7.45a 7 7.47a 8 3.22p 3 3.23p 4 3.22p 3 3.23p 10 3.32p 11 7.33a 3 7.32p 6 3.36p 7 3.32p 11 7.31a 12 7.31a 13 7.32p
 | 16111 PAE VALLEY DR
CYTRESS POINT DR & COG HELL RD
CYTRESS POINT DR & ALQUEH MIS DR
15047 J.ptrz HILL DR
CYTRESS POINT DR
BROADMOOR N & BROADMOOR CIR S
BROADMOOR N & BROADMOOR CIR S
BROADMOOR N & BROADMOOR CIR S
42523 Preshwek CIR
30
DELTA DR & E MORTHAULE TR
E MORTHAULE TR
40470 MORTHAUTHAUTHAUTHAUTHAUTHAUTHAUTHAUTHAUTHAU | 12 744 a 13 745 a AMERMAN R.n. CAME 1 401 p 3 404 p 4 405 p 3 404 p 4 405 p 5 406 p 6 407 p 7 409 p 8 12 p 9 413 p 10 416 p 13 417 p 14 418 p Run CAME 1 815 a 2 817 a 3 818 a 4 819 a 5 820 a 6 822 a 7 825 a 8 826 a 8 826 a 10 829 a 11 833 a Run JAMP 1 159 a 2 1200 p 3 1200 p 3 1200 p 3 1200 p 3
 | MURDENY WAY & RUDGENY GT
MURDENY WAY & RUDGENYOOD CT
43753 PARKSIDE DR
ELEMENTARY
DI
43643 NINE MILE PO W A CHELSEA IN
CASTLEWOOD & MYSTIC FOREST
44080 CASTLEWOOD
20172 MYSTIC FOREST
20175 FOREST & MULEAN CT
44080 COTTISFORD ST
4000 COTTISFORD ST
4000 COTTISFORD ST
4000 COTTISFORD ST
4000 COTTISFORD ST
4000 COTTISFORD ST
4001 COTTISFORD ST
4002 COTTISFORD ST
4002 COTTISFORD ST
4000 COTISFORD ST
4000 COTTISFORD ST
4000 | 2 3.59 p 3 401 p 4 400 p 5 414 p 6 422 p 7 424 p 8 426 p 9 429 p Fun. NAMO 1 1201 p 2 1206 p 3 10207 p 4 1214 p 5 1216 p 6 1217 p 7 1218 p 8 1221 p 9 1207 p 4 403 p 4 404 p 5 405 p 6 406 p 10 411 p 12 412 p 13 413 p 15 416 p 16 417 p 17 418 p | 22252 VASPLOS CT
49005 KINKE MILE RD W
2226 HULSDE CT
520 SOUTT ST
17130 STONEBROOK OR
44524 WHITE PINE CIR E
44070 DEEP HOLLOW CIR
06
47725 BELLAGIO
20190 WESTVIEW
20191 Equestion
4999 SEVEN MILE
1887 BAYBERY
1887 BAYBERY
199 CRESTBROOK
1747 MYSTIC VALLEY
10
2045 BECX RD
4750 BELLAGIO DR
4750 BELLAGIO DR
4750 BELLAGIO DR
4750 BELLAGIO DR
4750 BELLAGIO DR
1003 SPRIVEN DR
20120 WESTVEW DR
20120 WESTVEW DR
20120 WESTVEW DR
20120 WESTVEW DR
20120
WESTVEW DR
20130 SPRIVGFIELD CT
1003 SPRIVGFIELD CT
1003 SPRIVGFIELD CT
1003 SPRIVGFIELD CT
1003 SPRIVGFIELD CT
47505 BELLAGIO DR
20150 WESTVEW DR
20160 WESTVEW DR
201 |
| Run. HHLD 1 320p 2 322p 3 322p 3 322p 3 322p 3 322p 3 322p 3 322p 6 328p 7 330p Run. KMLP 1 735a 2 735a 3 7.37a 4 7.39a 5 7.41a 6 7.42a 7 7.44a Run. PHLP 1 3.19p 2 3.20p 3 3.21p 4 3.22p 6 3.24p 7 3.31p Run. RvittD 1 3.36p 3 3.42p 8 3.42p 8 3.42p 8 3.42p 8 3.42p 8
 | C5 White Proes DR & BRAYDON CT White Proes DR & BRAYDON CT White Proes DR & BRAYDON CT RYINE DR & VIOLET LN HRVINE DR & VIOLET LN HRVINE DR & MOORGATE ST 22220 ANNA MARIA CT C6 White Proes DR & BRAYDON CT White Proes DR & SULLER DR HOWE DR S & DUNSANY RD GRASHERE RD & BATLEFORD LN STANSTEAD RD & ELMSMERE DR GLENMILL DR & ELMSMERE DR GLENMILL DR & BUNSANY RD GRASHERE RD & BATLEFORD LN STANSTEAD RD & FLILSIDE DR Park Pace DR & MAILERDN DR Park Pace DR & MAILERDN DR Park Pace DR & MAILERDN DR
 | 16 342p 17 344p 18 342p 18 345p 19 346p 20 347p 21 345p 22 349p 23 350p 24 352p 25 354p 26 3557 27 721a 3 723a 4 725a 5 726a 6 727a 7 728a 8 730a 9 733a 10 734a 11 735a 12 736a 13 743a 15 743a 16 742a 17 743a 18 744a 19 745a 20 765a 317p 316p 2 321p 7 322p 8 321p 9 732a 1 315p
 | MEADOWBROOK RD & HARBERT CT
SEVEN MALE RD & REPSON DR
STOKELEGH ST & SMOCK
OPPOLLD ST & FRY RD
OPPOLLD ST & FRY RD
OPPOLLD ST & MARLYN ST
SEVEN MALE RD & MORTHRUSE DR
SEVEN MALE RD & CORLINA DR
SEVEN MALE RD & MORTHRUSE DR
SEVEN MALE RD & MORTHRULE PL DR
SEVEN MALE RD & MORTHRULE PL DR
41849 EGHT MALE W & MORTHRULE PL DR
41849 EGHT MALE W & MORTHRULE PL DR
41849 EGHT MALE W & SORTHRULE PL DR
41849 EGHT MALE W & SORTHRULE PL DR
41849 EGHT MALE W & SORTHRULE PL DR
41849 EGHT MALE W & SPRING LN
DAVELLE DR & CAMBRIDGE CT
WINTERGREEN CR & EIGHT MALE W
EIGHT MALE W & SPRING LN
DAVELLE DR & CAMBRIDGE CT
SEVEN MALE RD & PERSON DR
SEVEN MALE RD & MACDOWROOK RD
MEADOWBROOK RD & MARSERT CT
SEVEN MALE RD & PERSON DR
STOKELEGH ST & MACUNIN ST
SEVEN MALE RD & MEADOWROOK RD
MEADOWBROOK RD & NARSERT CT
SEVEN MALE RD & NORTHRIDGE DR
SEVEN MALE RD & NORTHRIDGE DR
SEVEN MALE RD & NORTHRIDGE DR
CARDENE WAY & NORTHRIDGE DR
CARDENE WAY & NORTHRIDGE DR
CARDENE WAY & NORTHRIDGE DR
SEVEN MALE RD & NORTHRIDGE DR
CARDENE WAY & NORTHRIDGE DR
SEVEN MALE RD & MACHTE ALAEN DR
WEATHERREID DR & MACHTE ALAEN DR
WEATHERREID DR & MACHTE ALAEN DR
WEATHERREID DR & MACHTE NADR
WEATHERREID DR & MACHTE NADR
WEATHEREREID DR & MACHTE NADR
WEATHERREID DR & M | 10 7.26a 11 7.27a 12 7.28a 13 7.28a 14 7.30a 16 7.33a 17 7.34a 18 7.36a 19 7.67a 10 3.16p 2 3.17p 3 3.18p 4 3.18p 5 3.20p 6 3.21p 7 3.34p 7 7.42a 6 7.45a 7 7.42a 6 7.45a 7 7.42a 6 7.45a 7 7.47a 8 7.42a 6 7.55a 10 3.22p 3 3.23p 12 3.32p 13 3.32p 14 3.35p 15 3.36p 10 7.41a 12 7.44a
 | 16111 PAE VALLEY DR
CYTRESS POINT DR & COG HELL RD
CYTRESS POINT DR & ALQUEN HIS DR
15047 J.ptter HIS DR
CYTRESS POINT DR
BROADMOOR N & BROADMOOR CIR S
BROADMOOR N & BROADMOOR CIR S
BROADMOOR N & BROADMOOR CIR S
42523 Preshwek CIR
30
DELTA DR & E MORTHAULE TR
E MORTHAULE TR
40470 MORTHAULE TR
FARFELD CT & COACAWOOD CIR
40544 COACHWOOD CIR
874 CENTER ST N
30
43560 SXI MALE RD
DELTA DR & E MORTHAULE TR
FARFELD CT & COACHWOOD CIR
40544 COACHWOOD CIR
874 CENTER ST N
30
43560 SXI MALE RD
DELTA DR & E MORTHAULE TR
FARFELD CT & COACHWOOD CIR
4070 NORTHAULE TR
40470 NORTHAULE TR
FARFELD CT & COACHWOOD CIR
40534 COACHWOOD CIR
40535 COACHWOOD CIR
40534 COACHWOOD CIR
40535 COACHWOOD CIR
40534 COACHWOOD CIR
40535 COACHWOOD CIR
4 | 12 744 a 13 745 a AMERIMAN R.n. CAME 1 401 p 4 405 p 3 413 p 10 414 p 11 415 p 12 416 p 13 417 a 13 817 a 3 817 a 1
 | MURDENY WAY & MURDENY GT
MURDENY WAY & MURDENY GT
A9753 PARKSIDE DR | 2 3.59 p 3 401 p 4 400 p 5 414 p 6 422 p 7 424 p 8 426 p 9 429 p Fun. NAMO 1 1201 p 2 1205 p 3 10207 p 4 1214 p 5 1216 p 6 1217 p 7 1218 p 8 1221 p 9 1207 p 4 403 p 4 404 p 5 405 p 6 406 p 10 4.10 p 11 4.12 p 13 4.13 p 14 4.14 p 15 4.15 p 16 8.20 a <tr< td=""><td>22252 VASUOS CT
49005 KINKE MILE RD W
2226 HULSDE CT
520 SOUTT ST
17130 STONEBROOK OR
44524 WHITE PINE CIR E
44070 DEEP HOLLOW CIR
06
47725 BELLAGIO
20190 WESTVIEW
20191 Equestion
4999 SEVEN MILE
1887 BAYBERRY
1887 BAYBER
100 2005 BECK RD
47530 BELLAGIO DR
47530 BELLAGIO DR
47530 BELLAGIO DR
47530 BELLAGIO DR
47530 BELLAGIO DR
1003 SPRIVER DR
20120 WESTVEW DR
20120 WESTVEW DR
20120 WESTVEW DR
20120 WESTVEW DR
20120 WESTVEW DR
20120 WESTVEW DR
20130 SPRIVGFIELD DR
21525 BECK RD
4000 EIGHT MILE W
20458 WESTVEW DR
20130 WESTVEW DR
20150 WESTVEW</td></tr<> | 22252 VASUOS CT
49005 KINKE MILE RD W
2226 HULSDE
CT
520 SOUTT ST
17130 STONEBROOK OR
44524 WHITE PINE CIR E
44070 DEEP HOLLOW CIR
06
47725 BELLAGIO
20190 WESTVIEW
20191 Equestion
4999 SEVEN MILE
1887 BAYBERRY
1887 BAYBER
100 2005 BECK RD
47530 BELLAGIO DR
47530 BELLAGIO DR
47530 BELLAGIO DR
47530 BELLAGIO DR
47530 BELLAGIO DR
1003 SPRIVER DR
20120 WESTVEW DR
20120 WESTVEW DR
20120 WESTVEW DR
20120 WESTVEW DR
20120 WESTVEW DR
20120 WESTVEW DR
20130 SPRIVGFIELD DR
21525 BECK RD
4000 EIGHT MILE W
20458 WESTVEW DR
20130 WESTVEW DR
20150 WESTVEW |
| Run. IMHLD 1 320p 2 322p 3 322p 3 322p 3 322p 3 322p 3 322p 3 322p 6 328p 7 330p Run. KMLP 1 735a 2 7.35a 3 7.37a 4 7.39a 5 7.41a 6 7.42a 7 7.44a Run. PHLD 1 3.19p 2 3.23p 6 3.24p 7 3.31p Run. RMIC 1 3.36p 3 3.42p 8 3.42p 8 3.42p 8 3.42p 8 3.42p 8 3.42p 8 3.22p 1
 | CS
White Press DR & BRAYDON CT
White Press DR & BRAYDON CT
White Press DR & BRAYDON CT
White DR & VIOLET LN
IRVINE DR & VIOLET LN
IRVINE DR & MOORGATE ST
22220 ANNA MARIA CT
CS
White Press DR & BRAYDON CT
White Press DR & SUMMERSIDE UN
STANSTEAD RD & ELMSMERE DR
ELMSMERE DR & SUMMERSIDE UN
STANSTEAD RD & ELMSMERE DR
21168 STANSTEAD RD
GRASMERE RD & BATTLEFORD LN
CHIGWIDDEN DR & B DURSANY RD
GRASMERE RD & BATTLEFORD LN
CHIGWIDDEN DR & B DURSANY RD
GRASMERE RD & BATTLEFORD LN
CHIGWIDDEN DR & B LIMSMERE DR
24
43
WATERLAND DR & HILLSIDE DR
Park Pace DR & Park Place CT
ROBERTS RD & Appletrooke DR
22339 ROBERTS RD
43
43
43
43
43
43
43
43
43
43
 | 16 3 42 p 17 3 44 p 18 3 45 p 19 3 46 p 20 3 47 p 21 3 45 p 22 3 45 p 23 3 50 p 24 3 52 p 25 3 54 p 26 3 55 p 27 7 23 a 2 7 27 a 3 7 22 a 4 7 25 a 5 7 26 a 6 7 27 a 7 7 28 a 9 7 33 a 9 7 33 a 10 7 43 a 11 7 35 a 12 7 43 a 13 7 43 a 14 7 38 a 15 7 43 a 16 7 42 a 17 7 43 a 18 7 44 a 19 7 45 a 21 7 43 a 22 7 49 a 23 3 15 p 2 3 16 p 3 3
 | MEADOWBROOK RD & HARBERT CT
SEVEN MALE RD & RERSON DR
STOKELEGH ST & SMOCK
OPPOLLD ST & FRY RD
OPPOLLD ST & FRY RD
OPPOLLD ST & MARLYN ST
SEVEN MALE RD & MORTHRUSE DR
CARDENE WAY & NORTHRUSE DR
SEVEN MALE RD & MORTHRUSE DR
SEVEN MALE RD & MORTHRULE PL
RE RD & CORLINA DR
SEVEN MALE RD & MORTHRULE PL
RE RD & CORLINA DR
SEVEN MALE RD & MORTHRULE PL
RE RD & MORTHRULE PL
BE SEVEN MALE RD & MORTHRULE PL
CARDENE WAY & NORTHRULE PL
CREEDER CT & WOODCREEK BLVD
WOODCREEK BLVD & WOODREDGE CT
WINTERGREEN CR & EIGHT MALE W
EIGHT MALE W & SPRING LN
DAYFELLE DR & CARBADOR CT
SEVEN MILE RD & WAXDROME DR
WADRIDGE DR & SPRING LN
DAYFELLE DR & CARBADOR CT
SEVEN MILE RD & WAXDROME DR
WADRIDGE DR & SPRING LN
DAYFELED S & MAXDROME DR
WADRIDGE DR & FORWAY CT
SEVEN MILE RD & WAXDROME DR
WADRIDGE DR & SINCE
OPPOLLD ST & MAXDRIDGE DR
SEVEN MILE RD & MARDERT CT
SEVEN MILE RD & MARDERT DR
NYGHTSFORD RD & MARTHRIDGE DR
CARDENE WAY & NORTHRIDGE DR
CARDENE WAY & NORTHRIDGE DR
CARDENE WAY & NORTHRIDGE DR
MARDERFELD DR & MARDERT DR
NYGHTSFORD RD & MARTHRIDGE DR
SEVEN MILE RD & MARDERT ND
WEATHERFELD DR & MARDERT MARDER
MARDERFELD DR & MARDERT DR
NYGHTSFORD RD & MARTE HAVEN DR
WEATHERFELD DR & MARDERT DR
NYGHTSFORD RD & WATTE HAVEN DR
WEATHERFELD DR & MARDERT DR
SCENC HARBOUR DR & CONTTRY INDUL DR
ADDY CILL & REVELLEY WAY
17026 ANDY CR
17076 ANDY CR
1576 RIPPLING LN
SCENC HARBOUR DR & CONT | 10 7.26a 11 7.27a 12 7.28a 13 7.28a 14 7.30a 16 7.33a 17 7.34a 18 7.36a 17 7.34a 18 7.36a 10 3.16p 2 3.17p 3 3.18p 4 3.18p 5 3.20p 6 3.21p 7 3.34p 7 7.42a 4 7.43a 5 7.42a 4 7.43a 5 7.42a 4 7.43a 5 7.42a 6 7.42a 7 7.47a 8 7.22p 3 3.22p 3 3.22p 3 3.22p 1 3.22p 1 3.32p 1 3.33p <td< td=""><td>16111 PAE VALLEY DR
CYTRESS POINT DR & COG HELL RD
CYTRESS POINT DR & ALQUEH MIS DR
15047 J.ptter HIS DR
CYTRESS POINT DR & AUGUSTA CT
4111 CYTRESS POINT DR
BROADMOOR N & BROADMOOR CIR S
BROADMOOR N & BROADMOOR CIR S
42523 Preshwick CIR
30
DELTA DR & E MORTHAULE TR
E MORTHAULE TR & MEADOW TR
40783 MORTHAULE TR
64701 MORTHAULE TR
64701 MORTHAULE TR
64701 MORTHAULE TR
64701 MORTHAULE TR
74701 MORTHAULE TR
74702 MORTHAULE TR
74702 MORTHAULE TR
74702 MORTHAULE TR
74703 MORTHAULE TR
74704 MORTHAULE TR
75704 MORTHAULE TR
75704</td><td>12 744 a 13 745 a AMERIMAN R.n. CAME 1 401 p 2 402 p 3 404 p 4 405 p 4 405 p 6 407 p 7 409 p 8 412 p 9 413 p 10 414 p 11 416 p 12 416 p 13 417 p 14 418 p Run CAME 1 815 a 2 817 a 3 818 a 4 820 a 6 822 a 7 825 a 9 827 a 10 829 a 11 153 a 13 833 a Run JAMP 1 1500 p 3 1200 p 3 1200 p 3 1200 p 3 1200 p 3<!--</td--><td>MURDENY WAY & RUDGENY OCD
MURDENY WAY & RUDGENYOOD CT
43753 PARKSIDE DR</td><td>2 3.59 p 3 401 p 4 403 p 5 414 p 6 422 p 8 426 p 9 429 p Fun. MAMO 1 1201 p
 2 1205 p 3 1207 p 4 1214 p 5 1216 p 6 1217 p 7 1218 p 8 1217 p 7 1218 p 8 1217 p 7 1218 p 8 1219 p 9 1221 p Run: A1MO 1 402 p 2 403 p 3 403 p 4 404 p 5 405 p 6 406 p 7 407 p 9 403 p 10 410 p 11 411 p 12 819 p 10 410 p 11 812 a <</td><td>22252 VASPLOS CT
49005 KINKE MILE PD W
2226 HULSOPE CT
920 SOUTT ST
17130 STONEBROOK OR
44524 WHITE PINE CIR E
44070 DEEP HOLLOW CIR
06
47725 BELLAGIO
20490 WESTVIEW
21081 Equestrum
49969 SEVEN MILE
18827 BAVBERRY
18837 BAVBERRY
1990 CRESTBROOK
174750 BELLAGIO DR
1003 SRAVELLO CT
47503 BELLAGIO DR
48000 EIGHT MILE W
20458 WESTVEW DR
20120 WESTVEW DR
20130 SPRINGFIELD CT
47503 BELLAGIO DR
1003 SPRINGFIELD DR
816 SPRINGFIELD DR
816 SPRINGFIELD DR
816 SPRINGFIELD DR
816 SPRINGFIELD DR
816 SERNINGFIELD CT
1003 SPRINGFIELD CT
1003 SPRINGFIELD</td></td></td<> | 16111 PAE VALLEY DR
CYTRESS POINT DR & COG HELL RD
CYTRESS POINT DR & ALQUEH MIS DR
15047 J.ptter HIS DR
CYTRESS POINT DR & AUGUSTA CT
4111 CYTRESS POINT DR
BROADMOOR N & BROADMOOR CIR S
BROADMOOR N & BROADMOOR CIR S
42523 Preshwick CIR
30
DELTA DR & E MORTHAULE TR
E MORTHAULE TR & MEADOW TR
40783 MORTHAULE TR
64701 MORTHAULE TR
64701 MORTHAULE TR
64701 MORTHAULE TR
64701 MORTHAULE TR
74701 MORTHAULE TR
74702 MORTHAULE TR
74702 MORTHAULE TR
74702 MORTHAULE TR
74703 MORTHAULE TR
74704 MORTHAULE TR
75704 | 12 744 a 13 745 a AMERIMAN R.n. CAME 1 401 p 2 402 p 3 404 p 4 405 p 4 405 p 6 407 p 7 409 p 8 412 p 9 413 p 10 414 p 11 416 p 12 416 p 13 417 p 14 418 p Run CAME 1 815 a 2 817 a 3 818 a 4 820 a 6 822 a 7 825 a 9 827 a 10 829 a 11 153 a 13 833 a Run JAMP 1 1500 p 3 1200 p 3 1200 p 3 1200 p 3 1200 p 3 </td <td>MURDENY WAY & RUDGENY OCD
MURDENY WAY & RUDGENYOOD CT
43753 PARKSIDE DR</td> <td>2 3.59 p 3 401 p 4 403 p 5 414 p 6 422 p 8 426 p 9 429 p Fun. MAMO 1 1201 p 2 1205 p 3 1207 p 4 1214 p 5 1216 p 6 1217 p 7 1218 p 8 1217 p 7 1218 p 8 1217 p 7 1218 p 8 1219 p 9 1221 p Run: A1MO 1 402 p 2 403 p 3 403 p 4 404 p 5 405 p 6 406 p 7 407 p 9 403 p 10 410 p 11 411 p 12 819 p 10 410 p 11 812 a <</td> <td>22252 VASPLOS CT
49005 KINKE MILE PD W
2226 HULSOPE CT
920 SOUTT ST
17130 STONEBROOK OR
44524 WHITE PINE CIR E
44070 DEEP HOLLOW CIR
06
47725 BELLAGIO
20490 WESTVIEW
21081 Equestrum
49969 SEVEN MILE
18827 BAVBERRY
18837 BAVBERRY
1990 CRESTBROOK
174750 BELLAGIO DR
1003 SRAVELLO CT
47503 BELLAGIO DR
48000 EIGHT MILE W
20458 WESTVEW DR
20120 WESTVEW DR
20130 SPRINGFIELD CT
47503 BELLAGIO DR
1003 SPRINGFIELD DR
816 SPRINGFIELD DR
816 SPRINGFIELD DR
816 SPRINGFIELD DR
816 SPRINGFIELD DR
816 SERNINGFIELD CT
1003 SPRINGFIELD CT
1003 SPRINGFIELD</td>
 | MURDENY WAY & RUDGENY OCD
MURDENY WAY & RUDGENYOOD CT
43753 PARKSIDE DR | 2 3.59 p 3 401 p 4 403 p 5 414 p 6 422 p 8 426 p 9 429 p Fun. MAMO 1 1201 p 2 1205 p 3 1207 p 4 1214 p 5 1216 p 6 1217 p 7 1218 p 8 1217 p 7 1218 p 8 1217 p 7 1218 p 8 1219 p 9 1221 p Run: A1MO 1 402 p 2 403 p 3 403 p 4 404 p 5 405 p 6 406 p 7 407 p 9 403 p 10 410 p 11 411 p 12 819 p 10 410 p 11 812 a < | 22252 VASPLOS CT
49005 KINKE MILE PD W
2226 HULSOPE CT
920 SOUTT ST
17130 STONEBROOK OR
44524 WHITE PINE CIR E
44070 DEEP HOLLOW CIR
06
47725 BELLAGIO
20490 WESTVIEW
21081 Equestrum
49969 SEVEN MILE
18827 BAVBERRY
18837 BAVBERRY
1990 CRESTBROOK
174750 BELLAGIO DR
1003 SRAVELLO CT
47503 BELLAGIO DR
48000 EIGHT MILE W
20458 WESTVEW DR
20120 WESTVEW DR
20130 SPRINGFIELD CT
47503 BELLAGIO DR
1003 SPRINGFIELD DR
816 SPRINGFIELD DR
816 SPRINGFIELD DR
816 SPRINGFIELD DR
816 SPRINGFIELD DR
816 SERNINGFIELD CT
1003 SPRINGFIELD |
| Run. HHLD 1 3220p 3 322p 6 324p 7 330p Run. KMLP 1 735a 2 7.35a 3 7.37a 4 7.39a 5 7.41a 6 7.42a 7 7.41a 8. 7.42a 7 7.41a 8. 320p 3.321p 321p 4 322p 5 323p 6 324p 7 7.43a 7 7.43a 8 342p 8 342p 8 324p 1 323p 5 325p 1
 | C5 White Prices DR & BRAYDON CT White Prices DR & BRAYDON CT White Prices DR & BRAYDON CT RYINE DR & VIOLET LN IRVINE DR & VIOLET LN IRVINE DR & MOORGATE ST 22220 ANNA MARIA CT OS White Prices DR & BRAYDON CT White Prices DR & BARTLEFORD IN Character DR & BLANKERE DR ELMSSMERE DR & BLATLEFORD IN Chird Staterstone Este CR 42 49696 Waterstone Este CR CH GWIDDEN DR & BLATLEFORD IN STANSTEAD RD & ELMSMERE DR GLEN-TILL DR & ELMSMERE DR GLEN-TILL DR & ELMSMERE DR GLEN-TILL DR & BLATLEFORD IN STANSTEAD RD & SAULESTONE DR STANSTEAD RD & SAULESTONE DR STANSTEAD RD & APAPARC CT
 | 16 342p 17 344p 18 342p 19 346p 20 347p 21 345p 22 349p 23 350p 24 352p 25 354p 26 355p 7 728a 3 723a 4 725a 5 726a 6 727a 3 723a 9 733a 10 7.34a 11 7.55a 13 7.37a 14 7.38a 15 7.40a 16 7.42a 17 7.43a 18 7.44a 19 7.45a 11 7.52a 12 7.65a 13 3.15p 23 3.15p 23 3.15p 3 3.23p 11 7.55a 110 7.55a 111
 | MEADOWBROOK RD & HARBERT CT
SEVEN MALE RD & RERSON DR
STOKELEGH ST & SMOCK
OPPOLLO ST & FRY RD
OPPOLLO ST & FRY RD
OPPOLLO ST & MARLYN ST
SEVEN MALE RD & MORTHRDGE DR
SEVEN MALE RD & CORLINA DR
SEVEN MALE RD & CORLINA DR
SEVEN MALE RD & CORLINA DR
SEVEN MALE RD & MORTHVILLE PL DR
EIGHT MALE W & MORTHVILLE PL DR
41849 EIGHT MALE W
FALLBROOK CT & WOODCREEK BLVD
WOODCREEK BLVD & WOODREDGE CT
WINTERGREEN CR & EIGHT MALE W
EIGHT MALE W & SRANG LN
DAVFELLE DR & CAMBOLOGE CT
SEVEN MALE RD & WANDR DGE DR
SEVEN MALE RD & PERSON DR
SEVEN MALE RD & PERSON DR
STORELEGH ST & SMOCK
OPPOLLO ST & MARVELL ST
STORELEGH ST & SMOCK
OPPOLLO ST & MARVELL ST
STORELEGH ST & MARUNY ST
SEVEN MALE RD & MARDOR VL DR
SEVEN MALE RD & MARDER TC
SEVEN MALE RD & MARDER DR
STORELEGH ST & MARLYN ST
SEVEN MALE RD & MARDER TC
SEVEN MALE RD & MARDER TR
SEVEN MARDER TR
SEVEN MARDER TR
SEVEN MALE RD & MARDER TR
SEVEN MARDER TR
SEVE | 10 726a 11 727a 12 728a 13 728a 14 730a 16 733a 17 734a 18 736a Run. MMWO 1 316p 2 317p 3 318p 4 318p 5 320p 6 321p 7 334p 1 747a 2 742a 3 747a 8 743a 5 744a 6 743a 7 747a 8 322p 3 323p 4 323p 5 325p 6 326p 13 322p 13 322p 13 323p 15 336p 15 336p 15 336p 15 336p 16 743a
 | 16111 PAKE VALLEY DR
CYTRESS POINT DR & LOG HELL RD
CYTRESS POINT DR & AUGUSTUL CT
41116 CYTRESS POINT DR
BROADMOOR N & BROADMOOR CR S
BROADMOOR NALLE TR
40781 NORTHYLLE TR
40781 NORTHYLLE TR
40781 NORTHYLLE TR
40781 NORTHYLLE TR
40781 NORTHYLLE TR
40780 NORTHYLLE TR
40780 NORTHYLLE TR
40780 NORTHYLLE TR
40780 NORTHYLLE TR
40780 NORTHYLLE TR
40780 NORTHYLLE TR
40781 NORTHYLLE TR
40780 NORTHYLLE TR
40790 DR
40591 STOMERDOE DR
40591 STOMERDOE DR
40591 STOMERDOE DR
40591 STOMERDOE DR
40591 STOMERDOE DR
40592 STOMERDOE DR
40591 STOMERDOE DR
40000 DR 4 NUCRYLLE TO
72
40000 DR 4 NUCRYLLE TO
73
40000 DR 4 NUCRYLLE TO
74
40000 DR 4 NERICON DR
40593 TOMERDOE DR
40000 DR 4 NEWCASTLE CT
72
40000 DR 4 NERICON CR
40593 INFRION CR
40595 | 12 744 a 13 745 a AMERIMAN R.n. CAME 1 401 p 2 402 p 3 404 p 4 405 p 6 407 p 7 409 p 8 412 p 9 413 p 10 414 p 11 416 p 12 416 p 13 417 p 14 418 p Run CAME 1 815 a 2 817 a 3 818 a 4 820 a 6 822 a 7 825 a 9 827 a 10 829 a 11 150 a 12 831 a 13 833 a Run JAMP 1 1500 p 3 1200 p 3 1200 p 3 1200 p 3 1200 p 3<
 | MURDENY WAY & RUDGENY OCD
MURDENY WAY & RUDGENYOOD CT
43753 PARKSIDE DR | $\begin{array}{cccccccccccccccccccccccccccccccccccc$
 | 22252 VASPLOS CT
49005 KINKE MILE RD W
2226 HULSDE CT
520 SOUTT ST
17130 STONEBROOK OR
44524 WHITE PINE CIR E
44070 DEEP HOLLOW CIR
06
47752 BELLAGIO
20490 WESTVIEW
21081 Equestion
49969 SEVEN MILE
1887 BAVERRY
1887 BAVERRY
1996 CESTBROOK
17477 MYSTIC VALLEY
10
2045 BECK RD
47500 BELLAGIO DR
47500 BELLAGIO DR
47500 BELLAGIO CT
47515 BELLAGIO DR
47500 BELLAGIO CT
47515 BELLAGIO CR
21321 BECK RD
21321 BECK RD
21323 BECK RD
21323 BECK RD
21324 BECK RD
21324 BECK RD
21325 BECK RD
21325 BECK RD
21321 BECK RD
21325 BECK RD
21321 BECK RD
21326 CR
2045 BECK RD
21321 BECK RD
21327 BECK RD
21327 BELLAGIO DR
50750 MAYBLRY PARK DR
20750 MAYBLRY PARK DR
20750 MAYBLRY PARK
49710 EGHT MILE W
20983 MAYBLRY PARK
49710 EGHT MILE W
20983 MAYBLRY PARK
49710 EGHT MILE W
20985 BELLAGIO DR
1003 SPRINGFIELD DR
2152 BECK RD
20120 WESTVEW DR
20120 WESTVEW DR
202516 WESTVEW DR
2020 CENT A BA ADDERON |
| Run. KHLD 1 320p 2 322p 3 322p 3 322p 3 322p 3 322p 3 322p 6 32dp 7 330p Run. KHLP 1 7.35a 3 7.37a 4 7.392 5 7.41a 6 7.42a 7 7.44a 8.nr. PHUD 1 319p 2 320p 3 321p 4 322p 5 323p 6 324p 7 74fa 5 74fa 3 74fa 3 74fa 3 74fa 3 342p 8 342p 8 342p 8 342p 8 342p <td>CS White Prices DR & BRAYDON CT White Prices DR & BRAYDON CT White Prices DR & DERTRAM DR VOLET LVX & DEPLIER DR FOR & VIOLET LN IRVINE DR & VIOLET LN IRVINE DR & VIOLET LN IRVINE DR & MOCRGATE ST 22220 ANNA MARIA CT CS CS White Prices DR & BRAYDON CT CS CS</td> <td>16 3 42 p 17 3 44 p 18 3 45 p 19 3 46 p 20 3 47 p 21 3 45 p 22 3 49 p 23 3 52 p 24 3 52 p 25 3 54 p 26 3 55 p Run. OMVPP t 7 7 28 a 8 7 30 a 9 7 33 a 10 7 43 a 11 7 35 a 12 7 43 a 13 7 33 a 14 7 33 a 15 7 40 a 16 7 42 a 27 7 48 a 20 7 45 a 21 7 45 a 22 7 45 a 23 7 51 a 24 7 52 a 7 3 3 27 p 3 7 45 a 2<td>MEADOWBROOK RD & HARBERT CT
SEVEN MALE RD & REPSON DR
STOKELEGH ST & SMOCK
OPPOLLD ST & FRY RD
OPPOLLD ST & FRY RD
OPPOLLD ST & MARLYN ST
SEVEN MALE RD & MORTHRDGE DR
CARDENE WAY & NORTHRDGE DR
SEVEN MALE RD & MORTHRDGE DR
SEVEN MALE RD & MORTHRALE PL DR
EIGHT MALE W & MORTHRALE PL DR
41849 EIGHT MALE W
FALLBROOK CT & WOODCREEK BLVD
WOODCREEK BLVD & WOODREDGE CT
WARTERGEEN CR & EIGHT MALE W
EIGHT MALE W & SPRING LN
DAYFELLE DR & CAMBRIDGE CT
SEVEN MALE RD & WARDSOME DR
WARDROGE DR & SPRING LN
DAYFELLE DR & CAMBRIDGE CT
SEVEN MALE RD & WARDSOME DR
WARDROGE DR & SPRING LN
DAYFELLE DR & CAMBRIDGE CT
SEVEN MALE RD & WARDSOME DR
WARDROGE DR & SPRING LN
DAYFELLE RD & WARDSOME DR
WARDROGE DR & SPRING LN
DAYFELLE DR & CAMBRIDGE CT
SEVEN MALE RD & MEADOWROCK RD
MEADOWBROK RD & MARBERT CT
SEVEN MALE RD & MARDRIT CT
SEVEN MALE RD & NORTHRIDGE DR
SEVEN MALE RD & NORTHRIDGE DR
SEVEN MALE RD & NORTHRIDGE DR
CARDENE WAY & MORTHRIDGE DR
CARDENE WAY & MORTHRIDGE DR
CARDENE WAY & MORTHRIDGE DR
SEVEN MALE RD & MARDLY AND R
SEVEN MALE RD & MARDRIT CT
SEVEN MALE RD & MARDRIT DR
WATHERREID DR & ANGHLIST
PARLIN & RANDLYN ST
SEVEN MALE RD & MARDRIT DR
WATHERREID DR & ANGHLIST
PARLIN & RANDLYN DR
WATHERREID DR & MARDLYN DR
WATHERREID DR & ANGHLIST
PARLIN & RANDLYN DR
WATHERREID DR & ANGHLIST
PARLIN & RANDLYN DR
WATHERREID DR & MARDLYN NOLL DR
ANDY CR & BECLEY WAY
17006 ANDY CR
15554 MORTHRALLE RD
PANDLIN & ANABOUR DR & CONTYN KNOLL DR
ANDY CR & BECLEY WAY
17006 ANDY CR
15554 MORTHRALE RD
PARLIN & RANDLYN DR
WATHERREID DR & ANGHLIST
PARLIN & RANDLYN DR
WATHERREID DR & ANGHLIST
PARLIN & RANDLYN DR
WATHERREID DR & ANGHLIST
PARLIN & RANDLYN DR
WARTHREID DR & MARDLYN DR
WARTHRERELD DR & MARDEN DR
WARTHRERELD DR & ANGHLIST
PARLIN & RANDLYN DR
WARTHREREL DR & ANGHLIST
PARLIN & RANDLYN DR
WARTHREREL DR & ANGHLIST
PARLIN & RANDLYN DR
WARTHREREL DR & A</td><td>10 726a 11 727a 12 728a 13 728a 14 730a 16 733a 17 734a 18 736a Run. MMWO 1 316p 2 742a 3 317p 3 318p 4 318p 5 320p 6 321p 7 334p 7 733a 2 742a 4 743a 5 744a 6 745a 7 747a 12 322p 3 323p 4 322p 3 323p 13 322p 13 322p 13 322p 14 733a 7 73a 15 336p 15 336p 15 336p 16 73aa</td><td>16111 PAKE VALLEY DR
CYTRESS POINT DR & LOG HELL RD
CYTRESS POINT DR & AUGUSTUL CT
4111 CYTRESS POINT DR
BROADMOOR N & BROADMOOR CR S
BROADMOOR N & BROADMOOR CR S
40281 COACHVOOD CR
40281 COACHVOOD CR
40283 KORTHVALLE TR
FARFIELD CT & COACHVOOD CR
40283 KORTHVALLE TR
FARFIELD CT & COACHVOOD CR
40283 KORTHVALLE TR
6000 DR & COARMOOD CR
40283 COACHVOOD CR
40283 COACHVOOD CR
40294 COACHVOOD CR
40295 BINGHMAPTON CR
40295 BINGHMAPTON CT
122 PARCSHORE CR
40207 CR W & STOMERUGE CR
40295 BINGHMAPTON CT
1235 RUDGE RD
4000 CR & RUDGE CT
1810 RUDGE RD
4000 CR & STOMERUGE CR
40295 BINGHMAPTON CT
40295 BINGHMAP</td><td>12 744 a 13 745 a AMERIMAN R.n. CAME 1 4012 p 3 404 p 4 405 p 5 406 p 6 407 p 7 409 p 8 12 p 9 413 p 10 414 p 11 416 p 13 417 p 14 418 p Run CAME 1 815 a 2 817 a 3 818 a 4 819 a 5 820 a 6 822 a 7 825 a 8 826 a 8 826 a 8 31 a 11 833 a Run JAMUP 1 159 a 2 1200 p 3 1202 p 4 1207 p 5 1217 p 6 1218 p 7</td><td>MURENY WAY & RUDENY GT
MURENY WAY & RUDENY GT
43753 PARKSIDE DR</td><td>2 3.59 p 3 401 p 4 403 p 5 414 p 6 422 p 8 426 p 9 429 p Fun. NAMO 1 1201 p 2 1205 p 3 1217 p 7 1218 p 8 1221 p R.m. AMMO 1 402 p 2 403 p 1 402 p 3 403 p 4 404 p 5 405 p 6 405 p 7 407 p 9 409 p 10 410 p 13 413 p 14 414 p 15 415 p 16 417 p 17 418 p 18 419 p 19 420 p 20 427 p 14 418 p 15 822 a 16 821 a <t< td=""><td>2225 VASPLOS CT
49005 KINE MILE PD W
2226 HULSDE CT
S20 SOUTT ST
17130 STONEBROOK OR
44524 WHITE PINE CIR E
44070 DEEP HOLLOW CIR
06
47752 BELLAGIO
20490 WESTVIEW
21081 Equestion
49969 SEVEN MILE
1887 BAVERRY
1887 BAVERRY
1996 CESTBROOK
17477 MYSTIC VALLEY
10
2045 BECK RD
47500 BELLAGIO DR
1008 SPAVELIO CT
47503 BELLAGIO DR
47500 BELLAGIO CR
1008 SPAVELO CT
47515 BELLAGIO DR
1008 CF B & AVELLO CT
47515 BELLAGIO DR
21321 BECK RD
21321 BECK RD
21323 BECK RD
21323 BECK RD
21323 BECK RD
21324 BECK RD
21324 BECK RD
21324 BECK RD
21325 BECK RD
21325 BECK RD
21325 BECK RD
21325 BECK RD
21326 CR
2045 BECK RD
21327 BELLAGIO DR
20516 WESTVEW DR
20520 BELLAGIO DR
71003 SPRJINGFIELD DR
816 SPRINGFIELD DR
816 SPRINGFIELD CT
1003 SPRJINGFIELD CT
1003 SPRJINGFIELD CT
1003 SPRJINGFIELD CT
1003 SPRJINGFIELD CT
1003 SPRJINGFIELD CT
1004 SPRJINGFIELD CT
1005 SPLINGFIELD CT
1005 SPLINGFIELD CT
1007 SPRJINGFIELD CT
1008 SPRJINGFIELD CT
1008 SPRJINGFIELD CT
1008 SPRJINGFIELD CT
1008 SPRJINGFIELD CT
1009 SPRJINGFIELD CT
1009 SPRJINGFIELD CT
1009 SPRJINGFIELD CT
1009 SPRJINGFIELD CT
1001 SPRJINGFIELD CT
1001 SPRJINGFIELD CT
1001 SPRJINGFIELD CT
1003 SPRJINGFIELD CT
1003 SPRJINGFIELD CT
1003 SPRJINGFIELD CT
1004 SPRJINGFIELD CT
1005 SPLINGFIELD CT
1006 SPRJINGFIELD CT
1007 SPRJINGFIELD CT
1008 SPRJINGFIELD CT
1008 SPRJINGFIELD CT
1009 SPRJINGFIELD CT
1009 SPRJINGFIELD CT
1009 SPRJINGFIELD CT
10000 SPRJINGFIELD CT
1001 SPRJINGFIE</td></t<></td></td>
 | CS White Prices DR & BRAYDON CT White Prices DR & BRAYDON CT White Prices DR & DERTRAM DR VOLET LVX & DEPLIER DR FOR & VIOLET LN IRVINE DR & VIOLET LN IRVINE DR & VIOLET LN IRVINE DR & MOCRGATE ST 22220 ANNA MARIA CT CS CS White Prices DR & BRAYDON CT CS | 16 3 42 p 17 3 44 p 18 3 45 p 19 3 46 p 20 3 47 p 21 3 45 p 22 3 49 p 23 3 52 p 24 3 52 p 25 3 54 p 26 3 55 p Run. OMVPP t 7 7 28 a 8 7 30 a 9 7 33 a 10 7 43 a 11 7 35 a 12 7 43 a 13 7 33 a 14 7 33 a 15 7 40 a 16 7 42 a 27 7 48 a 20 7 45 a 21 7 45 a 22 7 45 a 23 7 51 a 24 7 52 a 7 3 3 27 p 3 7 45 a 2 <td>MEADOWBROOK RD & HARBERT CT
SEVEN MALE RD & REPSON DR
STOKELEGH ST & SMOCK
OPPOLLD ST & FRY RD
OPPOLLD ST & FRY RD
OPPOLLD ST & MARLYN ST
SEVEN MALE RD & MORTHRDGE DR
CARDENE WAY & NORTHRDGE DR
SEVEN MALE RD & MORTHRDGE DR
SEVEN MALE RD & MORTHRALE PL DR
EIGHT MALE W & MORTHRALE PL DR
41849 EIGHT MALE W
FALLBROOK CT & WOODCREEK BLVD
WOODCREEK BLVD & WOODREDGE CT
WARTERGEEN CR & EIGHT MALE W
EIGHT MALE W & SPRING LN
DAYFELLE DR & CAMBRIDGE CT
SEVEN MALE RD & WARDSOME DR
WARDROGE DR & SPRING LN
DAYFELLE DR & CAMBRIDGE CT
SEVEN MALE RD & WARDSOME DR
WARDROGE DR & SPRING LN
DAYFELLE DR & CAMBRIDGE CT
SEVEN MALE RD & WARDSOME DR
WARDROGE DR & SPRING LN
DAYFELLE RD & WARDSOME DR
WARDROGE DR & SPRING LN
DAYFELLE DR & CAMBRIDGE CT
SEVEN MALE RD & MEADOWROCK RD
MEADOWBROK RD & MARBERT CT
SEVEN MALE RD & MARDRIT CT
SEVEN MALE RD & NORTHRIDGE DR
SEVEN MALE RD & NORTHRIDGE DR
SEVEN MALE RD & NORTHRIDGE DR
CARDENE WAY & MORTHRIDGE DR
CARDENE WAY & MORTHRIDGE DR
CARDENE WAY & MORTHRIDGE DR
SEVEN MALE RD & MARDLY AND R
SEVEN MALE RD & MARDRIT CT
SEVEN MALE RD & MARDRIT DR
WATHERREID DR & ANGHLIST
PARLIN & RANDLYN ST
SEVEN MALE RD & MARDRIT DR
WATHERREID
DR & ANGHLIST
PARLIN & RANDLYN DR
WATHERREID DR & MARDLYN DR
WATHERREID DR & ANGHLIST
PARLIN & RANDLYN DR
WATHERREID DR & ANGHLIST
PARLIN & RANDLYN DR
WATHERREID DR & MARDLYN NOLL DR
ANDY CR & BECLEY WAY
17006 ANDY CR
15554 MORTHRALLE RD
PANDLIN & ANABOUR DR & CONTYN KNOLL DR
ANDY CR & BECLEY WAY
17006 ANDY CR
15554 MORTHRALE RD
PARLIN & RANDLYN DR
WATHERREID DR & ANGHLIST
PARLIN & RANDLYN DR
WATHERREID DR & ANGHLIST
PARLIN & RANDLYN DR
WATHERREID DR & ANGHLIST
PARLIN & RANDLYN DR
WARTHREID DR & MARDLYN DR
WARTHRERELD DR & MARDEN DR
WARTHRERELD DR & ANGHLIST
PARLIN & RANDLYN DR
WARTHREREL DR & ANGHLIST
PARLIN & RANDLYN DR
WARTHREREL DR & ANGHLIST
PARLIN & RANDLYN DR
WARTHREREL DR & A</td> <td>10 726a 11 727a 12 728a 13 728a 14 730a 16 733a 17 734a 18 736a Run. MMWO 1 316p 2 742a 3 317p 3 318p 4 318p 5 320p 6 321p 7 334p 7 733a 2 742a 4 743a 5 744a 6 745a 7 747a 12 322p 3 323p 4 322p 3 323p 13 322p 13 322p 13 322p 14 733a 7 73a 15 336p 15 336p 15 336p 16 73aa</td> <td>16111 PAKE VALLEY DR
CYTRESS POINT DR & LOG HELL RD
CYTRESS POINT DR & AUGUSTUL CT
4111 CYTRESS POINT DR
BROADMOOR N & BROADMOOR CR S
BROADMOOR N & BROADMOOR CR S
40281 COACHVOOD CR
40281 COACHVOOD CR
40283 KORTHVALLE TR
FARFIELD CT & COACHVOOD CR
40283 KORTHVALLE TR
FARFIELD CT & COACHVOOD CR
40283 KORTHVALLE TR
6000 DR & COARMOOD CR
40283 COACHVOOD CR
40283 COACHVOOD CR
40294 COACHVOOD CR
40295 BINGHMAPTON CR
40295 BINGHMAPTON CT
122 PARCSHORE CR
40207 CR W & STOMERUGE CR
40295 BINGHMAPTON CT
1235 RUDGE RD
4000 CR & RUDGE CT
1810 RUDGE RD
4000 CR & STOMERUGE CR
40295 BINGHMAPTON CT
40295 BINGHMAP</td> <td>12 744 a 13 745 a AMERIMAN R.n. CAME 1 4012 p 3 404 p 4 405 p 5 406 p 6 407 p 7 409 p 8 12 p 9 413 p 10 414 p 11 416 p 13 417 p 14 418 p Run CAME 1 815 a 2 817 a 3 818 a 4 819 a 5 820 a 6 822 a 7 825 a 8 826 a 8 826 a 8 31 a 11 833 a Run JAMUP 1 159 a 2 1200 p 3 1202 p 4 1207 p 5 1217 p 6 1218 p 7</td> <td>MURENY WAY & RUDENY GT
MURENY WAY & RUDENY GT
43753 PARKSIDE DR</td> <td>2 3.59 p 3 401 p 4 403 p 5 414 p 6 422 p 8 426 p 9 429 p Fun. NAMO 1 1201 p 2 1205 p 3 1217 p 7 1218 p 8 1221 p R.m. AMMO 1 402 p 2 403 p 1 402 p 3 403 p 4 404 p 5 405 p 6 405 p 7 407 p 9 409 p 10 410 p 13 413 p 14 414 p 15 415 p 16 417 p 17 418 p 18 419 p 19 420 p 20 427 p 14 418 p 15 822 a 16 821 a <t< td=""><td>2225 VASPLOS CT
49005 KINE MILE PD W
2226 HULSDE CT
S20 SOUTT ST
17130 STONEBROOK OR
44524 WHITE PINE CIR E
44070 DEEP HOLLOW CIR
06
47752 BELLAGIO
20490 WESTVIEW
21081 Equestion
49969 SEVEN MILE
1887 BAVERRY
1887 BAVERRY
1996 CESTBROOK
17477 MYSTIC VALLEY
10
2045 BECK RD
47500 BELLAGIO DR
1008 SPAVELIO CT
47503 BELLAGIO DR
47500 BELLAGIO CR
1008 SPAVELO CT
47515 BELLAGIO DR
1008 CF B & AVELLO CT
47515 BELLAGIO DR
21321 BECK RD
21321 BECK RD
21323 BECK RD
21323 BECK RD
21323 BECK RD
21324 BECK RD
21324 BECK RD
21324 BECK RD
21325 BECK RD
21325 BECK RD
21325 BECK RD
21325 BECK RD
21326 CR
2045 BECK RD
21327 BELLAGIO DR
20516 WESTVEW DR
20520 BELLAGIO DR
71003 SPRJINGFIELD DR
816 SPRINGFIELD DR
816 SPRINGFIELD CT
1003 SPRJINGFIELD CT
1003 SPRJINGFIELD CT
1003 SPRJINGFIELD CT
1003 SPRJINGFIELD CT
1003 SPRJINGFIELD CT
1004 SPRJINGFIELD CT
1005 SPLINGFIELD CT
1005 SPLINGFIELD CT
1007 SPRJINGFIELD CT
1008 SPRJINGFIELD CT
1008 SPRJINGFIELD CT
1008 SPRJINGFIELD CT
1008 SPRJINGFIELD CT
1009 SPRJINGFIELD CT
1009 SPRJINGFIELD CT
1009 SPRJINGFIELD CT
1009 SPRJINGFIELD CT
1001 SPRJINGFIELD CT
1001 SPRJINGFIELD CT
1001 SPRJINGFIELD CT
1003 SPRJINGFIELD CT
1003 SPRJINGFIELD CT
1003 SPRJINGFIELD CT
1004 SPRJINGFIELD CT
1005 SPLINGFIELD CT
1006 SPRJINGFIELD CT
1007 SPRJINGFIELD CT
1008 SPRJINGFIELD CT
1008 SPRJINGFIELD CT
1009 SPRJINGFIELD CT
1009 SPRJINGFIELD CT
1009 SPRJINGFIELD CT
10000 SPRJINGFIELD CT
1001 SPRJINGFIE</td></t<></td>
 | MEADOWBROOK RD & HARBERT CT
SEVEN MALE RD & REPSON DR
STOKELEGH ST & SMOCK
OPPOLLD ST & FRY RD
OPPOLLD ST & FRY RD
OPPOLLD ST & MARLYN ST
SEVEN MALE RD & MORTHRDGE DR
CARDENE WAY & NORTHRDGE DR
SEVEN MALE RD & MORTHRDGE DR
SEVEN MALE RD & MORTHRALE PL DR
EIGHT MALE W & MORTHRALE PL DR
41849 EIGHT MALE W
FALLBROOK CT & WOODCREEK BLVD
WOODCREEK BLVD & WOODREDGE CT
WARTERGEEN CR & EIGHT MALE W
EIGHT MALE W & SPRING LN
DAYFELLE DR & CAMBRIDGE CT
SEVEN MALE RD & WARDSOME DR
WARDROGE DR & SPRING LN
DAYFELLE DR & CAMBRIDGE CT
SEVEN MALE RD & WARDSOME DR
WARDROGE DR & SPRING LN
DAYFELLE DR & CAMBRIDGE CT
SEVEN MALE RD & WARDSOME DR
WARDROGE DR & SPRING LN
DAYFELLE RD & WARDSOME DR
WARDROGE DR & SPRING LN
DAYFELLE DR & CAMBRIDGE CT
SEVEN MALE RD & MEADOWROCK RD
MEADOWBROK RD & MARBERT CT
SEVEN MALE RD & MARDRIT CT
SEVEN MALE RD & NORTHRIDGE DR
SEVEN MALE RD & NORTHRIDGE DR
SEVEN MALE RD & NORTHRIDGE DR
CARDENE WAY & MORTHRIDGE DR
CARDENE WAY & MORTHRIDGE DR
CARDENE WAY & MORTHRIDGE DR
SEVEN MALE RD & MARDLY AND R
SEVEN MALE RD & MARDRIT CT
SEVEN MALE RD & MARDRIT DR
WATHERREID DR & ANGHLIST
PARLIN & RANDLYN ST
SEVEN MALE RD & MARDRIT DR
WATHERREID DR & ANGHLIST
PARLIN & RANDLYN DR
WATHERREID DR & MARDLYN DR
WATHERREID DR & ANGHLIST
PARLIN & RANDLYN DR
WATHERREID DR & ANGHLIST
PARLIN & RANDLYN DR
WATHERREID DR & MARDLYN NOLL DR
ANDY CR & BECLEY WAY
17006 ANDY CR
15554 MORTHRALLE RD
PANDLIN & ANABOUR DR & CONTYN KNOLL DR
ANDY CR & BECLEY WAY
17006 ANDY CR
15554 MORTHRALE RD
PARLIN & RANDLYN DR
WATHERREID DR & ANGHLIST
PARLIN & RANDLYN DR
WATHERREID DR & ANGHLIST
PARLIN & RANDLYN DR
WATHERREID DR & ANGHLIST
PARLIN & RANDLYN DR
WARTHREID DR & MARDLYN DR
WARTHRERELD DR & MARDEN DR
WARTHRERELD DR & ANGHLIST
PARLIN & RANDLYN DR
WARTHREREL DR & ANGHLIST
PARLIN & RANDLYN DR
WARTHREREL DR & ANGHLIST
PARLIN & RANDLYN DR
WARTHREREL DR & A | 10 726a 11 727a 12 728a 13 728a 14 730a 16 733a 17 734a 18 736a Run. MMWO 1 316p 2 742a 3 317p 3 318p 4 318p 5 320p 6 321p 7 334p 7 733a 2 742a 4 743a 5 744a 6 745a 7 747a 12 322p 3 323p 4 322p 3 323p 13 322p 13 322p 13 322p 14 733a 7 73a 15 336p 15 336p 15 336p 16 73aa
 | 16111 PAKE VALLEY DR
CYTRESS POINT DR & LOG HELL RD
CYTRESS POINT DR & AUGUSTUL CT
4111 CYTRESS POINT DR
BROADMOOR N & BROADMOOR CR S
BROADMOOR N & BROADMOOR CR S
40281 COACHVOOD CR
40281 COACHVOOD CR
40283 KORTHVALLE TR
FARFIELD CT & COACHVOOD CR
40283 KORTHVALLE TR
FARFIELD CT & COACHVOOD CR
40283 KORTHVALLE TR
6000 DR & COARMOOD CR
40283 COACHVOOD CR
40283 COACHVOOD CR
40294 COACHVOOD CR
40295 BINGHMAPTON CR
40295 BINGHMAPTON CT
122 PARCSHORE CR
40207 CR W & STOMERUGE CR
40295 BINGHMAPTON CT
1235 RUDGE RD
4000 CR & RUDGE CT
1810 RUDGE RD
4000 CR & STOMERUGE CR
40295 BINGHMAPTON CT
40295 BINGHMAP | 12 744 a 13 745 a AMERIMAN R.n. CAME 1 4012 p 3 404 p 4 405 p 5 406 p 6 407 p 7 409 p 8 12 p 9 413 p 10 414 p 11 416 p 13 417 p 14 418 p Run CAME 1 815 a 2 817 a 3 818 a 4 819 a 5 820 a 6 822 a 7 825 a 8 826 a 8 826 a 8 31 a 11 833 a Run JAMUP 1 159 a 2 1200 p 3 1202 p 4 1207 p 5 1217 p 6 1218 p 7
 | MURENY WAY & RUDENY GT
MURENY WAY & RUDENY GT
43753 PARKSIDE DR | 2 3.59 p 3 401 p 4 403 p 5 414 p 6 422 p 8 426 p 9 429 p Fun. NAMO 1 1201 p 2 1205 p 3 1217 p 7 1218 p 8 1221 p R.m. AMMO 1 402 p 2 403 p 1 402 p 3 403 p 4 404 p 5 405 p 6 405 p 7 407 p 9 409 p 10 410 p 13 413 p 14 414 p 15 415 p 16 417 p 17 418 p 18 419 p 19 420 p 20 427 p 14 418 p 15 822 a 16 821 a <t< td=""><td>2225 VASPLOS CT
49005 KINE MILE PD W
2226 HULSDE CT
S20 SOUTT ST
17130 STONEBROOK OR
44524 WHITE PINE CIR E
44070 DEEP HOLLOW CIR
06
47752 BELLAGIO
20490 WESTVIEW
21081 Equestion
49969 SEVEN MILE
1887 BAVERRY
1887 BAVERRY
1996 CESTBROOK
17477 MYSTIC VALLEY
10
2045 BECK RD
47500 BELLAGIO DR
1008 SPAVELIO CT
47503 BELLAGIO DR
47500 BELLAGIO CR
1008 SPAVELO CT
47515 BELLAGIO DR
1008 CF B & AVELLO CT
47515 BELLAGIO DR
21321 BECK RD
21321 BECK RD
21323 BECK RD
21323 BECK RD
21323 BECK RD
21324 BECK RD
21324 BECK RD
21324 BECK RD
21325 BECK RD
21325 BECK RD
21325 BECK RD
21325 BECK RD
21326 CR
2045 BECK RD
21327 BELLAGIO DR
20516 WESTVEW DR
20520 BELLAGIO DR
71003 SPRJINGFIELD DR
816 SPRINGFIELD DR
816 SPRINGFIELD CT
1003 SPRJINGFIELD CT
1003 SPRJINGFIELD CT
1003 SPRJINGFIELD CT
1003 SPRJINGFIELD CT
1003 SPRJINGFIELD CT
1004 SPRJINGFIELD CT
1005 SPLINGFIELD CT
1005 SPLINGFIELD CT
1007 SPRJINGFIELD CT
1008 SPRJINGFIELD CT
1008 SPRJINGFIELD CT
1008 SPRJINGFIELD CT
1008 SPRJINGFIELD CT
1009 SPRJINGFIELD CT
1009 SPRJINGFIELD CT
1009 SPRJINGFIELD CT
1009 SPRJINGFIELD CT
1001 SPRJINGFIELD CT
1001 SPRJINGFIELD CT
1001 SPRJINGFIELD CT
1003 SPRJINGFIELD CT
1003 SPRJINGFIELD CT
1003 SPRJINGFIELD CT
1004 SPRJINGFIELD CT
1005 SPLINGFIELD CT
1006 SPRJINGFIELD CT
1007 SPRJINGFIELD CT
1008 SPRJINGFIELD CT
1008 SPRJINGFIELD CT
1009 SPRJINGFIELD CT
1009 SPRJINGFIELD CT
1009 SPRJINGFIELD CT
10000 SPRJINGFIELD CT
1001 SPRJINGFIE</td></t<> | 2225 VASPLOS CT
49005 KINE MILE PD W
2226 HULSDE CT
S20 SOUTT ST
17130 STONEBROOK OR
44524 WHITE PINE CIR E
44070 DEEP HOLLOW CIR
06
47752 BELLAGIO
20490 WESTVIEW
21081 Equestion
49969 SEVEN MILE
1887 BAVERRY
1887 BAVERRY
1996 CESTBROOK
17477 MYSTIC VALLEY
10
2045 BECK RD
47500 BELLAGIO DR
1008 SPAVELIO CT
47503 BELLAGIO DR
47500 BELLAGIO CR
1008 SPAVELO CT
47515 BELLAGIO DR
1008 CF B & AVELLO CT
47515 BELLAGIO DR
21321 BECK RD
21321 BECK RD
21323 BECK RD
21323 BECK RD
21323 BECK RD
21324 BECK RD
21324 BECK RD
21324 BECK RD
21325 BECK RD
21325 BECK RD
21325 BECK RD
21325 BECK RD
21326 CR
2045 BECK RD
21327 BELLAGIO DR
20516 WESTVEW DR
20520 BELLAGIO DR
71003 SPRJINGFIELD DR
816 SPRINGFIELD DR
816 SPRINGFIELD CT
1003 SPRJINGFIELD CT
1003 SPRJINGFIELD CT
1003 SPRJINGFIELD CT
1003 SPRJINGFIELD CT
1003 SPRJINGFIELD CT
1004 SPRJINGFIELD CT
1005 SPLINGFIELD CT
1005 SPLINGFIELD CT
1007 SPRJINGFIELD CT
1008 SPRJINGFIELD CT
1008 SPRJINGFIELD CT
1008 SPRJINGFIELD CT
1008 SPRJINGFIELD CT
1009 SPRJINGFIELD CT
1009 SPRJINGFIELD CT
1009 SPRJINGFIELD CT
1009 SPRJINGFIELD CT
1001 SPRJINGFIELD CT
1001 SPRJINGFIELD CT
1001 SPRJINGFIELD CT
1003 SPRJINGFIELD CT
1003 SPRJINGFIELD CT
1003 SPRJINGFIELD CT
1004 SPRJINGFIELD CT
1005 SPLINGFIELD CT
1006 SPRJINGFIELD CT
1007 SPRJINGFIELD CT
1008 SPRJINGFIELD CT
1008 SPRJINGFIELD CT
1009 SPRJINGFIELD CT
1009 SPRJINGFIELD CT
1009 SPRJINGFIELD CT
10000 SPRJINGFIELD CT
1001 SPRJINGFIE |
| Run. IMHLD 1 320p 3 322p 6 324p 7 330p Run. KMLP 1 735a 2 735a 2 735a 2 735a 2 74a 6 742a 7 744a 8. 742a 7 744a 8. 320p 3 321p 4 322p 6 324p 7 331p Run. FHLP 1 336p 3 342p 8 342p 8 342p 8 342p 8 322p 1 322p
 | CS
White Pries DR & BRAYDON CT
White Pries DR & BRAYDON CT
White Pries DR & BRAYDON CT
White DR & VIOLET LN
IRVINE DR & WOLET LN
IRVINE DR & MOORGATE ST
22220 ANNA MARIA CT
CS
White Pries DR & BRAYDON CT
White Pries DR & SULLER DR
IRVINE DR & VIOLET LN
IRVINE DR & WOLET LN
IRVINE DR & LIMSMERE DR
CHSMIDDEN DR S & DUNSANY RD
GRASMERE RD & BATLEFORD LN
STANSTEAD RD & ELMSMERE DR
GLENHILL DR & ELMSMERE DR
GLENHILL DR & ELMSMERE DR
GLENHILL DR & ELMSMERE DR
2239 ROBERTS RD
43
MATEFLAND DR & HALLSIDE DR
Park Place DR & WALEFRUND DR
Park Place DR & MATEFLAND DR
Park Place DR & MATEFLAND DR
43
43
43
45
43
45
43
45
45
45
45
45
45
45
45
45
45
 | 16 3 42 p 17 3 44 p 18 3 45 p 19 3 46 p 20 3 47 p 21 3 45 p 22 3 45 p 23 3 52 p 24 3 52 p 25 3 55 p 7 7 20 a 25 3 52 p 1 7 20 a 2 7 21 a 3 7 23 a 4 7 25 a 6 7 27 a 7 7 28 a 8 7 33 a 10 7 34 a 11 7 35 a 12 7 36 a 13 7 37 a 14 7 35 a 15 7 40 a 19 7 45 a 20 7 45 a 21 7 45 a 22 7 45 a 23 7 51 a 24 7 52 a 7 3 20 p 3 3 21 p 7 3 22 p 9 3 2
 | MEADOWBROOK RD & HARBERT CT
SEVEN MALE RD & REPSON DR
STOKELEGH ST & MADY ST
STOKELEGH ST & MADY N ST
SEVEN MALE RD & MORTH RDGE DR
CARDENE WAY & NORTH RDGE DR
SEVEN MALE RD & MORTH RALE PL DR
HARDONG CT & WOODCREEK BLVD
WOODCREEK BLVD & WOODR BCE CT
WINTERGREEN CR & EIGHT MALE W
EIGHT MALE W & SRAR DCE CT
39729 GOLFVEW DR
WINDRIDGE DR & WINDSOME DR
WINDRIDGE DR & MADSOM DC
SEVEN MALE RD & PERSON DR
STOKELEGH ST & SMOCK
OPPOLID ST & MADY RALE ST
STOKELEGH ST & SMOCK
OPPOLID ST & MADY RALE ST
STOKELEGH ST & MARKAL ST
STOKELEGH ST & MARKAL ST
PARK LN & ANDER DR
SEVEN MALE RD & MARBERT CT
SEVEN MALE RD & MARBERT CT
SEVEN MALE RD & MADRONG DR
WINDRIDGE DR & MADSON DR
STOKELEGH ST & MARVELL ST
STOKELEGH ST & MARVELL ST
PARK LN & ANDER DR
NONGHTSOND RD & MARBERT CT
SEVEN MALE RD & MARBERT DR
NOGHTSORD RD & MART RALE ST
PARK LN & ANDERN RD & CONSTRY KNOLL DR
ADDY CR & BEDLEY WAY
17005 ANDY CR
15894 MORT MALE RD
SEVEN CHARBOUR DR & CONSTRY KNOLL DR
ADDY CALEGE RUN DR & MARBERT LN
SEVEN CHARBOUR DR & CONSTRY KNOLL DR
MARBERT RD & MARBERT DR
SERVEN HARBOR DR & R. PPLING LN
RPPLING LN & SCENC NA
SERVEN HARBOR DR & R. PPLING LN
RPPLING LN & SCENC NA
SERVEN HARBOR DR & R. PPLING LN
RPPLING LN & SCENC NA
SERVEN HARBOR DR & R. PPLING LN
RPP | 10 726a 11 727a 12 728a 13 728a 14 730a 16 733a 17 734a 18 736a R.n. NMWD 1 316p 2 317p 3 318p 4 318p 5 320p 6 321p 7 334p 1 737a 2 742a 4 743a 5 744a 6 732p 3 323p 4 743a 5 742a 6 732p 3 323p 3 323p 3 323p 10 329p 11 330p 12 733a 7 743a 15 336p 16 743a 17 73aa 7 743a
 | 16111 PAE VALLEY DR
CYTRESS POINT DR & COG HELL RD
CYTRESS POINT DR & AUGUSTA CT
4111 COYTRESS POINT DR
BROADMOOR N & BROADMOOR CIR S
BROADMOOR N & BROADMOOR CIR S
BROADMOOR N & BROADMOOR CIR S
42523 Preshwek CIR
30
DELTA DR & E MORTHAULE TR
E MORTHAULE TR
4070 MORT CIR & STONERIOGE DR
40519 STONERIOGE DR
4520 BINGHAMPTON DR
4520 BINGHAMPTON DR
4525 BINGHAMPTON DR
4525 BINGHAMPTON DR
4525 BINGHAMPTON DR
4525 BINGHAMPTON DR
4550 MORTHAULET DR
10000 DR & AURENOGE DR
11745 MORERO DR & STONERIOGE DR
45000 TOURPALMENT DR
100000 DR & AURENOGE DR
1212 PARISHORE DR
1212 PARISHORE DR
1212 PARISHORE DR
1212 PARISHORE DR
1214 PARISHORE DR
1212 PARISHORE DR
1214 PARISHORE DR
1217 P | 12 744 a 13 745 a AMERIMAN R.n. CAME 1 401 p 2 402 p 3 404 p 4 405 p 6 407 p 7 409 p 4 12 p 9 413 p 10 416 p 13 417 p 14 418 p Run CAME 1 815 a 2 817 a 3 818 a 4 820 a 6 822 a 7 825 a 9 827 a 10 829 a 11 815 a 12 820 a 6 820 a 6 820 a 11 815 a 12 120 p 13 833 a Run JAUP 1 150 a 2 120 bp 3 120 cp 4
 | MURENY WAY & RUDENY GT
MURENY WAY & RUDENY GT
A3753 PARKSIDE DR | 2 3.59 p 3 401 p 4 403 p 5 414 p 6 422 p 8 426 p 9 429 p Fun. NAMO 1 1201 p 2 1205 p 3 1214 p 5 1216 p 6 1217 p 7 1218 p 8 1219 p 9 1221 p Rar: ALMO 1 402 p 2 403 p 3 403 p 4 404 p 5 405 p 6 407 p 9 403 p 10 410 p 12 412 p 13 413 p 14 414 p 16 417 p 17 418 p 18 419 p 12 413 a 3 821 a 6 823 a 18 824 a <t< td=""><td>2225 VASPLOS CT
49005 KINKE MILE RD W
2226 HULSOE CT
920 SOUTT ST
17130 STONEBROOK OR
44524 WHITE PINE CR E
44070 DEEP HOLLOW CR
06
47725 BELLAGIO
20490 WESTVIEW
21081 Equestion
49969 SEVEN MILE
19852 BAVBERRY
18387 BAVBERRY
1990 CRESTBROOK
17477 MYSTIC VALLEY
10
2045 BECK RD
47500 BELLAGIO DR
47500 BELLAGIO DR
47500 BELLAGIO CT
21122 MATBLEY PARK DR
Equestran & RGEWOOD CT
21122
MATBLEY WAK DR
20450 WESTVIEW DR
20120 WESTVIEW DR
20120 WESTVIEW DR
20120 WESTVIEW DR
20120 WESTVIEW DR
20130 SPRINGFIELD DR
1003 SPRINGFIELD CT
1003 SPRINGFIELD CT
1004 SHANGFIELD CT
1005 SEVEN MILE RD
1005 SEVEN MILE RD
1006 SEVEN MILE RD
1007 SEVEN MILE RD
1007</td></t<> | 2225 VASPLOS CT
49005 KINKE MILE RD W
2226 HULSOE CT
920 SOUTT ST
17130 STONEBROOK OR
44524 WHITE PINE CR E
44070 DEEP HOLLOW CR
06
47725 BELLAGIO
20490 WESTVIEW
21081 Equestion
49969 SEVEN MILE
19852 BAVBERRY
18387 BAVBERRY
1990 CRESTBROOK
17477 MYSTIC VALLEY
10
2045 BECK RD
47500 BELLAGIO DR
47500 BELLAGIO DR
47500 BELLAGIO CT
21122 MATBLEY PARK DR
Equestran & RGEWOOD CT
21122 MATBLEY WAK DR
20450 WESTVIEW DR
20120 WESTVIEW DR
20120 WESTVIEW DR
20120 WESTVIEW DR
20120 WESTVIEW DR
20130 SPRINGFIELD DR
1003 SPRINGFIELD CT
1003 SPRINGFIELD CT
1004 SHANGFIELD CT
1005 SEVEN MILE RD
1005 SEVEN MILE RD
1006 SEVEN MILE RD
1007 |
| Run. KHLD 1 320p 2 322p 3 32p 7 330p Run. KdLP 1 735a 2 7.36a 3 7.37a 4 7.39a 8 7.41a 6 7.42a 7 7.44a 8.07 7.41a 8.07 7.41a 6 7.42a 7 7.44a 8.320p 3.321p 4 3.22p 5 3.24p 7 7.45a 4 7.47a 5 7.45a 6 7.33a 7 7.33a 7
 | C5 White Proes DR & BRAYDON CT White Proes DR & BRAYDON CT White Proes DR & BRAYDON CT RYINE DR & VIOLET LN BRYINE DR & VIOLET LN BRYINE DR & MOLET LN BRYINE DR & BRAYDON CT White Proes DR & BRAYDON CT BRAYDON CT & FULLER DR GEDWHILL DR & ELMSMERE DR CH GWIDOEN DR & S DUNSAMY RD GRASHERE RD & BLITLEFORD LN STANSTEAD RD & BLISSOE DR SAMAERE RD & BLISSOE DR GRASHERE RD & BLISSOE DR SAMAERELAND DR & HALLSIDE DR Park Pace DR & WATERLAND DR Park Pace DR & WATERLAND DR Park Pace DR & WATERLAND DR Park Pace DR & BAR Pace CT ROBERTS RD & Applebrooke DR
 | 16 342p 17 344p 18 345p 19 346p 20 347p 21 345p 22 352p 23 352p 24 352p 25 354p 26 355p 7 728a 8 7.02a 7 728a 9 7.33a 10 7.34a 11 7.35a 12 7.46a 13 7.37a 14 7.35a 15 7.43a 16 7.42a 17 7.43a 18 7.44a 19 7.45a 20 7.61a 21 7.45a 22 3.16p 3 3.23p 6 3.21p 7 7.45a 10 7.45a 22 3.16p 3 3.23p 10 7.45a 11 <td>MEADOWBROOK RD & HARBERT CT
SEVEN MILE RD & REPSON DR
STORELEGN ST & SMOCK
OPPOLID ST & FRY RD
OPPOLID ST & FRY RD
OPPOLID ST & MARLYN ST
SEVEN MILE RD & MARDUR VL DR
SEVEN MILE RD & MORTHAULE PL DR
41849 ERST MILE W
FALLBROOK CT & WOODCREEK BLVD
WOODCREEK BLVD & WOODRIDGE CT
WANTERGREEN CR & EIGH TMILE W
EIGHT MILE W & SPRING LN
DAYFELLE DR & CUMBRIDGE CT
WINDRIDGE DR & WINDSOME DR
WINDRIDGE DR & WINDSOME DR
WINDRIDGE DR & WINDSOME DR
WINDRIDGE DR & WINDSOM RD
SEVEN MILE RD & MARDUR CT
SEVEN MILE RD & MARDUR CT
SEVEN MILE RD & MARDUR CT
SEVEN MILE RD & MARDWROK RD
MEXADOWBROOK RD & MARDERT CT
SEVEN MILE RD & MARDWROK RD
MEXADOWBROK RD & MARDERT CT
SEVEN MILE RD & MARDWROK RD
MEXADOWBROK RD & MARDERT CT
SEVEN MILE RD & MARDWROK RD
MEXADOWBROK RD & MARDWRIL ST
STOKELEGN ST & MARUYELL ST
STOKELEGN ST & MARDUR VL DR
SEVEN WILE RD & MARDUR VL DR
SEVEN WILE RD & MARDWRIL ST
STOKELEGN ST & MARDUR VL DR
SEVEN WILE RD & MARDUR VL DR
MEATHERFIELD DR & MARDUR VL DR
MEATHERFIELD DR & ANNETSORD DD
WEATHERFIELD DR & ANNETSORD DD
WEATHERFIELD RD & ANNET STORD DD
WEATHERFIELD DR & ANNET STORD DD
WEATHERFIELD DR & ANNET STORD DD
WEATHERFIELD RD & ANNET STORD DD
MEATHERFIELD RD & ANNET STORD DD
WEATHERFIELD RD & ANNET STO</td> <td>10 726a 11 727a 12 728a 13 728a 14 730a 15 736a Rm NMWD 1 316p 2 317p 3 318p 4 318p 5 74a 1 727a 2 742a 4 318p 5 74a 6 321p 7 334p 8 742a 6 742a 6 742a 7 747a 8 728p 1 322p 2 322p 3 323p 1 321p 2 322p 3 323p 1 321p 1 331p 13 322p 13 322p 13 321p 14 335p 15 342p</td> <td>16111 PARE VALLEY DR
CYTRESS POINT DR & LOG HELL RD
CYTRESS POINT DR & AUGUSTUL CT
4111 CYTRESS POINT DR
BROADMOOR N & BROADMOOR CR S
BROADMOOR N & BROADMOOR CR S
42523 Prestwick CR
4021 CATTAILE TR
40470 NORTHYLLE TR
40470 NORTHYLLE TR
40470 NORTHYLLE TR
40470 NORTHYLLE TR
40470 NORTHYLLE TR
40470 NORTHYLLE TR
50
45560 SXI MILE RD
DELTA DR & E NORTHYLLE TR
50
70
45560 SXI MILE RD
DELTA DR & E NORTHYLLE TR
50
70
40581 COACHWOOD CR
874 COACHWOOD CR
40583 COACHWOOD CR
40593 COACHWOOD CR
40593 COACHWOOD CR
40593 STONERVALE TR
71751 STONERVOE DR
40519 STONERVOE DR
405110 STONERVOE DR
40519 STONERVOE DR
40519 STONERVOE DR
40519 STONERV</td> <td>12 744 a 13 745 a AMERIMAN R.n. CAME 1 401 p 2 402 p 3 404 p 4 405 p 6 407 p 7 409 p 4 12 9 413 p 10 414 p 12 416 p 13 417 p 14 418 p Run CAME 1 815 a 2 817 a 3 818 a 4 820 a 6 822 a 7 825 a 9 827 a 10 829 a 11 150 a 2 1200 p 3 1202 p 11 150 a 2 1204 p 2 1205 p 3 1202 p 11 150 a 2 1205 p 3 1205 p 2<td>MURENY WAY & RUDENY GT
MURENY WAY & RUDENY GT
A3753 PARKSIDE DR</td><td>2 3.59 p 3 401 p 4 403 p 5 414 p 6 422 p 8 426 p 9 429 p Fun. NAMO 1 1201 p 2 1206 p 3 1214 p 5 1216 p 6 1217 p 7 1218 p 8 1221 p Rar: AIMO 1 402 p 2 403 p 4 404 p 5 405 p 6 407 p 9 409 p 10 410 p 13 413 p 14 414 p 16 417 p 17 418 p 10 410 p 12 413 a 3 821 a 6 822 a 6 823 a 1 812 a 6 823 a 1 812 a 1</td><td>22252 VASPLOS CT
49005 KINKE MILE RD W
2226 HULSOE CT
520 SOUTT ST
17130 STONEBROOK OR
44524 WHITE PINE CR E
44070 DEEP HOLLOW CR
66
47755 BELLAGIO
20490 WESTVIEW
21081 Equestion
49969 SEVEN MILE
1887 BAVEBRY
1887 BAVEDRY
199 CRESTBROOK
17477 MYSTIC VALLEY
10
2045 BECK RD
47500 BELLAGIO DR
RORENCE DR & RAVELLO CT
44002 FORT MILE W
20983 MAYBURY PARK DR
Equestion & ROENDO CT
21122 MAYBURY PARK DR
20450 WESTVEW DR
20120 WESTVEW DR
20120 WESTVEW DR
20120 WESTVEW DR
20120 WESTVEW DR
20120 WESTVEW DR
20120 WESTVEW DR
2013 SPRINGFIELD DR
816 SPRINGFIELD DR
816 SPRINGFIELD DR
816 SPRINGFIELD CT
4003 SPRINGFIELD DR
816 SPRINGFIELD DR
816 SPRINGFIELD CT
4003 SPRINGFIELD DR
21525 BECK RD
21525 BECK RD
21525 BECK RD
21525 BECK RD
21526 CR
1003 SPRINGFIELD DR
816 SPRINGFIELD DR
816 SPRINGFIELD DR
816 SPRINGFIELD DR
816 SPRINGFIELD CT
4000 EIGHT MILE W
20983 MAYBURY PARK DR
20120 WESTVEW DR
202516 WESTVEW DR
202516 WESTVEW DR
20250 MAYBURY PARK DR
20120 WESTVEW DR
20250 MAYBURY PARK DR</td></td>
 | MEADOWBROOK RD & HARBERT CT
SEVEN MILE RD & REPSON DR
STORELEGN ST & SMOCK
OPPOLID ST & FRY RD
OPPOLID ST & FRY RD
OPPOLID ST & MARLYN ST
SEVEN MILE RD & MARDUR VL DR
SEVEN MILE RD & MORTHAULE PL DR
41849 ERST MILE W
FALLBROOK CT & WOODCREEK BLVD
WOODCREEK BLVD & WOODRIDGE CT
WANTERGREEN CR & EIGH TMILE W
EIGHT MILE W & SPRING LN
DAYFELLE DR & CUMBRIDGE CT
WINDRIDGE DR & WINDSOME DR
WINDRIDGE DR & WINDSOME DR
WINDRIDGE DR & WINDSOME DR
WINDRIDGE DR & WINDSOM RD
SEVEN MILE RD & MARDUR CT
SEVEN MILE RD & MARDUR CT
SEVEN MILE RD & MARDUR CT
SEVEN MILE RD & MARDWROK RD
MEXADOWBROOK RD & MARDERT CT
SEVEN MILE RD & MARDWROK RD
MEXADOWBROK RD & MARDERT CT
SEVEN MILE RD & MARDWROK RD
MEXADOWBROK RD & MARDERT CT
SEVEN MILE RD & MARDWROK RD
MEXADOWBROK RD & MARDWRIL ST
STOKELEGN ST & MARUYELL ST
STOKELEGN ST & MARDUR VL DR
SEVEN WILE RD & MARDUR VL DR
SEVEN WILE RD & MARDWRIL ST
STOKELEGN ST & MARDUR VL DR
SEVEN WILE RD & MARDUR VL DR
MEATHERFIELD DR & MARDUR VL DR
MEATHERFIELD DR & ANNETSORD DD
WEATHERFIELD DR & ANNETSORD DD
WEATHERFIELD RD & ANNET STORD DD
WEATHERFIELD DR & ANNET STORD DD
WEATHERFIELD DR & ANNET STORD DD
WEATHERFIELD RD & ANNET STORD DD
MEATHERFIELD RD & ANNET STORD DD
WEATHERFIELD RD & ANNET STO | 10 726a 11 727a 12 728a 13 728a 14 730a 15 736a Rm NMWD 1 316p 2 317p 3 318p 4 318p 5 74a 1 727a 2 742a 4 318p 5 74a 6 321p 7 334p 8 742a 6 742a 6 742a 7 747a 8 728p 1 322p 2 322p 3 323p 1 321p 2 322p 3 323p 1 321p 1 331p 13 322p 13 322p 13 321p 14 335p 15 342p
 | 16111 PARE VALLEY DR
CYTRESS POINT DR & LOG HELL RD
CYTRESS POINT DR & AUGUSTUL CT
4111 CYTRESS POINT DR
BROADMOOR N & BROADMOOR CR S
BROADMOOR N & BROADMOOR CR S
42523 Prestwick CR
4021 CATTAILE TR
40470 NORTHYLLE TR
40470 NORTHYLLE TR
40470 NORTHYLLE TR
40470 NORTHYLLE TR
40470 NORTHYLLE TR
40470 NORTHYLLE TR
50
45560 SXI MILE RD
DELTA DR & E NORTHYLLE TR
50
70
45560 SXI MILE RD
DELTA DR & E NORTHYLLE TR
50
70
40581 COACHWOOD CR
874 COACHWOOD CR
40583 COACHWOOD CR
40593 COACHWOOD CR
40593 COACHWOOD CR
40593 STONERVALE TR
71751 STONERVOE DR
40519 STONERVOE DR
405110 STONERVOE DR
40519 STONERVOE DR
40519 STONERVOE DR
40519 STONERV | 12 744 a 13 745 a AMERIMAN R.n. CAME 1 401 p 2 402 p 3 404 p 4 405 p 6 407 p 7 409 p 4 12 9 413 p 10 414 p 12 416 p 13 417 p 14 418 p Run CAME 1 815 a 2 817 a 3 818 a 4 820 a 6 822 a 7 825 a 9 827 a 10 829 a 11 150 a 2 1200 p 3 1202 p 11 150 a 2 1204 p 2 1205 p 3 1202 p 11 150 a 2 1205 p 3 1205 p 2 <td>MURENY WAY & RUDENY GT
MURENY WAY & RUDENY GT
A3753 PARKSIDE DR</td> <td>2 3.59 p 3 401 p 4 403 p 5 414 p 6 422 p 8 426 p 9 429 p Fun. NAMO 1 1201 p 2 1206 p 3 1214 p 5 1216 p 6 1217 p 7 1218 p 8 1221 p Rar: AIMO 1 402 p 2 403 p 4 404 p 5 405 p 6 407 p 9 409 p 10 410 p 13 413 p 14 414 p 16 417 p 17 418 p 10 410 p 12 413 a 3 821 a 6 822 a 6 823 a 1 812 a 6 823 a 1 812 a 1</td> <td>22252 VASPLOS CT
49005 KINKE MILE RD W
2226 HULSOE CT
520 SOUTT ST
17130 STONEBROOK OR
44524 WHITE PINE CR E
44070 DEEP HOLLOW CR
66
47755 BELLAGIO
20490 WESTVIEW
21081 Equestion
49969 SEVEN MILE
1887 BAVEBRY
1887 BAVEDRY
199 CRESTBROOK
17477 MYSTIC VALLEY
10
2045 BECK RD
47500 BELLAGIO DR
RORENCE DR & RAVELLO CT
44002 FORT MILE W
20983 MAYBURY PARK DR
Equestion & ROENDO CT
21122 MAYBURY PARK DR
20450 WESTVEW DR
20120 WESTVEW DR
20120 WESTVEW DR
20120 WESTVEW DR
20120 WESTVEW DR
20120 WESTVEW DR
20120 WESTVEW DR
2013 SPRINGFIELD DR
816 SPRINGFIELD DR
816 SPRINGFIELD DR
816 SPRINGFIELD CT
4003 SPRINGFIELD DR
816 SPRINGFIELD DR
816 SPRINGFIELD CT
4003 SPRINGFIELD DR
21525 BECK RD
21525 BECK RD
21525 BECK RD
21525 BECK RD
21526 CR
1003 SPRINGFIELD DR
816 SPRINGFIELD DR
816 SPRINGFIELD DR
816 SPRINGFIELD DR
816 SPRINGFIELD CT
4000 EIGHT MILE W
20983 MAYBURY PARK DR
20120 WESTVEW DR
202516 WESTVEW DR
202516 WESTVEW DR
20250 MAYBURY PARK DR
20120 WESTVEW DR
20250 MAYBURY PARK DR</td>
 | MURENY WAY & RUDENY GT
MURENY WAY & RUDENY GT
A3753 PARKSIDE DR | 2 3.59 p 3 401 p 4 403 p 5 414 p 6 422 p 8 426 p 9 429 p Fun. NAMO 1 1201 p 2 1206 p 3 1214 p 5 1216 p 6 1217 p 7 1218 p 8 1221 p Rar: AIMO 1 402 p 2 403 p 4 404 p 5 405 p 6 407 p 9 409 p 10 410 p 13 413 p 14 414 p 16 417 p 17 418 p 10 410 p 12 413 a 3 821 a 6 822 a 6 823 a 1 812 a 6 823 a 1 812 a 1 | 22252 VASPLOS CT
49005 KINKE MILE RD W
2226 HULSOE CT
520 SOUTT ST
17130 STONEBROOK OR
44524 WHITE PINE CR E
44070 DEEP HOLLOW CR
66
47755 BELLAGIO
20490 WESTVIEW
21081 Equestion
49969 SEVEN MILE
1887 BAVEBRY
1887 BAVEDRY
199 CRESTBROOK
17477 MYSTIC VALLEY
10
2045 BECK RD
47500 BELLAGIO DR
RORENCE DR & RAVELLO CT
44002 FORT MILE W
20983 MAYBURY PARK DR
Equestion & ROENDO CT
21122 MAYBURY PARK DR
20450 WESTVEW DR
20120 WESTVEW DR
20120 WESTVEW DR
20120 WESTVEW DR
20120 WESTVEW DR
20120 WESTVEW DR
20120 WESTVEW DR
2013 SPRINGFIELD DR
816 SPRINGFIELD DR
816 SPRINGFIELD DR
816 SPRINGFIELD CT
4003 SPRINGFIELD DR
816 SPRINGFIELD DR
816 SPRINGFIELD CT
4003 SPRINGFIELD DR
21525 BECK RD
21525 BECK RD
21525 BECK RD
21525 BECK RD
21526 CR
1003 SPRINGFIELD DR
816 SPRINGFIELD DR
816 SPRINGFIELD DR
816 SPRINGFIELD DR
816 SPRINGFIELD CT
4000 EIGHT MILE W
20983 MAYBURY PARK DR
20120 WESTVEW DR
202516 WESTVEW DR
202516 WESTVEW DR
20250 MAYBURY PARK DR
20120 WESTVEW DR
20250 MAYBURY PARK DR |
| Run. IMALD 1 320p 3 322p 3 321p 4 7.35a 2 7.41a 6 7.42a 7 7.44a 8.m. PHLD 1 3.19p 2 3.21p 4 3.22p 6 3.24p 7 3.31p Run. PHLP 1 7.45a 7 7.45a 8 3.42p 1
 | CS White Pross DR & BRAYDON CT White Pross DR & BRAYDON CT White Pross DR & BRAYDON CT RYINE DR & VIOLET LN IRVINE DR & WOLET LN IRVINE DR & MOORGATE ST 22220 ANNA MARIA CT OS White Pross DR & BRAYDON CT IFVINE DR & B VOLET LN IFVINE DR & B VOLET LN < | 16 342p 17 344p 18 342p 18 345p 19 346p 20 347p 21 345p 22 349p 23 352p 24 352p 25 354p 26 355p Run. DMVPP 1 723a 3 723a
 3 723a 4 725a 5 726a 6 727a 3 733a 10 734a 11 735a 12 736a 13 737a 14 738a 15 743a 16 742a 27 745a 20 745a 21 745a 22 751a 3150p 321p 2 3150p 3 743a 1 735a 2 757a </td <td>MEADOWSROOK RD & HARSON DR
STORELEGH ST & SMOCK
OPPOLID ST & FRY RD
OPPOLID ST & FRY RD
OPPOLID ST & MAXIVEL ST
STORELEIGH ST & MARIVEST
SEVEN MALE RD & NORTHRIDGE DR
CARDENE WAY & NORTHRIDGE DR
SEVEN MALE RD & MARSOLR VL DR
SEVEN MALE RD & MARSOLR VL DR
SEVEN MALE RD & MARSOLR VL DR
SEVEN MALE RD & MORTHRILLE PL DR
HARS EGHT MALE W
FALLBROK CT & WOODCREEK BLYD
WOODCREEK BLYD & WOODCREEK
SEVEN MALE W & SPRANG LN
DAYFELLE DR & CAMBRIDGE CT
SEVEN MALE W & STANG LN
DAYFELLE DR & CAMBRIDGE CT
SEVEN MALE RD & WANCR DGE DR
SEVEN WALE RD & MAXCRIDGE DR
SEVEN WALE RD & MAXCRIDGE DR
SEVEN WALE RD & MAXCRIDGE DR
CARDENE WAY & MORTHRIDGE DR
SEVEN WALE RD & MAXCRIL ST
PARK LIN & RAYBLEN DR
NUGHTSFORD RD & MAXCHIL ST
PARK LIN & RAYBLEN DR
NUGHTSFORD RD & CONNTRY KNOLL DR
AXYG CR & BEDLEY WAY
17006 AXYG CR
15894 MORTHYLLE RD
RAYBLRN DR & MAXCRIL ST
PARK LN & RAYBLEN DR
NUGHTSFORD RD & WATTE HAVEN DR
WATHERFELD DR & MAXCRIL ST
PARK LN & RAYBLEN DR
NUGHTSFORD RD & WATTE HAVEN DR
WATHERFELD DR & MAXCRIL ST
PARK LN & RAYBLEN DR
NUGHTSFORD RD & MAXCRIL ST
PARK LN & RAYBLEND RA
NOGHTSFORD RD & SCINC LN
SCENC HARBOUR DR & CONSTRY KNOLL DR
AXYG CANSWOOD DR
WATHERFELD DR & MAXCRIL ST
PARK LN & RAYBLEND RA
SCENC HARBOUR DR & CRYSTAL LAKE DR
SCENC HARBOUR DR & CRYSTAL LAKE DR
SCENC HARBOUR DR & CRYSTAL LAKE DR
NOCHE</td> <td>10 726a 11 727a 12 728a 13 728a 14 730a 15 730a 16 733a 17 734a 18 736a 10 316p 2 742a 3 317p 3 317p 3 318p 4 318p 5 320p 6 321p 7 334p 1 742a 4 743a 5 744a 6 745a 7 742a 6 755 7 322p 3 323p 4 322p 3 323p 13 322p 13 322p 13 322p 13 333p 14 335p 15 336p 15 336p 16 743a</td> <td>16111 PARE VALLEY OR
CYPRESS POINT DR & Jupper Hils DR
15047 Jupper Hils DR
CYPRESS POINT DR & Jupper Hils DR
15047 Jupper Hils DR
CYPRESS POINT DR & JUDPER Hils DR
BROADMOOR N & BROADMOOR CR S
BROADMOOR N & BROADMOOR CR S
40231 NORTHYALLE TR
FAIRFIELD CT & COACHWOOD CR
40254 COACHWOOD CR
40254 COACHWOOD CR
40254 COACHWOOD CR
40254 COACHWOOD CR
40253 NORTHYALLE TR
FAIRFIELD CT & COACHWOOD CR
40253 NORTHYALLE TR
FAIRFIELD CT & COACHWOOD CR
40254 COACHWOOD CR
40254 COACHWOOD CR
40254 COACHWOOD CR
40255 NORTHYALLE TR
FAIRFIELD CT & COACHWOOD CR
40256 NORTHYALLE TR
FAIRFIELD CT & COACHWOOD CR
40256 COACHWOOD CR
40256 CR ANDAR WOOD DR
MANOR WOOD DR & CLAIRMONT CR F
CLAIRMONT CR W & STONERIDGE CT
18212 PARKSHORE DR
40503 STONERDOE R & STONERIDGE DR
40503 STONERDOE DR
40503 STONERDOE DR
40503 STONERDOE DR
40505 CN A BIDDE CT
18216 CRAIND VISTA
71755 RIDGE RD
717455 RIDGE RD
717455 RIDGE RD
717455 RIDGE RD
717455 RIDGE RD
717455 RIDGE RD
717454 RIDGE CT
18210 RINGHAMPTON DR
42525 BINGHAMPTON CT
43570 BINGHAMPTON DR
42525 BINGHAMPTON CT
43570 BINGHAMPTON DR
43570 SINGERDOE DR
71744 PARSSHORE DR
71744 PARSSHORE DR
71744 PARSSHORE DR
71744 PARSSHORE DR
71744 PARSSHORE DR
71745 RIDGE RD
71745 RIDGE CT
726
60003 TOURHAMENT DR & MANOR WOOD DR
71744 PARSSHORE DR
717</td> <td>12 744 a 13 745 a AMERIMAN R.n. CAME 1 401 p 4 405 p 3 404 p 4 405 p 4 405 p 4 405 p 6 407 p 7 409 p 8 12 p 9 413 p 10 £14 p 11 416 p 12 416 p 13 417 p 14 418 p Run CAME 1 815 a 2 817 a 3 818 a 4 819 a 5 820 a 6 822 a 10 829 a 11 829 a 11 829 a 12 1200 p 2 1200 p 3 1202 p 1 1203 p 1 1203 p 2 1200 p 3<!--</td--><td>MURDENY WAY & RUDENY GT
MURDENY WAY & RUDENY GT
A3753 PARKSIDE DR</td><td>2 3.59 p 3 401 p 4 403 p 5 414 p 6 422 p 8 426 p 9 429 p Fun. NAMO 1 1201 p 2 1206 p 3 1217 p 7 1218 p 8 1221 p 9 1221 p 8 122 p 9 1221 p 8 122 p 9 122 1 p 8 122 p 9 122 1 p 9 12 1 2 p 1 403 p 4 404 p 2 403 p 4 404 p 5 405 p 6 405 p 7 407 p 9 409 p 10 410 p 11 412 p 13 413 p 16 417 p 17 418 p 10 825 a <</td><td>2225 VASPLOS CT
49005 KINE MILE RD W
2226 HULSDE CT
520 SOUTT ST
17130 STONEBROOK OR
44524 WHITE PINE CIR E
44070 DEEP HOLLOW CIR
66
47755 BELLAGIO
20190 WESTVIEW
20181 Equestion
49969 SEVEN MILE
1887 BUYERRY
1887 BUYER
1000 SPRUKER B & AVELIO CT
4000 BEILAGIO DR
1001 SPRUKERY PARK DR
20120 WESTVEW DR
20120 WESTVEW DR
20120 WESTVEW DR
20120 WESTVEW DR
20120 WESTVEW DR
20120 WESTVEW DR
20130 SPRUKERLD CT
47505 BULAGIO DR
1003 SPRUKERLD CT
47505 BULAGIO DR
20150 WESTVEW DR
20150</td></td>
 | MEADOWSROOK RD & HARSON DR
STORELEGH ST & SMOCK
OPPOLID ST & FRY RD
OPPOLID ST & FRY RD
OPPOLID ST & MAXIVEL ST
STORELEIGH ST & MARIVEST
SEVEN MALE RD & NORTHRIDGE DR
CARDENE WAY & NORTHRIDGE DR
SEVEN MALE RD & MARSOLR VL DR
SEVEN MALE RD & MARSOLR VL DR
SEVEN MALE RD & MARSOLR VL DR
SEVEN MALE RD & MORTHRILLE PL DR
HARS EGHT MALE W
FALLBROK CT & WOODCREEK BLYD
WOODCREEK BLYD & WOODCREEK
SEVEN MALE W & SPRANG LN
DAYFELLE DR & CAMBRIDGE CT
SEVEN MALE W & STANG LN
DAYFELLE DR & CAMBRIDGE CT
SEVEN MALE RD & WANCR DGE DR
SEVEN WALE RD & MAXCRIDGE DR
SEVEN WALE RD & MAXCRIDGE DR
SEVEN WALE RD & MAXCRIDGE DR
CARDENE WAY & MORTHRIDGE DR
SEVEN WALE RD & MAXCRIL ST
PARK LIN & RAYBLEN DR
NUGHTSFORD RD & MAXCHIL ST
PARK LIN & RAYBLEN DR
NUGHTSFORD RD & CONNTRY KNOLL DR
AXYG CR & BEDLEY WAY
17006 AXYG CR
15894 MORTHYLLE RD
RAYBLRN DR & MAXCRIL ST
PARK LN & RAYBLEN DR
NUGHTSFORD RD & WATTE HAVEN DR
WATHERFELD DR & MAXCRIL ST
PARK LN & RAYBLEN DR
NUGHTSFORD RD & WATTE HAVEN DR
WATHERFELD DR & MAXCRIL ST
PARK LN & RAYBLEN DR
NUGHTSFORD RD & MAXCRIL ST
PARK LN & RAYBLEND RA
NOGHTSFORD RD & SCINC LN
SCENC HARBOUR DR & CONSTRY KNOLL DR
AXYG CANSWOOD DR
WATHERFELD DR & MAXCRIL ST
PARK LN & RAYBLEND RA
SCENC HARBOUR DR & CRYSTAL LAKE DR
SCENC HARBOUR DR & CRYSTAL LAKE DR
SCENC HARBOUR DR & CRYSTAL LAKE DR
NOCHE | 10 726a 11 727a 12 728a 13 728a 14 730a 15 730a 16 733a 17 734a 18 736a 10 316p 2 742a 3 317p 3 317p 3 318p 4 318p 5 320p 6 321p 7 334p 1 742a 4 743a 5 744a 6 745a 7 742a 6 755 7 322p 3 323p 4 322p 3 323p 13 322p 13 322p 13 322p 13 333p 14 335p 15 336p 15 336p 16 743a
 | 16111 PARE VALLEY OR
CYPRESS POINT DR & Jupper Hils DR
15047 Jupper Hils DR
CYPRESS POINT DR & Jupper Hils DR
15047 Jupper Hils DR
CYPRESS POINT DR & JUDPER Hils DR
BROADMOOR N & BROADMOOR CR S
BROADMOOR N & BROADMOOR CR S
40231 NORTHYALLE TR
FAIRFIELD CT & COACHWOOD CR
40254 COACHWOOD CR
40254 COACHWOOD CR
40254 COACHWOOD CR
40254 COACHWOOD CR
40253 NORTHYALLE TR
FAIRFIELD CT & COACHWOOD CR
40253 NORTHYALLE TR
FAIRFIELD CT & COACHWOOD CR
40254 COACHWOOD CR
40254 COACHWOOD CR
40254 COACHWOOD CR
40255 NORTHYALLE TR
FAIRFIELD CT & COACHWOOD CR
40256 NORTHYALLE TR
FAIRFIELD CT & COACHWOOD CR
40256 COACHWOOD CR
40256 CR ANDAR WOOD DR
MANOR WOOD DR & CLAIRMONT CR F
CLAIRMONT CR W & STONERIDGE CT
18212 PARKSHORE DR
40503 STONERDOE R & STONERIDGE DR
40503 STONERDOE DR
40503 STONERDOE DR
40503 STONERDOE DR
40505 CN A BIDDE CT
18216 CRAIND VISTA
71755 RIDGE RD
717455 RIDGE RD
717455 RIDGE RD
717455 RIDGE RD
717455 RIDGE RD
717455 RIDGE RD
717454 RIDGE CT
18210 RINGHAMPTON DR
42525 BINGHAMPTON CT
43570 BINGHAMPTON DR
42525 BINGHAMPTON CT
43570 BINGHAMPTON DR
43570 SINGERDOE DR
71744 PARSSHORE DR
71744 PARSSHORE DR
71744 PARSSHORE DR
71744 PARSSHORE DR
71744 PARSSHORE DR
71745 RIDGE RD
71745 RIDGE CT
726
60003 TOURHAMENT DR & MANOR WOOD DR
71744 PARSSHORE DR
717 | 12 744 a 13 745 a AMERIMAN R.n. CAME 1 401 p 4 405 p 3 404 p 4 405 p 4 405 p 4 405 p 6 407 p 7 409 p 8 12 p 9 413 p 10 £14 p 11 416 p 12 416 p 13 417 p 14 418 p Run CAME 1 815 a 2 817 a 3 818 a 4 819 a 5 820 a 6 822 a 10 829 a 11 829 a 11 829 a 12 1200 p 2 1200 p 3 1202 p 1 1203 p 1 1203 p 2 1200 p 3 </td <td>MURDENY WAY & RUDENY GT
MURDENY WAY & RUDENY GT
A3753 PARKSIDE DR</td> <td>2 3.59 p 3 401 p 4 403 p 5 414 p 6 422 p 8 426 p 9 429 p Fun. NAMO 1 1201 p 2 1206 p 3 1217 p 7 1218 p 8 1221 p 9 1221 p 8 122 p 9 1221 p 8 122 p 9 122 1 p 8 122 p 9 122 1 p 9 12 1 2 p 1 403 p 4 404 p 2 403 p 4 404 p 5 405 p 6 405 p 7 407 p 9 409 p 10 410 p 11 412 p 13 413 p 16 417 p 17 418 p 10 825 a <</td> <td>2225 VASPLOS CT
49005 KINE MILE RD W
2226 HULSDE CT
520 SOUTT ST
17130 STONEBROOK OR
44524 WHITE PINE CIR E
44070 DEEP HOLLOW CIR
66
47755 BELLAGIO
20190 WESTVIEW
20181 Equestion
49969 SEVEN MILE
1887 BUYERRY
1887 BUYER
1000 SPRUKER B & AVELIO CT
4000 BEILAGIO DR
1001 SPRUKERY PARK DR
20120 WESTVEW DR
20120 WESTVEW DR
20120 WESTVEW DR
20120 WESTVEW DR
20120 WESTVEW DR
20120 WESTVEW DR
20130 SPRUKERLD CT
47505 BULAGIO DR
1003 SPRUKERLD CT
47505 BULAGIO DR
20150 WESTVEW DR
20150</td>
 | MURDENY WAY & RUDENY GT
MURDENY WAY & RUDENY GT
A3753 PARKSIDE DR | 2 3.59 p 3 401 p 4 403 p 5 414 p 6 422 p 8 426 p 9 429 p Fun. NAMO 1 1201 p 2 1206 p 3 1217 p 7 1218 p 8 1221 p 9 1221 p 8 122 p 9 1221 p 8 122 p 9 122 1 p 8 122 p 9 122 1 p 9 12 1 2 p 1 403 p 4 404 p 2 403 p 4 404 p 5 405 p 6 405 p 7 407 p 9 409 p 10 410 p 11 412 p 13 413 p 16 417 p 17 418 p 10 825 a < | 2225 VASPLOS CT
49005 KINE MILE RD W
2226 HULSDE CT
520 SOUTT ST
17130 STONEBROOK OR
44524 WHITE PINE CIR E
44070 DEEP HOLLOW CIR
66
47755 BELLAGIO
20190 WESTVIEW
20181 Equestion
49969 SEVEN MILE
1887 BUYERRY
1887 BUYER
1000 SPRUKER B & AVELIO CT
4000 BEILAGIO DR
1001 SPRUKERY PARK DR
20120 WESTVEW DR
20120 WESTVEW DR
20120 WESTVEW DR
20120 WESTVEW DR
20120 WESTVEW DR
20120 WESTVEW DR
20130 SPRUKERLD CT
47505 BULAGIO DR
1003 SPRUKERLD CT
47505 BULAGIO DR
20150 WESTVEW DR
20150 |

148	NORTH	MILLE RECORD-Thursday, August 28,	2008											
7 3	3:27 p 3:28 p 3:31 p	WAANSBORDUCH LALIS MYSTIC FOREST 23296 MYSTIC FOREST 43601 COTTISFORD ST	2	3 10 p 3 14 p	23 41318 RAYBURN DR 17212 VICTOR DR	11 Rur. 1	3.39 p Gamap 7.34 a	47753 SEVEN MALE RD 09 10735 SCX MALE RD	1	744 a VMMD 319 p	16020 CRYSTAL DOWINS E 49 CRYSTAL DOWINS E & TOURNAMENT DR	Run.		LEMENTARY 18 BLOOMCREST & CLEMENT RD
10 3	133 p 134 p 135 p	COTTISFORD CT & COTTISFORD ST 44114 WYNGATE DR 44244 CHEDWORTH DR	-	327 p UHILP	10359 SOX MILE RD 23	2 3 4	7.38 x 7 40 x 7 40 x	19238 MAYBURY LN 49711 Seven Male Rd 49675 Seven Male Rd	2 3 4	320 p 321 p 322 p	PMEHURST OR & TOURNAMENT DR 46478 PINEHURST CIR PINEHURST CIR & TOURNAMENT DR	3	1202 p 1203 p 1205 p	19740 CLEMENT NEESON ST & CLEVENT RD 19060 DAK LEAF
12 3	3.40 p	43455 VERU CT	1 2	722 a 737 a 740 a	10359 SIX MILE RD 41318 RAYBURN DR 17212 VICTOR DR	5 6 7	7411 7421 7441	49575 SEVEN MALE RD STONEWATER BLVD & SEVEN MALE RD 18806 OVERLOOK TR	5 6 7	325 p 327 p 328 p	860x RD & CURTIS 18347 WOODBURY CT 18489 F0X HOLLOW CT	5	12:06 p 12:07 p	18854 VALENCIA 18830 VALENCIA
1 7	XILP 7.36 1 7.38 1	MAYO DR & NINE MILE RO W 43643 NINE MILE RO W	Run. 1	Gard	45	8 9 10	7452 7461 7461	47873 SEVEN MALE RD 47775 SEVEN MALE RD 47753 SEVEN MALE RD	8 9 10	329 p 3.31 p 3.32 p	BLUE HERON & BLUE HERON DR E 17875 BECK RD 47690 PWE CREEK CT	8 9	1208 p 1212 p 1212 p	PICIFORD CT & PICKFORD ST 18100 STONEBROOK 17837 STONEBROOK
4 7	7.39 a 7 41 a 7 42 a	22323 CHELSEA UN Mystic Blyd & Mystic Forest Castlewood & Bennington Dr	2	325 p 326 p 327 p	CRESTBROOK DR & BRIAR RIGGE LN CRESTBROOK DR & HIDDEN PTE DR TAMARACK TR & STARLITE RUN	11	7474	18810 BECK RD	11 12	334p 335p	47682 ARBOR TR SHERWOOD LN & OXFORD CT		1215 p 1220 p	17410 ROLLING WOS 20220 BECK
7 1	746 a 745 a 748 a	WWASBORDUCK LN & MYSTIC FOREST 23298 MYSTIC FOREST 43601 COTTISFORD ST	5	329p 330p 331p	HEARTSIDE WAY & N STAR WAY Crestbrook or & N Star Way Crestbrook or & Teton Ridge or	Run. 1 2	ными) 319 р 321 р	46 Aspen Ridge RD & Birchwood DR Stonebrook DR & Stonebrook Ct	13 14 15	336p 337p 338p	16397 Sherwood LN 16583 Sherwood LN Sherwood LN & Forest Ct	1	BMOR 3.58 p 3.59 p	os 17295 Stonebrook or 17892 Stonebrook ct
9 7 10 7	7.50 a 7.51 a	COTTISFORD CT & COTTISFORD ST 44114 WYNGATE DR	7 8	3 31 p 3 33 p 3 34 p	HEATHER RIDGE DR & BAYBERRY WAY ROSE TER & BAYBERRY WAY HEATHER RIDGE DR & ROSE TER	3 4 5	322 p 323 p 324 p	17672 Stonebrook Dr. Cranbrook Dr. & Stonebrook Dr. 17295 Stonebrook Dr.	16 17 18	339p 341p 342p	Forest dr. & Horseshoe dr. 16957 Lochmoor Cir. E Lyonhurst Cir. & Lochmoor Cir. E	3 4	400 p 401 p	17672 STONEBROOK DR CRANBROOK DR & RUSTIC HILL DR
Run. H	754a HXLD	43495 VERO CT 33	10	3 35 p	HEATHER RIDGE DR & BAYBERRY WAY	6 7	3.26 p 3.26 p	HILLTOP VIEW DR & RED OAK OR HILLTOP VIEW DR & DEER PATH DR		VNMP 7261	49	6 7	402 p 403 p 404 p	17566 HILLTOP VIEW DR 17589 ROLLING WOS CIR 17490 ROLLING WOS CIR
2 3	320 p 323 p 324 p	GREENRIDGE DR & WOODBEND DR MAYBURY PARK DR & Equestran RICHMOND & MAYBURY PARK DR	1	0-01_P 7.32 a 7.33 a	45 Crestbrook Dr & Briar Ridge LN Crestbrook Dr & Hidden Pte Dr	8 9 10	327 p 328 p 328 p	HILLTOP VIEW DR & AUSTIC HILL DR 17613 ROLLING WDS CIR 17545 ROLLING WDS CIR	2 3	727 a 728 a	CRYSTAL DOWNS E & TOURNAMENT DR PINEHURST DR & TOURNAMENT DR 46478 PINEHURST CIR	9	404p 405p 406p	FOX TRAIL LN & ROLLING WOS CIR 17337 ROLLING WOS CIR 17410 ROLLING WOS CIR
5 3	326 p 333 p 34 p	20115 WESTVIEW OR 49770 SEVEN MILE RO SEVEN MILE RO & MAYBURY LN	4	7.34 a 7.36 a 7.37 a	TAMARAOK TR & STARLITE RUN HEARTSIDE WAY & N STAR WAY CRESTBROOK OR & N STAR WAY	11 12	3.29 p 3 31 p	rolling was ar & fox trail un Red oak dr & tall pines Ct	4 5 6	729 a 7.33 a 7.34 a	PINEHURST CIR & TOURNAMENT DR BECK RD & CURTIS 18489 FOX HOLLOW CT	11 12	407 p 408 p 409 p	17510 DEER PATH DR HILLTOP VIEW DR & DEER PATH DR 46575 RED DAK DR
7 3 8 3	335 p 336 p	VIA PIAZZA & SEVEN MILE RD 50991 SEVEN MILE RD	6 7	7.38 a 7.38 a 7.40 a	CRESTBROOK OR & TETON RIOGE DR HEATHER RIDGE DR & BAYBERRY WAY ROSE TER & BAYBERRY WAY	Run. 1 2	-10/10/2 7 41 a 7 42 a	46 RED OAK OR & TALL PINES CT RED OAK OR & HILLTOP VIEW OR	7 8 9	7.35 ± 7.37 ± 7.38 ±	18347 WOODBURY CT BLUE HERON & BLUE HERON OR E BLUE HERON DR E & BLUE HERON DR S	14 15	4 10 p	46908 RED DAK DR RED DAK DR & TALL PINES CT
Run III	3 40 p HXLP	9620 CHU68 RD 33	9	741a 742a	HEATHER RIDGE DR & ROSE TER HEATHER RIDGE DR & BAYBERRY WAY	3	7432	HILLTOP VIEW DR & DEER PATH DR 17510 DEER PATH DR	10 11 12	7.39 a 7 40 a 7 41 a	17875 BECK RD 47690 PINE CREEK CT 47687 ARBOR TR	17	413 p 414 p 415 p	18208 WOODBURY CT 18425 FOX HOLLOW CT 18810 BECK RD
2 7	1251 1251 1261	49770 SEVEN MILE RO SEVEN MILE RO & MAYBURY LN VIA PIAZZA & SEVEN MILE RO	Run: . 1	2HFLD 3.14 p	12 17892 STONEBROOK CT	5 6 7	7462 7451 7461	ROLLING WOS CIR & FOX TRAIL LN 17545 ROLLING WOS CIR 17613 ROLLING WOS CIR	13 54	7431	SHERWOOD LN & OXFORD CT 16593 SHERWOOD LN		BMOR 821 2	06 17892 STONEBROOK CT
4 7 5 7	7 27 a 7 31 a 7 37 a	50991 Seven Mile Rd 9620 Chubb Rd 20115 Westview Dr	3	3.15 p 3.17 p 3.18 p	Rustic Hill dr & Cranbrook dr 17589 Rolling WDS Cir Rolling WDS Cir & Deer Path Dr	8 9 10	7471 7481 7491	HILLTOP VIEW DR & RUSTIC HILL DR CRANBROOK DR & STONEBROOK DR 17672 STONEBROOK DR	13 16 17	744 z 746 z 748 z	16397 Sherwood LN Forest dr & Horseshoe dr Lyonhurst cir & Lochmoor cir e	2 3	822 1 823 1 824 1	17711 STONEBROOK DR CRAMBROOK DR & RUSTIC HILL DR 17566 HILLTOP VIEW DR
7 7	7402	RICHINONO & MAYBURY PARK DR MAYBURY PARK DR & Equestran	5 6	3.18p 3.20p 3.23p	17781 ROLLING WOS CR TALL PUNES CT & RED DAX DR 18443 FOX HOLLOW	11 12 13	750a 751a 754a	18000 STONEBROOK CT 17295 STONEBROOK DR ASPEN RJOGE RD & BIRCHWOOD DR	18 Burc	7 49 a WMMD	16957 LOCHMOOR CIR E	5 6	8251 8251	17589 ROLLING WOS CIR 17490 ROLLING WDS CIR
Run. J	7 44 a HillD	WOODBEND DR & GREENRIDGE DR	8	324 0	18273 WOODBURY	Run.	LMMD	29	1 2 3	329 p 330 p 331 p	18585 SHELDON RD SHELDON RD & THORNAPPLE IN CHERRY RIDGE & SHELDON RD	8 9	826 a 827 a 827 a	FOX TRAIL UN & ROLLING WOS CIR Rolling wos cir & deer Path Dr 17337 Rolling wos cir
2 3	3:30 p 3 31 p 3:31 p	47305 SEVEN MILE RD 47041 SEVEN MILE RD SEVEN MILE RD & Beha Vista CT	1	7.32 a 7.33 a	12 18443 FOX HOLLOW 18279 WOODBURY	1 2 3	3 19 p 3 23 p 3 23 p	YERKES AVE & BEAL 18715 IMNSBROOK DR 18675 IMNSBROOK DR	4 5	3.31 p 3.33 p	18101 SHELDON RD ORCHARD RIDGE RD & WHITE PINE CIR E	11	8.28 a 8.29 a 8 30 a	17410 ROLLING WOS CIR HILLTOP VIEW DR & DEER PATH DR 46575 RED DAX DR
5 3	3:33 p 3:35 p 3:37 p	SEVEN MULE RD & OAK LEAF LN 607 FAIRBROOK ST ORCHARD DR & SCOTT ST	4	7.35 a 7.37 a 7.37 a	TALL PINES CT & RED OAK DR 17781 ROLLING WOS CIR ROLLING WOS CIR & DEER PATH DR	4 5 6	3 26 p 3 28 p 3 28 p	SILVER SPRING OR & SWAN LAKE DR Silver Spring dr & Crystal Lake Dr Silver Spring dr & Northville PL Dr	6 7 8	3.34 p 3.36 p 3.37 p	orchard Ridge RD & White Pine Cir E Oak Hill dr & White Pine Cir W 44498 White Pine Cir W	14	831 a 832 a 835 a	46905 RED OAK DR RED OAK OR & TALL PINES CT 18208 WOODBURY CT
7 3	3:38 p 3:40 p	45882 SEVEN MALE RD 46860 SEVEN MALE RD AUTUMN RIDGE DR & SEVEN M LE RD	6 7	7.38 a 7 40 a 7 41 a	17589 ROLLING WOS CIR RUSTIC HILL DR & CRANSROOK DR 17892 STONEBROOK CT	7 8 9	329 p 330 p 3.31 p	Silver Spring Dr & Crystal Lake Dr Silver Spring Dr & Lake Success Dr Silver Spring Dr & Scenic Ln	9 10 13	3 38 p 3:39 p 3 43 p	WHITE PINE CIR W & LARCHWOOD DR LARCHWOOD DR & WHITE PINE CIR E SIX MILE RD & Larchavon WAY	16	8 36 L 8.37 a	18425 FOX HOLLOW CT 18310 BEOK RD
10 3 11 3	3.41 p 3:43 p 3:43 p	47122 MAIN ST W MAIN ST W & WESTHILL ST	-		L MIDDLE SCHOOL	Runc		29 Silver Spring Dr & Scenic Un	Run. 1	WS04P	03 18585 SHELDON RO	1	FFMOR 11:59 a	44 18936 BAYBERRY
13 3	3 44 p 3 46 p 3 46 p	Main St W & Woodhill Rd Clement RD & Norton Ct Clement RD & Neeson St	Run:		48	2 3	747a 348a	SILVER SPRING DR & LAKE SUCCESS DR SILVER SPRING DR & SS SCHOOL DR	2 3	7 48 2 7 49 1	SHELDON RD & THORNAPPLE LN CHERRY RIDGE & SHELDON RD	3	12 08 p 12:09 p 12:12 p	17151 HILLTOP VIEW 17490 ROLLING WDS 17930 STONEBROOK
16 3	3.47 p 3 48 p 3 50 p	CLEMENT RO & SUNSET ST CLEMENT RO & FREDERICK ST 18893 VALENCIA ST	2	305 p 306 p 307 p	WINDward LAKE & FREESTONE DR JOHNSON CREEK DR & BLACK RIVER OR FREESTONE DR & JOHNSON CREEK DR	4 5 5	749a 750a 751a	Silver Spring dr & Northyille pl. Dr Silver Spring dr & Dartmouth pl. Silver Spring dr & Swan Lake dr	4 5 6	750 a 750 a 751 a	18101 Sheldon Rd White Pune Cir e & White Pune Ct Orchard Ridge Rd & White Pune Cir e	6	1216 p 1223 p 1227 p	18355 EDENDERRY 21127 ROSEWOOD 49730 EIGHT MILE W
18 1 19 1	3.51 p 3.52 p	46274 PICKFORD ST 18301 PINEBROOK ST	4	308 p 3 13 p	FREESTONE DR & Rambow LN N LVXVGSTON DR & ALGONOU'N DR PARKSIDE DR & BOULDER DR	7 8 9	7.54 a 7.54 a 8:00 a	18715 INNSBROOK DR 18675 INNSBROOK DR YERKES AVE & BEAL	7 8 9	752 a 754 a 755 a	oak hill or & white pixe Cir W 44436 white pixe Cir W White pixe Cir W & Larchwood Dr	8	12:31 p	48035 RAVELLO CT
21	3.53 p 3:55 p 3:56 p	18133 Shetley Pond CT SHADBROOK & PINEBROOK ST 18350 EDENDERRY DR	7	315p 316p 317p	PARKSIDE OR & BUULDER UN PARKSIDE OR & HAWTHORME CT PARKSIDE DR & BOULDER DR	R.m.	MMMO	18	10 11	7.56 a 7.57 a	LARCHWOOD OR & WHITE PINE CIR E ORCHARD RIDGE RD & WHITE PINE CIR E	1	MOAC 8 05 a 8 09 a	28 44070 DEEP HOLLOW CIR 17130 STONEBROOK DR
23	3.58 p 3.59 p	18308 LARAUGH DR LARAUGH DR & FERMANAGH RD	Run: 1	8° MM 7.36 2	48 Johnson Creek DR & Wicker Creel Dr	1 2 3	316 p 317 p 318 p	43560 Sox Mille RD Deep Hollow Cir & Willow Ridge DR Willow Ridge DR & Deep Hollow Cir	12 Run:	\$ 00 2 YMMD	SDX MILE RD & Landhaven WAY	4	8.11 a 8.14 a 8.19 a	18043 STONEBROOK DR 44524 WHITE PINE CIR E 920 SCOTT ST
1	HILP 7.30 a	44 47305 SEVEN MILE RD	2 3	7.38 a 7.38 a 7.39 a	FREESTONE DR & Ranbow UN N FREESTONE DR & JOHNSON CREEK DR JOHNSON CREEK DR & BLACK RIVER DR	4 5 6	3.19 p 3.20 p 3.23 p	17729 WILDFLOWER DR 17999 WILDFLOWER DR WHEATON DR & HIGHLAND LN	1 2 3	324 p 325 p 326 p	LIVINGSTON DR & COURVILLE DR LIVINGSTON DR & ROSEWOOD CT LIVINGSTON DR & WARWICK CT	6 7	8:30 z 8:32 z 8:34 z	22226 HILLSIDE DR 43805 NINE MILE RD W 22825 VASILIOS CT
3 4	7.30 a 7.31 a 7.32 a	47041 SEVEN MILE RD SEVEN MILE RD & Bena Vista CT SEVEN MILE RD & OAK LEAF LN	5 6	7412	FREESTONE DR & YELLOWSTONE DR WINDward LAKE & FREESTONE DR	7	324 p 325 p	HIGHLAND LN & BROOKLANE BLVD BROOKLANE BLVD & WABEEK LN	4 5 6	327 p 328 p 329 p	GLENMOOR DR & LIVINGSTON DR GLENMOOR DR & COURVILLE DR CARRIAGE WAY & ALGONOURN DR	9	8.37 ±	22180 BARCLAY DR
6	7:34 a 7:35 a 7:36 a	18893 VALENCIA ST 46274 PICKFORD ST 18301 PINEBROOK ST	8	7452 7472 7482	Livingston dr & Algonou'n dr Parkside dr & Boulder dr Parkside dr & Hawthorne Ct	9 10 11	327 p 327 p 330 p	WABEEK LN & BROOKLANE BLVD HIGHLAND LN & BROOKLANE BLVD PIME VALLEY DR & COG HILL RD.	7	3.31 p -3.33 p	16701 CARRIAGE WAY CARRIAGE WAY ROUNDABOU & S GLACIER	1	MOACA 752 a 756 a	13 16040 Homestead Cir 15871 Winchester Dr
8 9	7.37 a 7.39 a 7.40 a	18133 Shelley Pond CT SHADEROOK & PINEBROOK ST 18355 EDENDERRY DR	Run.	DMMD 321 p	39 Griswold St & Lake Shore LN	12 13 14	331p 332p 333p	CYPRESS POINT OR & COG HILL RD 16003 Jupiter Hirs DR CYPRESS POINT OR & AUGUSTA ST	9 10 11	3.34 p 3.35 p 3.36 p	MUIberry WAY & S GLACIER MUIberry WAY & VENICE CT MUIberry WAY & MUIberry CT	4	7.58 a 8 04 a 8 09 a	41741 RAYBURN DR 18240 CASCADE DR 18777 INNSBROOK DR
11 12	74. 743a	18308 LARAUGH DA Laraugh dr & Fermanagh Rd	2 3	322 p 324 p	20634 NORTHVILLE PL DR 42847 NORTHVILLE PL DR	15 16	3.34 p 3.37 p	44114 CY PRESS POINT DR BROADWOOR N & BROADWOOR CIR S BROADWOOR BLYD & BROADWOOR CIR S	12 13	3 37 p 3 38 p	MURDERY WAY & RIDGEWOOD CT 49753 PARKSIDE DR	6	8.20 a 8.24 a	44091 GALWAY DR 23396 WINNSBORDUGH LN
14	7452 7462 7472	607 FAIRBROOK ST Orchard Dr & Scott St 45882 Seven Mile Rd	5 6	3:25 p 3 27 p 3 28 p	EIGHT MILE W & NORTHVILLE PL DR 41849 EIGHT MILE W FALLBROOK CT & WOODCREEK BLVD	17 18	3.38 p 3 40 p	43523 Prestwick CIR	1	7.31 a	02 LIVWIGSTON DR & COURVILLE DR		MORCA 404 p	13 23396 WWWSBOROUGH UN
17	750 a 750 a 752 a	46860 SEVEN MILE RD SEVEN MILE RD & AUTUMN RIDGE DR 47122 MAIN ST W	8	329 p 330 p 332 p	WOODCREEK BLVD & WOODRIDGE CT WINTERGREEN CIR & EIGHT MILE W EIGHT MILE W & SPRING LN	Run: 1 2	МММР 7 15 х 7 16 а	18 17989 WILDFLOWER DR 17729 WILDFLOWER DR	2 3 4	7.32 a 7.33 a 7.34 a	LAVINGSTON DR & ROSEWOOD CT LAVINGSTON DR & WARWICK CT GLENMOOR DR & LAVINGSTON DR	3	409 p 4 17 p 425 p	44091 GALWAY DR 18777 INNSBROOK DR 18240 CASCADE DR
19 20	7.53 z 7.54 z	MAIN ST W & WESTHELL ST MAIN ST W & WOODHELL RD	10 11	3-35 p 3-36 p 3-37 p	DANIELLE DR & CAMBRIDGE CT 39729 GOLFVIEW DR WINDRIDGE DR & WINDSOME DR	3 4 5	7172 7182 7192	WILLOW RIDGE DR & DEEP HOLLOW CIR DEEP HOLLOW CIR & WILLOW RIDGE DR HIGHLAND LN & BROOKLANE BLVD	5 6 7	7.35 a 7.36 a 7.31 a	GLENMOOR DR & COURVILLE DR CARRIAGE WAY & ALGONOUIN DR 16701 CARRIAGE WAY	5 6	4.31 p 4.32 p	15871 WINCHESTER DR 41741 RAYBURN DR
22 23	7.55 z 7.56 z 7.57 z	olement ro & norton ct olement ro & neeson st olement ro & sunset st	13 14	3 38 p 3.39 p	WINDRIDGE DR & FOXWAY CT SEVEN MALE RD & WINDRIDGE DR	67	7201	BROOKLANE BLVD & WABEEK LN WABEEK LN & BROOKLANE BLVD	8 9	740 a 741 a	CARRIAGE WAY ROUNDABOU & S GLACIER MURDENY WAY & S GLACIER	Run:		16040 HOMESTEAD CIR 28
	7.58 a 0411.D	CLEMENT RO & FREDERICK ST	16	340 p 342 p 344 p	Seven Mile RD & Meadowbrook RD Meadowbrook RD & Harbert CT Seven Mile RD & Pierson Dr	8 9 10	7.23 x 7:24 x 7:26 x	HIGHLAND LN & BROOKLANE BLVD WHEATON DR & HIGHLAND LN 16111 PINE VALLEY DR	10 11 12	7421 7431 7441	MUSERY WAY & VENICE CT MUSERY WAY & MUSERY CT MUSERY WAY & RIDGEWOOD CT	2	3.56 p 3.59 p 4 01 p	22180 BARCLAY OR 22825 VASILIOS CT 49805 NINE MILE RD W
1 2 2	3.20 p 3.22 p	White Pines DR & BRAYDON CT White Pines DR & BERTRAM DR	19	345 p 346 p 347 p	STONELEIGH ST & SMOCK OPPOLLO ST & FRY RO OPPOLLO ST & MAXXVELL ST	11 12 13	7:27 a 7:28 a 7:28 a	CYPRESS POINT DR & COG HILL RD CYPRESS POINT DR & Jupiter Hills DR 15047 Jupiter Hills DR	13	7453	49753 PARKSIDE DR	4	403 p 414 p	22226 HALLSIDE CT 920 SCOTT ST
4 5	3 22 p 3 25 p 3 27 p	VIQLET, DICE, BERTRAN, DR DEYRON OF & FULLER DR IRVINE DR & VIOLET LN	21 22	3.48 p 3.49 p	19476 MAXWELL ST STONELEIGH ST & MARILYN ST	14 15	7.30 a 7.30 a	CYPRESS POINT OR & AUGUSTA CT 44114 CYPRESS POINT DR	AM		ELEMENTARY	7 8	422 p 424 p 426 p	18043 STONÉBROOK DR 44524 WHITE PINE CIR E
	328p 330p	irvine dr & Moorgate St 22320 Anna Maria Ct	24 25	350 p 352 p 354 p	SEVEN MILE RD & NORTHRIDGE DR CARDENE WAY & NORTHRIDGE DR SEVEN MILE RD & HARBOUR VL DR	16 17 18	7.33 a 7.34 a 7.36 a	BROADMOOR N & BROADMOOR CIR S BROADMOOR BLVD & BROADMOOR CIR S 43523 Prestwick CIR	1	CAME 401 p	04 43643 NINE MILE RO W		4.29 p NNMO	44070 DEEP HOLLOW CIR
1 2	CHILP 735a 736a	OS White Pines DR & BRAYDON CT White Pines DR & BERTRAM DR	26 Run	3.55 p DVIV.P	SEVEN MILE RD & CORLINA DA	Run. 1	мммо 316 р	30 Delta dr & e northville tr	2 3 4	402 p 404 p 405 p	NINE MILE RD W & CHELSEA LN CASTLEWOOD & MYSTIC FOREST 43488 CASTLEWOOD	2	12:01 p 12:05 p 12:07 p	47725 BELLAGIO 20490 WESTVIEW 21081 Equestrian
3	7.37 a 7.39 a	VIOLET LN & BERTRAM DR DEVRON CT & FULLER DR	1 2	7.20 a 7.21 a 7.23 a	LAKE SHORE LN & GRISWOLD ST GRISWOLD ST & NORTHVILLE PL DR EXCHT MILE W & NORTHVILLE PL DR	2 3	317p 318p 318p	E NORTHVILLE TR & MEADOW TR 40783 NORTHVILLE TR 40470 NORTHVILLE TR	5 6 7	406 p 407 p 409 p	23172 MYSTIC FOREST 23220 MYSTIC FOREST MYSTIC FOREST & MICLEAN CT	4	12:14 p 12:16 p	49969 SEVEN MILE 18952 BAYBERRY
6 7	7412 7422 7442	irvine dr & Violet Ln Irvine dr & Moorgate St 22329 Anna Maria Ct	4 5	725 a 726 a	41849 EIGHT MILE W FALLBROOK CT & WOODCREEK BLVD	5 6	320 p 321 p	FAIRFIELD CT & COACHWOOD CIR 40834 COACHWOOD CIR	8	4 12 p 4 13 p	43628 COTTISFORD ST 44020 COTTISFORD ST	7	12:17 p 12:18 p 12:19 p	18887 BAYBERRY 18841 HEATHER RIDGE 17919 CRESTBROOK
	ት።LD 3.19 p	42 GLENNALL OR & ELMSMERE DR	7	727 a 728 a 7.30 a	WOODCREEK BLVD & WOODRIDGE CT WINTERGREEN CIR & EIGHT MILE W EIGHT MILE W & SPRING LN	7 Run.		874 CENTER ST N 30	10 11 12	4 14 p 4 16 p 4 16 p	COTTISFORD ST & COTTISFORD CT 44213 WYNGATE DR 44051 WYNGATE DR	9 Run:	12:21 p A1940	17477 MYSTIC VALLEY
3 3	3 20 p 3 21 p 3 22 p	ELMSMERE DR & SUMMERSIDE LN STANSTEAD RD & ELMSMERE DR 21168 STANSTEAD RD	10	7.33 a 7.34 a 7.35 a	DAN'ELLE DR & CAMBR/DGE CT 39729 GOLFVIEW DR WINDR:DGE DR & WINDSOME DR	1 2 3	7.37 a 7.42 a 7.42 a	43560 SX MILE RD DELTA DR & E NORTHYILLE TR E NORTHYILLE TR & MEADOW TR	13 14	4 17 p 4 18 p	43501 COTTISFORD ST 43461 COTTISFORD ST	2	402 p 403 p 403 p	22045 BECK RD 47530 BELLAGIO DR FLORENCE DR & RAVELLO CT
5	3.23 p 3 24 p	GRASMERE RD & BATTLEFORD LN CHIGMIDDEN DR S & DUNSANY RD	12 13	7.36 a 7.37 a 7.38 a	WIADRIDGE DR & FOXWAY CT SEVEN MILE RD & WIADR DGE DR SEVEN MILE RD & MEADOWBROOK RD	4 5 6	743a 744a 746a	40783 NORTHVILLE TR 40470 NORTHVILLE TR FAIRFIELD CT & COACHWOOD CIR	Run 1 2	CAME 8 15 a 8 17 a	04 43643 NINE MILE RD W CASTLEWOOD & MYSTIC FOREST	4 5	404 p 405 p	48035 RAVELLO CT 47830 BELLAGIO DR
Run: F		49696 Waterstone Este CIR 42	15 16	7432	MEADOWBROOK RD & HARBERT CT SEVEN MALE RD & PIERSON DR	7	7 47 2	40834 COACHWOOD CIR	3	8.18 a 8.19 a	43488 CASTLEWOOD 23172 MYSTIC FOREST	7	406 p 407 p 407 p	47990 BELLAGIO CT BELLAGIO DR & CAPRI CT 47515 BELLAGIO DR
2	7.37 a 7 44 a 7 45 a	49696 Waterstone Este CIR CH GWIDDEN DR S & DUNSANY RD GRASMERE RD & BATTLEFORD LN	18	7432 7442 7452	STONELENGH ST & SMOOK OPPOLLO ST & FRY RD OPPOLLO ST & MAXWELL ST	Run. 1 2	321 p 322 p	25 Newcastle CT & Manor Wood Dr Mission Pointe & Manor Wood Dr	5 6 7	820 a 822 a 825 a	23220 MYSTIC FOREST MYSTIC FOREST & MOLEAN CT K3628 COTTESFORD ST	10	409 p 4.10 p 4.11 p	21525 BECK RD 21321 BECK RD 48000 EIGHT MILE W
	7 47 a 7 48 a	Stanstead RD & Elmsmere DR Glenfill DR & Elmsmere DR	21	7461 7481 7491	STONELEIGH ST & MARILYN ST SEVEN MILE RD & NORTHRIDGE DR CARDENE WAY & NORTHRIDGE DR	3 4 5	323 p 324 p 325 p	MANOR WOOD DR & CLAIRMONT CIR E Clairmont Cir E & Four Seasons Blvd Clairmont Cir W & Stonewater Blvd	8 9 10	826 a 827 a 829 a	44020 COTTISFORD ST COTTISFORD ST & DOTTISFORD CT 44218 WYNGATE DR	13	4 12 p 4.13 p 4 14 p	20983 MAYBURY PARK DR Equestran & ROSEWDOD CT 21102 MAYBURY PARK DR
1	RHILD 3.36 р	43 WATERLAND DR & KILLSIDE DR	23	7.51 a 7.52 a	SEVEN WILE RD & HARBOUR VIL DR SEVEN WILE RD & CORLINA DR	6 7	326 p 327 p 328 p	CLARMONT CIR W & STONER: DGE CT 18212 PARKSHORE DR PARKSHORE DR & RIDGEVIEW	11 12 13	8.29 a 8.31 a 8.33 a	44051 WYNGATE DR 43501 COTTISFORD ST 43620 NINE MILE	15 16	415p 417p	20750 MAYBURY PARK 49710 EIGHT MILE W
3 4	3.36 p 3.37 p 3.38 p	Park Place DR & WATERLAND DR Park Place DR & Park Place CT ROBERTS RD & Applebrooke DR		3 15 p	40 RAYBURN DR & MAXWELL ST	8 9 10	3 29 p 3 29 p	PARKSHORE DR & STONERIDGE DR WELLSLEY CT & STONERIDGE DR	Run	JJAMP	03	17 18 19	418p 4.19p 4.20p	20495 WESTVIEW DR 20120 WESTVIEW DR 20516 WESTVIEW DR
6	340 p 341 p 342 p	22339 ROBERTS RÓ 49805 NINE MILE RD W 49550 NINE MILE RD W	3 4	316 p 317 p 318 p	Park in & Rayburn dr Knyghtsford RD & White Haven dr Weatherfield dr & Knightsford RD	11 12 13	330 p 331 p 332 p	48619 STONERIOGE DR 48370 BINGHAMPTON DR 48225 BINGHAMPTON CT	1 2 3	1159 a 1200 p 1202 p	349 ROGERS 640 FAIRBROOK 750 GRANDVIEW	20 Run:	427 p A1MOR 10	1003 SPRINGFIELD CT
	3 42 p RHILP	49280 NINE MILE RO W 43		320p 321p 323p	WEATHERFIELD DR & APPLEBY IN 17032 DUNSWOOD DR VILLAGE RUN DR & COUNTRY KNOLL DR	14 15 16	335p 336p 337p	17455 Ridge RD 18130 Ridge RD Ridge RD & Ridge CT	4 Runt	12 03 p	SCOTT ST & ORCHARD DR 39	1 2 3	8.12 a 8.13 a 8.21 a	1003 SPRINGFIELD DA 816 SPRINGFIELD DA 22045 BECK RD
1 2	7.32 a 7.33 a 7.35 a	49550 N.NE M'LE RÚ W 49805 NINE MILE RÚ W 22339 ROBERTS RO	9	3 27 p 3 28 p 3 28 p	Abby CIR & BEDLEY WAY 17006 Abby CIR 17076 Abby CIR	17 Run	3 39 p	18766 GRAND VISTA 25	1	12:04 p 12:05 p	390 FARBROOK 325 ROGERS 777 THAYER	4	821 a 822 a	47530 BELLAGIO DR FLORENCE DR & RAVELLO CT
4 5	7.36 a		10		A COMPANY OF THE OWNER OF THE OWN		7.31 a		3	12 06 p		6	823 1	48035 RAVELLO CT
7	7.37 a	ROBERTS RO & Applebrooke DR Park Place DR & Park Place CT	11	333 p 335 p	RESERVOIR & HINES DR 15894 NORT-MILLE RD	1 2	7.33 :	18766 GRAND VISTA RIDGE RD & RIDGE CT	3 4 5	12 06 p 12 07 p 12 17 p	551 ORCHARD 23406 MYSTIC FOREST	7 8	824 a 824 a	47830 BELLAGIO DR BELLAGIO DR & CAPRI CT
1	7.37 a 7.38 a 7.38 a	ROBERTS RD & Applebrooke DR	11 12		RESERVOIR & HINES DR		7.33 a 7.34 a 7.35 a 7.37 a	RICGE RO & RIDGE CT 18130 RIDGE RD 17455 RIDGE RD 45225 BINGHAMPTON CT	3 4 5 6 7 8	12 06 p 12 07 p 12 17 p 12 18 p 12 19 p 12 21 p	SS1 ORCHARD 23406 ImPSTIC FOREST 43465 BENNINGTON 4349 (ASTLEWOOD 23325 MYSTIC FOREST	7	824 a	47830 BELLAGIO DR
	7.38 a 7.38 a SHILD 323 p	ROBERTS RD & Appletrooke DR Park Place DR & Park Place CT Park Place DR & WATERLAND DR HILLS DE DR & WATERLAND DR 19 NIME MILE RD W & HAVERGALE ST	11 12 Run. 1	3 35 p EMM2	RESERVOIA & HAES DA 15894 MORT-MILLE RO 40 RESERVOIA & HIRLES DA 15894 MORTHALLE RO RAYBURA DR & MAXWELL ST	2 3 4	7.33 a 7.34 a 7.35 a	RIDGE RD & RIDGE CT 18130 RIDGE RD 17455 RIDGE RD	3 4 5 6 7	1206p 1207p 1217p 1218p 1218p	551 OROHARD 23406 MYSTIC FOREST 43465 BENYI'NGTON 43449 CASTLEWOOD	7 8 9 10 11 12 13	824a 824a 825a 826a 827a 829a 830a	47830 BELLAGIO OR BELLAGIO DA & CAPRI CT 47515 BELLAGIO DA 21525 BECK RD 21321 BECK RD 48000 EIGHT MALE W 20363 MATBURY PARK DR
4	7.38 a 7.38 a SHILD 323 p 324 p 325 p 325 p	ROBERTS RD & Applebrooke DR Park Place DR & Park Place CT Park Place DR & MATERLAND DR HILLS DE DR & WATERLAND DR 19 NINE MILE RD W & HAVERGALE ST NINE MILE RD W & DARGEY CT NINE MILE RD W & AMBERLUND CT NINE MILE RD W & SOUTHAYOK CT	11 12 Run. 1 2 3 4 5 6	3 35 p EMMP 7.35 a 7.37 a 7 43 a 7 43 a 7 45 a 7 45 a 7 46 a	RESERVOIR & HAES DR 15894 MORT-MILLE RD 40 RESERVOIR & HINES DR 15894 MORTHALLE RD RAYBURN DR & MAXWELL ST PARK LIN & RAYBURN DR NWIGHTSFORD RD & WHATE HAVEN DR WEATHERFIELD DR & KIN-SHTSFORD RD	2 3 4 5 6 7 8 9 10	733 a 734 a 735 a 737 a 738 a 739 a 740 a 740 a 741 a	RIDGE RD & RIDGE CT 18130 RIDGE RD 17455 RIDGE RD 4225 BINGHAMPTON CT 43570 BINGHAMPTON DR 43619 STONERIDGE DR STONERIDGE DR & WELLSLEY CT PARSCHORE DR & STONERIDGE DR WILLIAMSBURG CT & PARKSHORE DR	3 4 5 6 7 8 9 10	12 06 p 12 07 p 12 17 p 12 18 p 12 19 p 12 21 p 12 21 p 12 21 p 12 22 p	SS1 OR-X-ARD 22406 MMSTIC FOREST 43465 BEN/MIGTON 43449 CASTLEWOOD 23325 MMSTIC FOREST 2301 MMSTIC FOREST 22241 MMSTIC FOREST	7 8 9 10 11 12 13 14 15 16	824 a 825 a 825 a 826 a 827 a 829 a 830 a 830 a 830 a 831 a 832 a 833 a	47830 BELLAGIO DR BELLAGIO DR & CAPRI CT 47515 BELLAGIO DR 21525 BECK RD 21321 BECK RD 48000 EIGHT MALE W 20383 MARSURY PARK DR Equestran & ROSEWOOD CT 21102 MARSURY PARK DR 20250 MARSURY PARK
4 5 6 7	7.38 a 7.38 a 323 p 324 p 325 p 325 p 326 p 326 p 328 p 328 p 328 p 329 p	ROBERTS RD & Applebrooke DR Park Place DR & Park Place CT Park Place DR & MATERLAND DR HILLS DE DR & WATERLAND DR 19 NINE MILE RD W & HAVERGALE ST NINE MILE RD W & DARGEY CT NINE MILE RD W & DARGEY CT NINE MILE RD W & SOUTHARYCK CT SUMMER LIN & AUTUMN PARK BLYD AUTUMN PARK BLYD & SUMYBROOK LIN WHATEHALL ST & SUMYBROOK LIN	11 12 Rin. 1 2 3 4 5 6 7 8 9	3 35 p EMMP 7.35 a 7.37 a 7 43 a 7 44 a 7 45 a 7 45 a 7 46 a 7 48 a 7 49 a 7 51 a	RESERVOIR & HIVES DR 15894 MORT-MILLE RD 40 RESERVOIR & HINES DR 15994 MORTHYLLE RD RAYBURN DR & MAXWELL ST PARK UN & RAYBURN DR NNIGHTSFORD RD & MYRTE HAVEN DR WEATHERFIELD DR & KNIGHTSFORD RD WEATHERFIELD DR & KNIGHTSFORD RD WEATHERFIELD DR & APPLEBY LN 17032 OWSWOOD DA VILLAGE RUN DR & COUNTRY KNOLL DR	2 3 4 5 6 7 8 9 10 11 12 13	733 a 734 a 735 a 737 a 738 a 739 a 740 a 740 a 740 a 741 a 742 a 744 a	RIDGE RD & RIDGE CT 18130 RIDGE RD 17455 RIDGE RD 4225 BINGHAMPTON CT 42370 BINGHAMPTON DR 436°9 STONERIDGE DR STONERIDGE DR & WELLSLEY CT PARCHARDE DR & STONERIDGE DR WILLIAMSBURG CT & PARKSHORE DR 17344 PARCSHORE DR 18212 PARCSHORE DR CLARBMONT CR W & STONERIDGE CT	3 4 5 6 7 8 9 10 13 12 13 Run. 1	12 06 p 12 07 p 12 17 p 12 17 p 12 18 p 12 21 p 12 21 p 12 22 p 12 22 p 12 23 p 12 25 p 12 25 p 12 28 p SAMER 3 59 p	SST ORCHARD 23406 MMSTIC FOREST 43465 BENNINGTON 4349 (ASTLEWOOD 23325 MMSTIC FOREST 23001 MMSTIC FOREST 2341 MMSTIC FOREST 2345 MMNSBORDUCH MMSTIC FOREST & BENNINGTON DR 43620 MINE MILE 19 619 RANDOLPH ST	7 8 9 10 11 12 13 14 15 16	824 a 824 a 825 a 826 a 827 a 829 a 830 a 830 a 831 a 832 a	47830 BELLAGIO DR BELLAGIO DR & CAPRI CT 47515 BELLAGIO DR 21525 BECK RD 21321 BECK RD 48000 EIGHT MILE W 20983 MAYBURY PARK DR Equestran & ROSEWOD CT 21102 MAYBURY PARK DR
4 5 7 8 9 10	7.38 1 7.38 1 323 p 324 p 325 p 325 p 326 p 328 p 329 p 329 p 331 p 332 p	ROBERTS RD & Applebrooke DR Park Place DR & Park Place CT Park Place DR & MATERLAND DR HILLS DE DR & WATERLAND DR 19 NINE MILE RD W & HAVERGALE ST NINE MILE RD W & DARCEY CT NINE MILE RD W & DARCEY CT NINE MILE RD W & SOUTHAYDC CT SUMMER IN & AUTUMN PARK BLVD AUTUMN PARK BLVD & SUMYBROOK LN WHITEHALL ST & SUMYBROOK LN ARGYLE ST & WHITEHALL ST 45255 White Prines DR	11 12 Rin. 1 2 3 4 5 6 7 8	3 35 p EMMP 7.35 a 7.37 a 7 43 a 7 44 a 7 45 a 7 45 a 7 46 a 7 48 a 7 49 a	RESERVOIR & HIVES DR 15894 MORT-MILLE RD 40 RESERVOIR & HIMES DR 15994 MORTHYLLE RD RAYBURN DR & MAXWELL ST PARK LN & RAYBURN DR KNIGHTSFORD RD & WHATE HAVEN DR WATHERFIELD DR & KNIGHTSFORD RD WATHERFIELD DR & KNIGHTSFORD RD WATHERFIELD DR & ANDHTSFORD RD WATHERFIELD DR & ANDHTSFORD RD 17032 (2005W000 DR	2 3 4 5 6 7 8 9 10 11 12 13 14 15 16	733 a 734 a 735 a 735 a 737 a 738 a 738 a 740 a 740 a 740 a 740 a 741 a 742 a 744 a 745 a 747 a 748 a	RIDGE RD & RIDGE CT 18130 RIDGE RD 17455 RIDGE RD 14225 RINGHAMPTON CT 43370 BINGHAMPTON DR 436'9 STONERIDGE DR STONERIDGE DR & WELLSLEY CT PARICHORE DR & STONERIDGE DR WILLIAUSSUNGE CT & PARICSHORE DR 17844 PARICSHORE DR 1212 PARICSHORE DR CLAIRMONT CR W & STONERIDGE CT CLAIRMONT CR W & STONERIDGE CT CLAIRMONT CR & CAURA SEASONS BLVD MANOR WOOD DR & CLAIRMONT CR E MISSION POINTE & MANOR WOOD DR	3 4 5 6 7 8 9 10 11 12 13 Run. 1 2 3 4	12 06 p 12 07 p 12 17 p 12 18 p 12 19 p 12 21 p 12 21 p 12 22 p 12 22 p 12 23 p 12 25 p 12 28 p SAMER 3 59 p 4 00 p 4 03 p	SST ORCHARD 22406 MMSTIC FOREST 43465 BENNINGTON 4349 (ASTLEWOOD 23325 MMSTIC FOREST 23301 MMSTIC FOREST 2341 MMSTIC FOREST 2345 WINKSBORDUGH MMSTIC FOREST & BENNINGTON DR 43620 MINE MILE 19 619 FUNDOLIPH ST 110 ROGERS ST S 521 CADY ST W 368 WMS ST S	7 8 9 10 11 12 13 14 15 16 17 18 19 Run: 1	824 a 824 a 825 a 826 a 827 a 829 a 830 a 831 a 833 a 833 a 833 a 833 a 833 a 833 a 833 a 839 a MOR 401 p	47830 BELLAGIO DR BELLAGIO DR & CAPRI CT 47515 BELLAGIO DR 21525 BECK RD 21525 BECK RD 20531 MAYBURY PARK DR EQUESTINI & ROSEWODO CT 21102 MAYBURY PARK DR 20730 MAYBURY PARK DR 20120 MESTIVEN DR 20120 MESTIVEN DR 20120 MESTIVEN DR 44 47065 SEVEN MILE RD
4 5 7 8 9 10 11	7.38 1 7.38 1 323 p 324 p 325 p 325 p 326 p 328 p 329 p	ROBERTS RD & Appletrooke DR Park Place DR & Fark Place CT Park Place DR & MATERLAND DR HLLS DE DR & WATERLAND DR 19 NINE MILE RD W & HAVERGALE ST NINE MILE RD W & DARCEY CT NINE MILE RD W & DARCEY CT NINE MILE RD W & SOUTHAYOK CT SUMMER IN & AUTUAN PARK BLYD AUTUAN PARK BLYD & SUMYBROOK UN WATEHALL ST & SUMYBROOK UN ARCYLE 5 & WHENHALL ST 46275 White Pines DR	11 12 Run. 1 2 3 4 5 6 7 8 9 10 11 12	335 p EMMP 7.35 a 7.37 a 7.43 a 7.44 a 7.45 a 7.45 a 7.45 a 7.45 a 7.45 a 7.51 a 7.51 a 7.55 a	RESERVOIR & HIVES DR 15894 MORT-MILLE RD 40 RESERVOIR & HIVES DR 15894 MORTHMILLE RD RAYBURN DR & MIXER DD RAYBURN DR & MAXKELL ST PARK LN & RAYBURN DR NNIGHTSCHD DR & MINTE HAVEN DR WEATHERFELD DR & ANNETE HAVEN DR WEATHERFELD DR & ANNETE HAVEN DR WEATHERFELD DR & ANNETE HAVEN DR MIATHERFELD DR & ANNETE HAVEN DR MIATHERFELD DR & ANNETE HAVEN DR MIATHERFELD DR & ANNETE HAVEN DR NILAGE RUN DR & COUNTRY KNOLL DR ASDY CIR & BEKLEY WAY 17006 ASDY CR	2 3 4 5 6 7 8 9 10 11 12 13 14 15	7 33 a 7 34 a 7 35 a 7 35 a 7 35 a 7 38 a 7 39 a 7 40 a 7 40 a 7 40 a 7 40 a 7 42 a 7 44 a 7 44 a 7 45 a 7 47 a 2 7 49 a	RIDGE RD & RIDGE CT 18130 RIDGE RD 17455 RIDGE RD 17455 RIDGE RD 48225 BINGHAMPTON CT 48370 BINGHAMPTON DR 48619 STONERIDGE DR STONERIDGE DR & WELLSLEY CT PARISHORE DR & STONERIDGE DR 11212 PARISHORE DR 18212 PARISHORE DR 18212 PARISHORE DR CUNRMONT CR W & STONERIDGE CT CUNRMONT CR W & STONERIDGE CT CUNRMONT CR W & CUNRMONT CR E	3 4 5 6 7 8 9 10 13 12 13 Run. 1 2 3	12 06 p 12 07 p 12 17 p 12 18 p 12 21 p 12 21 p 12 21 p 12 22 p 12 23 p 12 23 p 12 28 p 12 28 p 5 MMER 3 59 p 4 00 p 4 01 p	SST ORCHARD 22406 MMSTIC FOREST 43465 BENNINGTON 4349 (ASTLEWOOD 23255 MMSTIC FOREST 23301 MMSTIC FOREST 23365 WINNSBOROUGH MMSTIC FOREST & BENNINGTON DR 43620 ARME MILE 19 619 FNMDOLPH ST 110 ROGERS ST & 521 CAUY ST W 368 WWG ST S FAIRBROOK ST & FIRST ST 522 FARBROOK ST & FIRST ST 618 FARBROOK ST	7 8 9 10 11 12 13 14 15 16 77 18 19	824 a 824 a 825 a 826 a 829 a 830 a 830 a 830 a 830 a 830 a 830 a 833 a 835 a 837 a 839 a MOR	47830 BELLAGIO DR BELLAGIO DR & CAPRI CT 47515 BELLAGIO DR 21325 BECK RD 21321 BECK RD 20983 IMAYBURY PARK DR 20983 IMAYBURY PARK DR 20983 IMAYBURY PARK DR 20730 MAYBURY PARK 41
4 5 7 8 9 10 11 Run. 5 1 2	7.38 a 7.38 a SHILO 323 p 324 p 325 p 325 p 326 p 328 p 329 p	ROBERTS RD & Appletrooke DR Park Place DR & Park Place CT Park Place DR & MATERLAND DR HILLS DE DR & MATERLAND DR 19 NINE MILE RD W & HAVERGALE ST NINE MILE RD W & DARCEY CT NINE MILE RD W & DARCEY CT NINE MILE RD W & SUTHMYDC CT SUMMER LN & AUTUMN PARK BLVD AUTUMN PARK BLVD & SUMYBROOK LN WHITEHALL ST & SUMYBROOK LN HARTHALL ST & SUMYBROOK LN ARTYLE ST & WHITEHALL ST 45275 White Pines DR 45955 Minte Pines DR White Pines DR & CHESHERE CT 19 NINE MILE RD W & DARCEY CT NINE MILE RD W & AMBERLUND CT	11 12 Run. 1 2 3 4 5 6 7 8 9 10 11 12 Run. 1 2 3	3 35 p EMMP 7.35 a 7.37 a 7 43 a 7 44 a 7 45 a 7 45 a 7 45 a 7 45 a 7 45 a 7 51 a 7 51 a 7 51 a 7 51 a 7 55 a 7 56 a FUMO 3 17 p 3 18 p 3 23 p	RESERVOIR & HIVES DR 15894 MORT-MILLE RD 40 RESERVOIR & HIVES DR 15894 MORTHMILLE RD RAYBURN DR & MIRKE DD RAYBURN DR & MAXYELL ST PARK LN & RAYBURN DR NNGHTS/ORD RD & MARTE HAVEN DR WEATHERFELD DR & KACHTS/ORD RD WEATHERFELD DR & KACHTS/ORD RD 17076 ASBY CR 14 18725 JAMESTOWN CIR 18725 JAMESTOWN CIR 18725 JAMESTOWN CIR 18725 JAMESTOWN CIR	2 3 4 5 6 7 8 9 10 11 12 13 14 15 16 7 8 9 10 11 12 13 14 15 6 7 8 9 10	733 a 734 a 735 a 737 a 738 a 739 a 740 a 740 a 740 a 740 a 744 a 745 a 745 a 745 a 745 a 749 a 00000 330 p 332 p	RIDGE RD & RIDGE CT 18130 RIDGE RD 17455 RIDGE RD 48225 BINGHAMPTON CT 48370 BINGHAMPTON CT 48370 BINGHAMPTON DR 48619 STONERIDGE DR STOMERIDGE DR & STONERIDGE DR WILLIAMSBURG CT & PARKSHORE DR 17344 PARKSHORE DR 18212 PARKSHORE DR 18212 PARKSHORE DR 18212 PARKSHORE DR CLAIRMONT CR W & STONERIDGE CT CLAIRMONT CR W & STONERIDGE CT 26 40003 TOURNAMENT DR TOURNAMENT DR & MERION BLVD	3 4 5 6 7 8 9 10 11 12 13 Run. 1 2 3 4 5 6 7 8 9	12 06 p 12 07 p 12 17 p 12 18 p 12 18 p 12 21 p 12 21 p 12 22 p 12 22 p 12 23 p 12 23 p 12 25 p 12 28 p 12 29 p 400 p	SS1 ORCHARD 23406 IMPSTIC FOREST 43459 EENVINGTON 43449 CASTLEWOOD 23255 IMPSTIC FOREST 2301 MPSTIC FOREST 23055 WINNSBORDUCH MPSTIC FOREST & BENNINGTON DR 43620 AIN/4 MILE 19 619 RANDOLPH ST 110 ROCERS ST S 521 CADY ST W 368 WING ST S 521 CADY ST W 368 WING ST S 522 FARBROOK ST 618 FARBROOK ST 640 FARBROOK ST 640 FARBROOK ST 640 FARBROOK ST	7 8 9 10 11 12 13 14 15 16 17 18 9 Runc 1 2 3 4 5 6	8243 8243 8253 8254 8254 8254 8254 8273 8303 8318 8334 8334 83354 83354 83374 83393 MOR 401 p 402 p 403 p 405 p	47830 BELLAGIO OR BELLAGIO DA & CAPRI CT 47515 BELLAGIO DA 21321 BECK RD 21321 BECK RD 21321 BECK RD 21321 BECK RD 20351 MATSURY PARK DR EQUESTION & ROSEWDOO CT 21102 MATSURY PARK DR 20350 MATSURY PARK DR 20350 MATSURY PARK DR 20350 MATSURY PARK DR 20350 WESTVEW DR 20350 WESTVEW DR 203516 WESTVEW DR 20516 WESTVEW DR 20517 WESTVEW DR 20517 WESTV
4 5 7 8 9 10 11 8 1 2 3 4 5	738 1 738 1 5410 323 p 324 p 324 p 325 p 325 p 326 p 328 p 329 p 329 p 329 p 331 p 332 p 332 p 332 p 332 p 540 P 740 2 741 a 743 a 744 a	ROBERTS RD & Appletrooke DR Park Place DR & MATERLAND DR HILLS DE DR & MATERLAND DR HILLS DE DR & MATERLAND DR 19 NINE MILE RD W & HAVERGALE ST NINE MILE RD W & DARCEY CT NINE MILE RD W & DARCEY CT NINE MILE RD W & AMBERLUND CT NINE MILE RD W & SUUTHAYDK CT SUNJÆR LN & AJITUAN PARK BLYD AUTUMN PARK BLYD & SUNYTBROK LN AUTUMN PARK BLYD & SUNYTBROK LN AUTUMN PARK BLYD & SUNYTBROK LN MITEHULL ST & SUNYTBROK LN AUTUMN PARK BLYD & SUNYTBROK LN MITEHULL ST & SUNTANYDROK LN MITEHULL ST & SUNTANYDROK LN MITEHUL RD W & DARCEY CT NINE MILE RD W & AMBERLUND CT NINE MILE RD W & SOUTHAYDK CT SUNJÆR LN & AUTUMN PARK BLYD AUTUMN PARK BLYD & SUNYTBROK LN	11 12 7 3 4 5 6 7 8 9 10 11 12 Run, 1 2 3 4 5 6	3 35 p EMMP 7.35 a 7.37 a 7 43 a 7 44 a 7 45 a 7 45 a 7 45 a 7 45 a 7 45 a 7 45 a 7 54 a 7 55	RESERVOIR & HIVES DR 15894 MORT-MULLE RD 40 40 RESERVOIR & HIVES DR 15894 MORT-MULLE RD AVBURN DR & MINEE DD RAYBURN DR & MAXWELL ST PARK LIN & RAYBURN DR NNGHTSFORD RD & MINTE HAVEN DR WEATHERFELD DR & KACHTSFORD RD WEATHERFELD RB & CRUSTRY KNOLL DR ADDY CIR & BEXLEY WAY 17006 ADDY CIR 18725 JAMESTOWN CIR 18725 JAMESTOWN CIR SCENIC HARBOUR DR & CRYSTAL LAKE DR SCENIC HARBOUR DR & GRAVTE CT 19645 SCENIC HARBOUR DR	2345678910112131451667 89101112131451667 89345	733 a 734 a 735 a 735 a 736 a 740 a 740 a 740 a 740 a 742 a 742 a 744 a 744 a 745 a 740 a 745 a	RIDGE RD & RIDGE CT 18130 RIDGE RD 17455 RIDGE RD 48225 BINGHAMPTON CT 48370 BINGHAMPTON DR 48619 STONERIDGE DR STONERIDGE DR & STONERIDGE DR WILLIAMSBURG CT & PARKSHORE DR 17344 PARKSHORE DR 18212 PARKSHORE DR CLARMONT CR W & STONERIDGE CT CLARMONT CR W & MOOD DR MANOR WOOD DR & NEWCASTLE CT 26 46003 TOURNAMENT DR TOURNAMENT DR & MERION BLYD 47178 MERION CR 46991 MERION CR	3 4 5 6 7 8 9 10 11 12 3 4 5 6 7 8 9 10 11 12 3 4 5 6 7 8 9 10 11 12 3 4 5 6 7 8 9 10 11 12 13 8 9 10 11 12 12 13 12 12 13 12 12 13 12 12 12 12 13 12 12 13 12 12 13 12 12 13 12 12 13 12 12 13 12 12 13 12 13 12 12 13 12 12 13 12 12 13 12 12 13 12 12 13 12 12 13 12 12 13 12 12 13 12 12 13 12 13 12 12 13 12 12 13 12 13 12 13 12 12 13 12 13 12 12 13 11 12 12 13 12 12 13 11 12 12 13 11 12 13 11 12 13 11 12 13 11 12 13 11 12 12 13 11 12 12 13 11 12 12 13 11 12 12 13 11 12 12 13 11 12 12 13 11 12 12 13 11 12 12 13 11 12 12 13 11 12 12 13 11 12 12 13 11 12 12 13 11 12 12 11 11 12 12 11 11 12 12 11 11	1206 p 1207 p 1217 p 1218 p 1218 p 1229 p 1221 p 1221 p 1222 p 1223 p 1225 p 1225 p 1225 p 1226 p 400 p 400 p 400 p 406 p 406 p 406 p 406 p 406 p	SS1 ORCHARD 23406 MMSTIC FOREST 43465 BENMINGTON 4349 CASTLEWOOD 23235 MMSTIC FOREST 2301 MMSTIC FOREST 2305 MMSTIC FOREST 23055 WINKSDORDUCH MMSTIC FOREST & 23056 WINKSDORDUCH MMSTIC FOREST & 23050 WINKSDORDUCH MMSTIC FOREST & 519 FMMDOLPH ST 110 ROGERS ST S 521 CADY ST W 368 WING ST S 521 CADY ST W 368 WING ST S 521 CADY ST W 368 WING ST S 522 FARBROOK ST 618 FARBROOK ST 618 FARBROOK ST 618 FARBROOK ST 618 FARBROOK ST 60 FARBROOK ST 0 RCHARD DR & SPRING DR 0 RCHARD DR & SPRING DR 0 RCHARD DR & SPRING DR 0 RCHARD DR & TAAYER BLVD 607 FARBROOK ST	7 8 9 11 12 13 14 15 16 7 8 9 10 11 12 3 4 5 6 7 8 9	824 a 824 a 825 a 825 a 826 a 827 a 830 a 831 a 832 a 833 a 835 a 839 a 839 a 839 a 839 a 835 a	47830 BELLAGIO OR BELLAGIO DA & CAPRI CT 47515 BELLAGIO DA SCAPRI CT 47515 BELLAGIO DA 21321 BECK RD 21321 BECK RD 21321 BECK RD 20381 MATBURY PARK DR Equestran & ROSEWOOD CT 21102 MATBURY PARK DR 20305 MATBURY PARK DR 20750 MATBURY PARK DR 20750 MATBURY PARK DR 20550 SEVEN MILE RD 2056 WESTVEW DR 20516 WESTVEW DR 20517 WESTVEW DR 20516 WESTVEW DR 20517 WESTVEW
4 5 7 8 9 10 11 7 2 3 4 5 6 7	7.38 a 7.38 a SH10 323 p 324 p 325 p 326 p 326 p 328 p 329 p 331 p 332 p 332 p SHLP 740 a 741 a 742 a 743 a	ROBERTS RD & Appletrooke DR Park Pace DR & MAREALAND DR HILLS DE DR & MATERLAND DR 19 NINE MILE RD W & HAVERGALE ST NINE MILE RD W & DARCEY CT NINE MILE RD W & DARCEY CT NINE MILE RD W & DARCEY CT NINE MILE RD W & AMBERLUND CT AUTUMY PARK BLVD & SUTIMYPOK LN AUTUMY PARK BLVD & SUTIMYPOK LN AUTUMY PARK BLVD & SUTIMYPOK LN ARGYLE ST & WHITEHALL ST 40275 White Pines DR 45955 White Pines DR 45955 WHITE PALL ST 40275 WHITE RD W & DARCEY CT NINE MILE RD W & DARCEY CT NINE MILE RD W & AMBERLUND CT NINE MILE RD W & AMBERLUND CT NINE MILE RD W & SUTIMYPOK CT SUMMER LN & AUTUMY PARK BLVD	11 12 Run. 1 2 3 4 5 6 7 8 9 10 11 2 8 4 5 10 11 2 3 4 5	3 35 p EMMP 7.35 a 7.37 a 7 43 a 7 45 a 7 55 a 7 55 a 7 56 a FUMO 3 17 p 3 18 p 3 23 p 3 24 p 3 26 p	RESERVOIR & HAES DR 15894 MORT-MILLE RD 40 RESERVOR & HINES DA 15894 MORT-MILLE RD RAYBURN DR & MAXWELL ST PARK LIN & RAYBURN DR NINGHTSFORD RD & MATTE HAVEN DR WEATHERFIELD DR & KNGHTSFORD RD WEATHERFIELD DR & KNGHTSFORD RD WEATHERFIELD DR & APPLEBY LN 17026 ADBY CR 40 14 14 18248 JANESTOWN CR 18725 JANESTOWN CR 18725 JANESTOWN CR 50ENC HARBOUR DR & CRYSTAL LAVE DR SCENIC HARBOUR DR & CRYSTAL LAVE DR SCENIC HARBOUR DR & CRYSTAL LAVE DR	2 3 4 5 6 7 8 9 10 11 12 13 4 5 6 7 8 9 10 11 12 13 4 5 6 7 8 9 10 11 12 3 4 5 6 7 8 9 10 11 12 3 4 5 6 7 8 9 10 11 12 3 4 5 6 7 8 9 10 11 12 3 4 5 6 7 8 9 10 11 12 3 4 5 6 7 8 9 10 11 12 3 4 5 6 7 8 9 10 11 12 13 4 5 16 7 8 9 10 11 12 13 4 5 16 7 8 9 10 11 12 13 4 15 16 1 1 1 1 1 1 1 1 1 1 1 1 1 1 1 1 1	733 a 734 a 735 a 737 a 738 a 739 a 740 a 740 a 740 a 740 a 740 a 744 a 744 a 744 a 744 a 745 a 746 a 747 a 746 a 747 a 747 a 747 a 747 a 746 a 746 a 747 a 746 a 746 a 747 a 746 a 747 a	RIDGE RD & RIDGE CT 18130 RIDGE RD 17455 RIDGE RD 48225 BINGHAMPTON CT 48370 BINGHAMPTON CT 48370 BINGHAMPTON DR 48619 STONERIDGE DR STONERIDGE DR & STONERIDGE DR VILLIAMSBURG CT & PARKSHORE DR 17344 PARKSHORE DR 18212 PARKSHORE DR 18212 PARKSHORE DR 18212 PARKSHORE DR CLAIRMONT CR W & STONERIDGE CT CLAIRMONT CR W & STONERIDGE CT 26 40000 DR & NEWCOND CR 40000 DR & NEWCONDDR 40000 DR & NEWCONDDR 40000 DR & NEWCONDR 40000 DR & NEWCONDR	3 4 5 6 7 8 9 10 11 12 3 4 5 6 7 8 9 10 11 12 13 4 5 6 7 8 9 10 11 12 13 4 5 6 7 8 9 10	1206 p 1207 p 1217 p 1218 p 1218 p 1229 p 1221 p 1221 p 1221 p 1221 p 1222 p 1223 p 1228 p 1228 p 1228 p 1228 p 400 p 401 p 405 p 406 p 400 p 400 p 400 p 400 p 400 p 400 p 400 p 400 p	SS1 ORCHARD 23406 MMSTIC FOREST 43465 BENMINGTON 43469 CASTLEWOOD 23235 MMSTIC FOREST 2301 MMSTIC FOREST 2305 MMSTIC FOREST 2305 MMNSBOROUGH MMSTIC FOREST 2305 WINNEBOROUGH MMSTIC FOREST & BENNINGTON DR 43620 MINE MILE 19 619 RANDOLPH ST 110 ROGERS ST S 521 CADY ST W 368 WWIG ST S 524 KARBROOK ST 522 FARBROOK ST 600 FARBROOK ST 600 FARBROOK ST 600 FARBROOK ST 600 FARBROOK ST 607 FARBROOK ST 607 FARBROOK ST 2016 TAFT RO 21002 TAFT RO 21002 TAFT RO 21002 TAFT RO	7 8 9 10 11 12 13 14 15 16 7 18 9 Runc 1 2 3 4 5 6 7 8	824 a 824 a 825 a 825 a 825 a 827 a 829 a 830 a 830 a 830 a 830 a 830 a 830 a 833 a 833 a 833 a 833 a 833 a 833 a 833 a 833 a 839 a MOR 401 p 405 p 406 p 400 p	47830 BELLAGIO OR BELLAGIO DR & CAPRI CT 47515 BELLAGIO DR 21321 BECK RD 21321 BECK RD 21321 BECK RD 21321 BECK RD 20361 MATSURY PARK DR 20363 MATSURY PARK DR 20363 MATSURY PARK DR 20370 MATSURY PARK DR 20370 MATSURY PARK 49710 EIGKT MILE W 20120 WESTVIEW DR 20361 WESTVIEW DR 20361 WESTVIEW DR 20361 SEVEN MILE RD BERA VIGA CT & SEVEN MILE RD SEVEN MILE RD & APRLEWOOD 18853 VALENCA ST 18261 Shelley Pond CT
4 5 7 8 9 10 11 8 9 10 1 2 3 4 5 6 7 8 9 10	7.35 1 7.38 1 SH1D 323 p 324 p 325 p 325 p 325 p 326 p 329 p 740 a 744 a	ROBERTS RD & Appletrooke DR Park Pace DR & MATERLAND DR HILLS DE DR & MATERLAND DR 19 NINE MILE RD W & HAVERGALE ST NINE MILE RD W & DARCEY CT NINE MILE RD W & DARCEY CT NINE MILE RD W & DARCEY CT NINE MILE RD W & SUTIMYDX CT SUMMER LIN & AUTUMY PARK BLVD AUTUMY PARK BLVD & SUTIMYDROOK LIN WHITEHALL ST & SUMYBROOK LIN ARCYLE ST & WHTEHALL ST 46275 WRAE PINE DR WHAE PINES DR & DRESKIRE CT 19 NINE MILE RD W & DARCEY CT NINE MILE RD W & DARCEY CT NINE MILE RD W & DARCEY CT NINE MILE RD W & ADABERLUND CT NINE MILE RD W & DARCEY CT NINE MILE RD W & ADABERLUND CT NINE MILE RD W & SUMMYBROOK LIN WHATEHALL ST & SUMMYBROOK LIN WHATEHALL ST & SUMMYBROOK LIN AUTUMN PARK BLVD & SUMMYBROOK LIN AUTUMN PARK BLVD & SUMMYBROOK LIN ANTUMN PARK BLVD & SUMMYBROOK LIN ARCYLE ST & WHTEHALL ST 4275 WHAE PINE DR 4275 WHAE PINE DR 45955 WHAE PINE DR 45955 WHAE PINE DR	11 12 Run. 1 2 3 4 5 6 7 8 9 10 11 12 Run. 1 2 3 4 5 6 7 8	3 35 p EMMP 7.35 a 7.37 a 7 43 a 7 45 a 7 45 a 7 45 a 7 45 a 7 45 a 7 45 a 7 55 a 7 45 a 7 55 a 7 45 a 7 55 a 7 45 a 7 55 a 3 17 p 3 18 p 3 22 p 3 22 p 3 22 p 3 22 p 3 22 p	RESERVOIR & HAES DR 15894 MORT-MILLE RD 40 RESERVOIR & HINES DA 15894 MORT-MILLE RD RAYBURN DR & MAXWELL ST PARK LIN & RAYBURN DR KNOCHTSPOR DR & MAYTE HAVEN DR WEATHERFIELD DR & KNOCHTSPORD RD WEATHERFIELD DR & APPLEY LN 17025 DUNSWOOD DA VILLIGE RUN DR & COUNTRY KNOLL DR ABY CIR & BEXLEY WAY 17005 ABSY CIR 14 14 14 14 1525 JAMESTOWN CIR 18725 JAMESTOWN CIR 20058 STRUCH ARBOUR DR & CRYSTAL LAKE DR 20058 STRUCH ARBOUR DR & CR	23456789101112131451617 R 12345678910	7 33 a 7 34 a 7 35 a 7 37 a 7 37 a 7 40 a 7 40 a 7 40 a 7 40 a 7 41 a 7 44 a 7 44 a 7 44 a 7 44 a 7 45 a 7 45 a 7 49 a 00000 3 30 p 3 32 p 3 33 p 3 35 p 3 35 p 3 36 p 3 40 p	RIDGE RD & RIDGE CT 18130 RIDGE RD 17455 RIDGE RD 17455 RIDGE RD 17455 RIDGE RD 17455 RIDGE RD 17455 RIDGE RD 17452 RIDGE RD 1755 RID	3 4 5 6 7 8 9 10 11 2 3 4 5 6 7 8 9 10 11 2 3 4 5 6 7 8 9 10 11 2 3 4 5 6 7 8 9 10 11 2 3 4 5 6 7 8 9 10 11 2 13 8 9 10 11 2 13 8 9 10 11 2 13 8 9 10 11 2 13 8 9 10 11 2 13 8 9 10 11 2 13 8 9 10 11 2 13 8 9 10 11 2 13 8 9 10 11 2 13 8 9 10 11 2 13 8 9 10 11 2 13 8 9 10 11 2 13 8 9 10 11 2 13 8 9 10 11 2 13 8 9 10 11 2 13 8 9 10 11 2 13 8 9 10 11 2 13 8 9 10 11 2 13 11 12 13 11 12 13 11 12 13 11 12 13 11 12 13 11 12 13 11 12 13 11 12 13 11 12 13 11 12 13 11 12 13 11 12 13 11 12 13 11 12 13 11 12 13 11 12 11 11 12 13 11 12 13 11 12 11 12 13 11 11 12 13 11 11 12 13 11 11 12 13 11 11 12 11 11 11 12 11 11 11 11 11 11	1206 p 1207 p 1217 p 1218 p 1218 p 1229 p 1221 p 1221 p 1221 p 1222 p 1223 p 1225 p 1226 p 1227 p 400 p 400 p 405 p 406 p 406 p 409 p 410 p	551 OR-CHARD 23406 MM/STIC FOREST 43465 BE/M/NGTON 43449 CASTLEWOOD 23225 MM/STIC FOREST 2301 MM/STIC FOREST 2305 MM/STIC FOREST 2305 WINKSOROUGH MM/STIC FOREST & BE/NINGTON DR 43620 KI/KE MLE 19 619 RANDOLPH ST 110 ROGERS ST S 521 CADY ST W 368 WWG ST S FAIRBADOK ST 618 FAIRBADOK ST 618 FAIRBADOK ST 640 FAIRBADOK ST 641 FAIRBADOK ST 641 FAIRBADOK ST 641 FAIRBADOK ST 642 FAIRBADOK ST 643 FAIRBADOK ST 644 FAIRBADOK ST 644 FAIRBADOK ST 645 FAIRBADOK ST	7 8 9 10 11 12 13 14 15 16 7 8 9 11 12 3 4 5 6 7 8 9 10 11	824 a 824 a 825 a 825 a 825 a 827 a 829 a 830 a 840 a	47030 BELLAGIO OR BELLAGIO DR & CAPRI CT 47515 BELLAGIO DR 21321 BECK RD 21321 BECK RD 21321 BECK RD 21321 BECK RD 21321 BECK RD 21321 BECK RD 20030 BIGHT MILLE W 20030 MAYBURY PARK DR 20030 MAYBURY
4 5 6 7 8 9 10 11 8 9 10 10 11 8, 1 7 8 9 10 11 11 8, 1 1 7	7.35 1 7.38 1 SH1LD 323 p 324 p 325 p 325 p 325 p 325 p 329 p 741 a 745	ROBERTS RD & Appletrooke DR Park Place DR & Fark Place CT Park Place DR & MATERLAND DR HILLS DE DR & MATERLAND DR 19 NINE MILE RD W & HAVERGALE ST NINE MILE RD W & DARCEY CT NINE MILE RD W & DARCEY CT NINE MILE RD W & SUTHAYCK CT SUMMER LN & AJTUAN PARK BLYD AJTUAN PARK BLYD & SUMYBROOK LN WHITEHALL ST & SJANYBROK LN HARTHE ALL ST & SJANYBROK LN HART PINES DR & DRESHRE CT NINE MILE RD W & DARCEY CT NINE MILE RD W & SUMYBROK LN HATEHALL ST & SJANYBROK LN HATEHALL ST & SJANYBROK LN HATEHALL ST & SJANYBROK LN HATEHALL ST & SJANYBROK LN AJTUAN PARK BLYD & SJANYBROK LN HATEHALL ST & SJANYBROK LN HATEHALL ST & SJANYBROK LN HATEHALL ST & SJANYBROK LN HATEHALL ST & MATEHALL ST 46275 WHAE PINES DR HATE PINES DR HATE PINES DR HATE PINES DR	11 12 Run, 1 2 3 4 5 6 7 8 9 10 11 12 Run, 1 2 3 4 5 6 7 8 9 10 11 12 Run, 1 2 3 4 5 6 7 8 9 10 11 12 8 9 10 11 12 8 9 10 11 12 8 9 10 11 12 8 9 10 11 12 10 10 11 12 10 10 11 12 10 10 11 12 10 10 11 10 10 10 10 10 10 10 10 10 10	3 35 p EMMP 7.35 a 7.37 a 7.43 a 7.43 a 7.45 a 7.45 a 7.45 a 7.45 a 7.45 a 7.45 a 7.55 a 7.25 a 7.26 a 7.27 p 3.28 p 3.28 p 3.30 p 7.35 a 7.35 a 7.35 a 7.25 p 7.25 p	RESERVOIR & HAES DR 15894 MORT-MILLE RD 40 RESERVOIR & HINES DA 15894 MORT-MILLE RD RAYBURN DR & MAXWELL ST PARK LN & RAYBURN DR KNOCHTSPOR DR & MAYTE HAVEN DR WEATHERFIELD DR & KANCHTSPORD RD WEATHERFIELD DR & COUTRY KNOLL DR Abby CIR & BEXLEY WAY 17006 Abby CIR 18725 JAMESTOWN CIR 1974 DR BABOUR DR & CRYSTAL LAKE DR SCENIC HARBOUR DR	2 3 4 5 6 7 8 9 10 11 12 13 14 15 16 7 R 1 2 3 4 5 6 7 8 9 10 11 12 13 14 15 16 7 R 1 2 3 4 5 6 7 8 9 10 11 12 13	7 33 a 7 34 a 7 35 a 7 37 a 7 37 a 7 40 a 7 40 a 7 40 a 7 40 a 7 40 a 7 41 a 7 44 a 7 44 a 7 44 a 7 44 a 7 45 a 7 45 a 3 30 p 3 32 p 3 33 p 3 35 p 3 36 p 3 36 p 3 42 p 3 44 p 3 44 p	RIDGE RD & RIDGE CT 18130 RIDGE RD 17455 RIDGE RD 17455 RIDGE RD 17455 RIDGE RD 17455 RIDGE RD 18225 BINGHAMPTON DR 485'9 STONERDORE DR STONERDORE DR & WELLSLEY CT PARISHORE DR & STONERIDGE DR 18212 PARISHORE DR CUNRMONT CR E & FOUR SEASONS BLYD MANOR WOOD DR & CANRMONT CR E MISSION POINTE & MANOR WOOD DR MANOR WOOD DR & CANRMONT CR E MISSION POINTE & MANOR WOOD DR MANOR WOOD DR & CANRMONT CR E MISSION POINTE & MANOR WOOD DR MANOR WOOD DR & CANRMONT CR E MISSION POINTE & MANOR WOOD DR MANOR WOOD DR & CANRMONT CR E MISSION POINTE & MANOR WOOD DR MANOR WOOD DR & MENON BLYD 100 RUMMENT DR & MERION BLYD 100 RUMENT DR & DORCHESTER CT 100 RUMENT DR & TROON CT WHITE FIR CT & DAK FOREST DR ASPEN VALLEY & OAK FOREST DR DRTSTAL DOWNS E & DAK FOREST DR	3 4 5 6 7 8 9 10 1:2 3 4 5 6 7 8 9 10 1:2 13 8 9 10 11 12 13 8 9 10 11 12 13 8 9 10 11 12 13 8 9 10 11 12 13 11 12 13 11 12 13 11 12 13 11 12 13 11 12 13 11 12 13 11 12 13 11 12 13 11 12 13 11 12 13 11 12 13 11 12 13 14 15 15 11 12 13 11 12 13 11 12 13 11 12 13 14 15 15 11 12 13 11 12 13 11 12 13 14 15 15 11 12 13 14 15 15 11 12 13 14 15 15 11 12 13 14 15 15 11 12 13 14 15 15 17 11 12 13 14 15 15 17 11 12 13 14 15 15 11 12 13 14 15 15 11 12 13 14 15 15 11 12 13 14 15 15 17 11 12 13 14 15 15 11 11 12 13 14 15 15 17 11 11 12 13 14 15 15 17 11 11 12 13 11 11 11 15 15 11 11 11 11 11 11 11 11	1206 p 1207 p 1217 p 1218 p 1218 p 1219 p 1221 p 1221 p 1221 p 1222 p 1223 p 1233 p	SSI ORCHARD 23406 MMSTIC FOREST 43465 BENNINGTON 23325 MMSTIC FOREST 23301 MMSTIC FOREST 23301 MMSTIC FOREST 23305 MMSTOF FOREST 23365 WINNSBOROUGH MMSTIC FOREST & BENNINGTON DR 43620 RIVE MILE 19 619 RANDOLPH ST 110 ROGERS ST S 521 CADY ST W 368 WWG ST S 521 CADY ST W 368 WWG ST S 521 CADY ST W 368 WWG ST S 522 FARBROOK ST 618 FARBROOK ST 618 FARBROOK ST 610 FARBROOK ST 610 FARBROOK ST 00FDHARD DR & SPRING DR 00FDHARD DR & STAVER RLVD 607 FARBROOK ST 2016 TAFT RD 21002 TAFT RD 21002 TAFT RD 21002 TAFT RD 97 RARBROOK ST 2016 ST 2016 TAFT RD 21002 TAFT RD 877 BORE DR & RATHLONE DR MAYD DR & CONNEWARA 43572 SCENIC LIN & VISTA LIN	7 8 9 10 11 12 13 14 15 6 7 8 9 10 11 12 13 14 15 6 7 8 9 10 11 12 13 14 15 6 7 8 9 10 11 12 13 14 15 6 17	824 a 824 a 825 a 825 a 825 a 827 a 829 a 830 a 830 a 833 a 833 a 833 a 835 a 837 a 839 a MOR 401 p 402 p 403 p 405 p 405 p 410 p 413 p 415 p 415 p 415 p 418 p 420 p	47830 BELLAGIO OR BELLAGIO DA & CAPRI CT 47515 BELLAGIO DA 21325 BECK RD 21325 BECK RD 21321 BECK RD 21321 BECK RD 21321 BECK RD 20351 MATBURY PARC DR Equestran & ROSEWOOD CT 21102 MATBURY PARC DR 20350 MESTVEW DR 20350 MESTVEW DR 203516 WESTVEW DR 203517 WESTVEW DR 203516 WESTVEW DR 203517 WE
4 5 6 7 8 9 10 11 2 3 4 5 5 5 7 8 9 10 11 11 8 4 11 12	7.35 1 7.35 1 323 p 324 p 324 p 325 p 325 p 325 p 326 p 329 p 329 p 329 p 331 p 332 p 332 p 332 p 332 p 341 a 744 a 744 a 745 a 744 a 745 a 747 a 749 a 7 50 a	ROBERTS RD & Appletrooke DR Park Pace DR & MATERLAND DR HILLS DE DR & MATERLAND DR HILLS DE DR & MATERLAND DR 19 NINE MILE RD W & HAVERGALE ST NINE MILE RD W & DARCEY CT NINE MILE RD W & DARCEY CT NINE MILE RD W & SOUTHAYCK CT SUMMER LW & AUTERLUND CT NINE MILE RD W & SOUTHAYCK CT SUMMER LW & AUTERLUST 4070-E ST & WHITEHALL ST 4075 Write Prines DR 45955 Write Prines DR 19 NINE MILE RD W & DARCEY CT NINE MILE RD W & DARCEY CT NINE MILE RD W & SOUTHAYCK CT SUMMER LIN & AUTUAN PARK BLVD AUTUAN PARK BLVD & SUMYBROOK LIN AUTUAN PARK BLVD & SUMYBROOK LIN WHITEHALL ST & SUMYBROOK LIN AUTUAN PARK BLVD & SUMYBROOK LIN HATEHALL ST & WHITEHALL ST 4275 Write Prines DR 45955 Write Prines DR	11 12 Run. 1 2 3 4 5 6 7 8 9 10 11 12 Run. 1 2 3 4 5 6 7 8 9 10 11 12 8 8 9 10 11 12 8 8 11 11 12 8 11 11 12 8 11 11 12 8 11 11 12 8 11 11 11 12 11 11 11 11 12 11 11 11 11	3 35 p EMMP 7.35 a 7.37 a 7.43 a 7.44 a 7.45 a 7.45 a 7.45 a 7.45 a 7.45 a 7.45 a 7.55 a 7.56 a FLMP 3.26 p 3.26 p 3.27 p 3.28 p 3.29 p 3.30 p FLMPP 7.34 a 7.35 a 7.57 a 7.5	RESERVOIR & HIVES DR 15894 MORT-MILLE RD 40 RESERVOIR & HIVES DR 15894 MORTHMILE RD RAYBURN DR & MIRE DR RAYBURN DR & MAXYELL ST PARK LN & RAYBURN DR NNGHTSCHO RD & MAYTE HAVEN DR WEATHERFELD DR & KACHTSCHOR DD WEATHERFELD DR & KACHTSCHOR DD XULAGE RUN DR & COUNTRY KNOLL DR AXDY CIR & BEXLEY WAY 17006 AXDY CIR 17076 AXDY CIR 18725 JAMESTOWN CIR 18725 JAMESTOWN CIR 18725 JAMESTOWN CIR SCENC HARBOUR DR & CRYSTAL LAKE DR SCENC HARBOUR DR & R.PPLING LN 20168 RPPLING LN 874 CENTER ST N 14 SUVER SPRING DR & R.PPLING LN 20168 RPPLING LN RPFLING LN & SCENIC LN 20168 RPPLING LN 20169 RPPLING LN 20169 RPPLING LN 20169 RPPLING LN 20169 RPPLING LN 20169 RPPLING LN	23456789101121314151617 R 1 2345678910111213141516	733 a 734 a 735 a 737 a 737 a 738 a 740 a 740 a 740 a 740 a 744 a	RIDGE RD & RIDGE CT 18130 RIDGE RD 17455 RIDGE RD 17455 RIDGE RD 17455 RIDGE RD 17455 RIDGE RD 17455 RIDGE RD 18225 BINGHAMPTON DR 485°9 STONERDOGE DR 1704 RPACEDR & STONER-DDE DR 1714 RANSHORE DR & STONER-DDE DR 17214 RANSHORE DR CUNRMONT CR W & STONER-DDE CT CUNRMONT CR & A FOUR SEASONS 8LVD MANOR WOOD DR & NEWCASTLE CT 26 40003 TOURNAMENT DR 10URDAMENT DR & MERION BLVD 17178 MERION CR 46991 MERION CR 46901 MERION CR 45737 TOURNAMENT DR & DOUCH-ESTER CT TOURNAMENT DR & TROON CT WATTE RR CT & DAK FOREST DR CRYSTAL DOWNS E & OAK FOREST DR SPYGLASS DR & REVERA CR PEBBLE BEACH CT & RVERA CR	34567891011213 891011213 800 12234567891011213145161718 800 1234567891011213145161718 800 123	1206 p 1207 p 1217 p 1218 p 1218 p 1219 p 1221 p 1221 p 1221 p 1222 p 1223 p 1235 p	SS1 ORCHARD 23406 MMSTIC FOREST 43459 EXMINISTIC FOREST 43469 CASTLEWOOD 23255 MMSTIC FOREST 2301 MMSTIC FOREST 2305 MMSTIC FOREST 23055 WWNSBOROUGH MMSTIC FOREST & BENVINGTON DR 43620 AINE MILE 19 619 RAMDOLCH ST 110 ROGERS ST S 521 CADY ST W 368 WWG ST S FARBROOK ST 618 FARBROOK ST 619 FARBROOK ST 619 FARBROOK ST 610 FARBROOK ST 610 FARBROOK ST 600 FARB DR & GRANDYJEW AVE 0RDHARD DR & SPRING DR 0RDHARD DR & BANDYJEW AVE 0RDHARD DR & BANDYJEW AVE 0RDHARD DR & BANDYJEW AVE 0RDHARD DR & CONNEWAR 43572 SCEING LN SCENIC UN & VISTA LN 19 619 RAMDULPH ST 110 ROGERS ST S 521 CADY ST W	7 8 9 10 11 12 13 14 15 6 7 8 9 10 11 12 13 14 15 6 7 8 9 10 11 12 13 14 15 6 7 8 9 10 11 12 13 14 15 6 7 8 9 20	824a 824a 825a 825a 825a 825a 825a 825a 830a 831a 832a 833a 833a 833a 833a 833a 833a 833	47830 BELLAGIO OR BELLAGIO DA & CAPRI CT 47515 BELLAGIO DA & CAPRI CT 47515 BELLAGIO DA 21321 BECK RD 21321 BECK RD 21321 BECK RD 21321 BECK RD 2058 JUANSURY PARC DA Equestran & ROSEWOOD CT 21102 MAYBURY PARC DA 2050 JUANSURY PARC DA 2050 JUANSURY PARC DA 20750 JUANSURY PARC DA 2055 SEVEN MILE RD Deta Vista CT & SEVEN MILE RD Beta Vista CT & SEVEN MILE RD 18833 VUENCAS TI 48274 PIOLYDRO ST 18205 INDERROK RD FERMANAGH RD & DINEGAL CT 45001 SEVEN MILE RD 0.LEMENT RD & MORTON CT 0.LEMENT RD & MIRE RD 0.LEMENT RD & MICERICK ST
4 5 6 7 8 9 10 11 2 3 4 5 6 7 8 9 10 11 1 2 3 4 5 5	7.35 1 7.35 1 323 p 324 p 324 p 325 p 325 p 325 p 325 p 326 p 329 p 740 1 740 1 740 1 744 1 745 1 745 1 745 1 745 1 745 1 745 1 745 1 745 1 750 1	ROBERTS RD & Appletrooke DR Park Pace DR & MATERLAND DR HILLS DE DR & MATERLAND DR 19 NINE MILE RD W & HAVERGALE ST NINE MILE RD W & DARCEY CT NINE MILE RD W & DARCEY CT NINE MILE RD W & DARCEY CT NINE MILE RD W & SOUTHNYCK CT SUMMER LW & ANTERLAND CT MITERLIL ST & SUMMBROOK LN AUTUMN PARK BLYD & SUMMBROOK LN ARGYLE ST & WHITEHALL ST 4225 WRAE PRES DR 45955 WRAE PRES DR 45955 WRAE PRES DR MMATERLAL ST & SUMMBROOK LN ARGYLE ST & WHITEHALL ST 19 NINE MILE RD W & DARCEY CT NINE MILE RD W & DARCEY CT NINE MILE RD W & SOUTHNYCK CT SUMMER LM & AUTUMN PARK BLYD AUTUMN PARK BLYD & SUMMBROOK LN AUTUMN PARK BLYD & SUMMBROOK LN MATERLAL ST & SUMMBROOK LN AUTUMN PARK BLYD & SUMMBROOK LN MATERLAL ST & UNATERALL ST 4275 WRAE PRES DR 45955 WRAE PRES DR 47 FONTON DR & HUNTINGCROSS DR DUNBARTON DR & WAYCROFT DR DUNBARTON DR & WAYCROFT DR DUNBARTON DR & DURBARTON CT FORD WAY DR & LEEDS ST	11 12 Run. 1 2 3 4 5 6 7 8 9 10 11 12 8 9 10 11 12 8 9 10 11 12 8 9 10 11 12 8 9 10 11 2 3 4 5 6 7 8 9 10 11 2 3 4 5 6 7 8 9 10 11 2 3 4 5 6 7 8 9 10 11 2 3 4 5 6 7 8 9 10 11 12 8 9 10 11 12 8 9 10 11 12 8 9 10 11 12 8 9 10 11 12 8 9 10 11 12 8 9 10 11 12 8 9 10 11 12 8 9 10 11 12 8 9 10 11 12 8 9 10 11 12 8 9 10 11 12 8 9 10 11 12 8 9 10 11 12 8 9 10 11 12 8 9 10 11 12 8 9 10 11 12 8 9 10 11 12 8 9 10 11 12 8 9 10 11 11 12 8 9 10 11 12 8 9 10 11 12 8 9 10 11 12 8 9 10 11 12 8 9 10 11 12 8 9 10 11 12 8 10 11 12 8 9 10 10 11 12 8 8 9 10 11 12 8 8 9 10 11 12 8 8 9 10 11 12 8 8 9 10 11 12 8 8 11 12 8 8 9 10 11 12 8 8 9 10 11 12 8 8 11 12 8 8 11 12 8 8 10 11 12 8 8 10 11 12 8 8 10 11 12 8 8 11 11 12 8 8 11 11 12 8 11 11 12 8 11 11 12 8 11 11 11 12 8 11 11 11 12 8 11 11 11 11 11 11 11 11 11 11 11 11 1	3 35 p EMMP 7.35 a 7.37 a 7.43 a 7.44 a 7.45 a 7.45 a 7.45 a 7.45 a 7.45 a 7.45 a 7.55 a	RESERVOIR & HIVES DR 15894 MORT-MILLE RD 40 RESERVOIR & HINES DR 15894 MORTHMILLE RD AVSUEN DR & MINE RD RAYSUEN DR & MINE RD RAYSUEN DR & MAXWELL ST PARK LIN & RAYSUEN DR NINGHTSFORD RD & MATTE HAVEN DR WEATHERFELD DR & NOHTSFORD RD WEATHERFELD DR & ANOLISY UN 17022 DUSYNOOD DR VELATERFELD R & ANOLISY UN 17026 ADBY CR ADDY CR & BEXLEY WAY 17006 ADBY CR 14 18725 JAMESTOWN CIR 18725 JAMESTOWN CIR 18725 JAMESTOWN CIR 18725 JAMESTOWN CIR 18725 JAMESTOWN CIR 18725 JAMESTOWN CIR 18725 SCENC HARBOUR DR & CRYSTAL LAKE DR SCENC HARBOUR DR & CRYSTAL LAKE DR SCENC HARBOUR DR & RAWTE CT 19545 SCENC HARBOUR DR & RAWTE CT 19545 SCENC HARBOUR DR & RAWTE CT 19545 SCENC HARBOUR DR & REPLING LN 20168 REPLING UN & SCENC LN 20168 REPLING UN	23456789101121314151617 R 123456789101121314151617	7 33 a 7 34 a 7 35 a 7 37 a 7 38 a 7 40 a 7 40 a 7 40 a 7 40 a 7 42 a 7 42 a 7 44 a 7 44 a 7 45 a 7 45 a 7 45 a 3 30 p 3 33 p 3 33 p 3 33 p 3 33 p 3 33 p 3 33 p 3 35 p	RIDGE RD & RIDGE CT 18130 RIDGE RD 17455 RIDGE RD 17455 RIDGE RD 18225 BINGHAMPTON CT 48579 STONERIDGE DR STOMERIDGE DR & STONERIDGE DR STOMERIDGE DR & STONERIDGE DR 1812 PARISHORE DR 18212 PARISHORE DR 18212 PARISHORE DR 18212 PARISHORE DR CLARMONT CR & & STONERIDGE CT CLARMONT CR & & MORE SLASONS BLVD MANOR WOOD DR & LEWGASTLE CT 26 45003 TOURNAMENT DR TOURNAMENT DR & MCNON BLVD 47178 MERION CIR 46993 MERION CIR 46993 MERION CIR 46993 MERION CIR 46991 MERION CIR 46991 MERION CIR 46991 MERION CIR 46991 MERION CIR 46991 MERION CIR 4778 TOURNAMENT DR & DOND-4-3004 45737 TOURNAMENT DR TOURNAMENT DR & DOND-4-3004 45737 TOURNAMENT DR TOURNAMENT DR & TOURD MERION CT & MERION BLVD TOURNAMENT DR & DOND-4-3004 45737 LOURNAMENT DR TOURNAMENT DR & TOUR MERION CT & MERION BLVD TOURNAMENT DR & TOUR MERION CT & MERION DR TOURNAMENT DR & TOUR MERION CT A MERION BLVD TOURNAMENT DR & TOUR MERION CT A MERION BLVD TOURNAMENT DR A DONCHEST DR CNTSTAL DOWNS E & DAK FOREST DR SPYGLASS DR A RIVERA DR	34567891011123 891011123 8011123456789101112131415161718 80112	12:06 p 12:07 p 12:17 p 12:18 p 12:19 p 12:21 p 12:21 p 12:22 p 12:23 p 4:03 p 4:03 p 4:05	SS1 ORCHARD 23406 MMSTIC FOREST 43459 EXMINISTIC FOREST 43469 EXMINISTIC FOREST 2301 MMSTIC FOREST 2301 MMSTIC FOREST 2305 MMSTIC FOREST 2305 MMMSBOROUCH MMSTIC FOREST & EENVINGTON DR 43620 XIVE MILE 19 619 RAMDOLPH ST 110 ROCERS ST S 521 CADY ST W 368 MMG ST S 521 CADY ST W 368 MMG ST S 521 CADY ST W 368 MMG ST S 522 FARBROOK ST 60 FARBROOK ST 60 FARBROOK ST 60 FARBROOK ST 2016 TAFT RD 2102	789101121345678910112134567891011213456789	824a 824a 825a 825a 825a 825a 825a 830a 831a 833a 833a 833a 833a 833a 833a 833	47830 BELLAGIO OR BELLAGIO DA & CAPRI CT 47515 BELLAGIO DA & CAPRI CT 47515 BELLAGIO DA 21321 BECK RD 21321 BECK RD 21321 BECK RD 21321 BECK RD 20381 MARSURY PARK DR Equestran & ROSEWOOD CT 21102 MAYBURY PARK DR 20305 MAYBURY PARK DR 20305 MAYBURY PARK DR 20305 MAYBURY PARK DR 2030 WESTVEW DR 2031 WESTVEW DR 2031 WESTVEW DR 2030 WESTVEW DR 2031 WESTVEW DR 2032 WESTVEW DR 2031 WES
4 5 6 7 8 9 10 11 2 3 4 5 6 7 8 9 10 11 1 2 3 4 5 6 7 8 9 10 11 1 2 3 4 5 6 7 8 9 10 11 11 2 3 4 5 6 7 8 9 9 10 11 11 12 13 11 12 13 11 12 13 13 13 14 14 14 15 15 15 15 15 15 15 15 15 15 15 15 15	7.35 1 7.38 1 SH1D 323 p 324 p 325 p 325 p 325 p 326 p 329 p 7 40 a 7 41 a 7 45 a	ROBERTS RD & Appletrooke DR Park Pace DR & MATERLAND DR HILLS DE DR & MATERLAND DR 19 NINE MILE RD W & HAVERGALE ST NINE MILE RD W & DARCEY CT NINE MILE RD W & DARCEY CT NINE MILE RD W & DARCEY CT NINE MILE RD W & SOUTHNYCK CT SUMMER LW & AUTUMN PARK BLVD AUTUMN PARK BLVD & SUMNYBROOK LW ANGYLE ST & WHITEHALL ST 4225 Write Pries DR 45955 Write Pries DR 45955 Write Pries DR 45955 Write Pries DR 45955 Write Pries DR 19 NINE MILE RD W & DARCEY CT NINE MILE RD W & DARCEY CT NINE MILE RD W & SOUTHNYCK CT SUMMER LW & AMBERLUND CT NINE MILE RD W & SOUTHNYCK CT SUMMER LW & AMBERLUND CT NINE MILE RD W & SOUTHNYCK CT SUMMER LW & AMBERLUND CT NINE MILE RD W & SOUTHNYCK CT SUMMER LW & AMBERLUND CT NINE MILE RD W & SOUTHNYCK CT SUMMER LW & AMBERLUND CT NINE MILE RD W & SOUTHNYCK CT SUMMER LW & AMBERLUND CT NINE MILE RD W & SOUTHNYCK CT SUMMER LW & AMBERLUND CT NINE MILE RD W & SOUTHNYCK CT SUMMER DIE SUMNYBROOK LW HITTDIALL ST & SUMNYBROOK LW HITTDIALL ST & SUMNYBROK LN 16070 DR & LINE ST 47 FONTON DR & HUNTINGCROSS DR DUNBARTON DR & WAYCROT DR DUNBARTON DR & WAYCROT DR DUNBARTON DR & MAYCROT DR DUNBARTON DR & LIEDS ST 4910 ROUNDYEW OR WAYCROFT DR & LEEDS ST 4910 ROUNDYEW OR	11 12 Run, 1 2 3 4 5 6 7 8 9 10 11 2 3 4 5 6 7 8 9 10 11 12 Run, 1 2 3 4 5 6 7 8 9 10 11 2 3 4 5 6 7 8 9 10 11 2 3 4 5 6 7 8 9 10 11 2 3 4 5 6 7 8 9 10 11 2 3 4 5 6 7 8 9 10 11 12 8 8 9 10 11 12 8 8 9 10 11 12 8 8 9 10 11 12 8 8 9 10 11 12 8 9 10 11 12 8 8 9 10 11 12 8 8 9 10 11 12 8 8 8 9 10 11 12 8 8 8 9 10 11 12 8 8 8 9 10 11 12 8 8 8 9 10 11 11 2 8 8 8 8 9 10 11 1 2 8 8 8 8 8 8 8 8 8 8 8 8 8 9 10 11 12 8 8 8 8 8 8 8 8 8 8 8 8 8 8 8 8 8	3 35 p EMMP 7.35 a 7.37 a 7.43 a 7.44 a 7.45 a 7.45 a 7.45 a 7.45 a 7.54 a 7.55 a 7.54 a 7.55 a 7.54 a 7.55 a 7.54 a 7.55 a 7.55 a 7.55 a 7.54 a 7.55 a 7.35 a 7.37 a 7.35 a 7.37 a 7.37 a 7.47 a	RESERVOIR & HIVES DR 15894 MORT-MULE RD 40 RSSERVOR & HINES DR 15894 MORTH-MULE RD 15894 MORTH-MULE RD RAYBURN DR & MINEE AL PARSUN DR & MINEE AL PARSUN DR & MARKELL ST PARSUN DR & AMARKELL ST PARSUN DR & AMARKELL ST PARSUN DR & AMARKEL ST PARSUN DR & APPLERY UN 17025 ANSWOOD DR & APPLERY UN 17025 ANSWOOD DR ADDY CIR & BEXLEY WAY 17005 ANDY CIR 18245 JAMESTOWN CIR 18275 JAMESTOWN CIR 18275 JAMESTOWN CIR 18275 JAMESTOWN CIR SCENC HARBOUR DR & CRYSTAL LAKE DR SCENC HARBOUR DR & R-PPLING LN 20168 RIPPLING UN & SCENC LN 20168 RIPPLING UN & SCENC LN 20168 RIPPLING UN & SCENC LN 20168 RIPPLING UN SCENC HARBOUR DR & R-PPLING UN RIPPLING UN & SCENC LN 20168 RIPPLING UN SCENC HARBOUR DR & R-PPLING UN 20168 RIPPLING UN SCENC HARBOUR DR & CRANTE CT 30016 RIPPLING UN 30016 RIPPLING UN	234567891011121314151617 R 1234567891011121314151617 Run 1234567891011121314151617 R 1234567891011121314151617 Run	7 33 a 7 34 a 7 35 a 7 37 a 7 38 a 7 40 a 7 40 a 7 40 a 7 40 a 7 42 a 7 42 a 7 44 a 7 45 a 3 30 p 3 33 p 3 33 p 3 35 p 3 36 p 3 36 p 3 44 p 3 44 p 3 45 p 3 45 p 3 45 p 7 45 a 7 45 a	RIDGE RD & RIDGE CT 18130 RIDGE RD 17455 RIDGE RD 17455 RIDGE RD 17455 RIDGE RD 17455 RIDGE RD 17555 RIDGE RD 18225 BINGHAMPTON CT 48579 STONERIDGE DR 1870 RINDGE DR & STONERIDGE DR 18712 PARCSHORE DR 18212 PARCSHOR	34567891011213 Run. R12345678910112131415161718 Run. 12345678910112131415161718 Run.	12 06 p 12 07 p 12 17 p 12 18 p 12 18 p 12 29 p 12 22 p 12 22 p 12 22 p 12 22 p 12 23 p 12 28 p 5 AMER 3 59 p 4 00 p 4 01 p 4 03 p 4 03 p 4 05 p 4 06 p 4 18 p 5 AMER 8 18 p 5 AMER 8 18 p 5 AMER 8 10 a 8	SS1 ORCHARD 23406 MMSTIC FOREST 43465 EENWINGTON 43469 CASTLEWOOD 23235 MMSTIC FOREST 2301 MMSTIC FOREST 23031 MMSTIC FOREST 2305 MMSTOR FOREST 23056 WINKSBOROUGH MMSTIC FOREST 23056 WINKSBOROUGH MMSTIC FOREST & BEININGTON DR 43620 NINE MILE 19 619 RANDOLPH ST 110 ROGERS ST S 521 CADY ST W 368 WWG ST S FAIRBROOK ST & FIRST ST 522 FAIRBROOK ST 618 FAIRBROOK ST 618 FAIRBROOK ST 618 FAIRBROOK ST 607 FAIRBROOK ST 2016 TAPT RO 21002 TAPT RO 21000 TAPT	7 8 9 10 11 213 14 15 6 7 8 9 10 11 12 13 14 15 6 7 8 9 10 11 213 14 15 6 7 18 9 00 11 213 14 15 6 7 18 9 00 12 22	824a 824a 825a 825a 825a 825a 825a 830a 830a 830a 830a 833a 833a 833a 833	47830 BELLAGIO OR BELLAGIO DA & CAPRI CT 47515 BELLAGIO DA & CAPRI CT 47515 BELLAGIO DA 21321 BECK RD 21321 BECK RD 21321 BECK RD 21321 BECK RD 20351 MATSURY PARK DR EQUESTION & ROSEWOOD CT 21102 MATSURY PARK DR 20350 MATSURY PARK 49710 EIGHT MILE W 20120 WESTVEW DR 20350 MATSURY PARK 49710 EIGHT MILE RD BEID VIEW DR 20350 MATSURY PARK 44 44 44 45 EVEN MILE RD BEID VIEW DR 20350 MATSURY PARK 55 EVEN MILE RD 55 VEN MILE RD & APPLEWOOD 18853 VALENCIA ST 46274 PIOCORD ST 18001 PAREBOOK 1801 SHADBROOK 1801 SHADBROOK 1800 LARAUGH DR LARAUGH DR & FERMANACH RD FERMANACH RD & DOMEGAL CT 4500 SEVEN MILE RD CLEMENT RD & MOREON ST 0LEMENT RD & SURSET ST CLEMENT RD & SURSET ST CLE
4 5 6 7 8 9 10 11 Run 5 5 6 7 8 9 10 11 Run 1 2 3 4 5 6 7 8 9 10 11 12 3 4 5 6 7 8 9 10 11 1 8 9 10 11 1 8 9 10 11 1 8 9 10 11 1 8 9 10 11 1 8 9 10 11 1 8 9 10 11 1 8 9 10 11 1 8 9 10 11 1 8 9 10 11 1 8 9 10 11 1 8 9 10 11 1 8 9 10 11 1 8 9 10 11 1 8 9 10 11 1 8 9 10 11 10 11 1 8 9 10 11 1 8 9 10 11 1 8 9 10 11 1 8 9 10 11 1 8 9 10 11 1 8 9 10 11 1 8 9 10 11 1 8 9 10 11 1 8 9 10 11 1 8 9 10 11 1 8 9 10 11 1 8 9 10 11 1 8 9 10 11 8 9 10 11 1 8 9 10 11 1 8 9 10 11 1 8 9 10 11 1 8 9 10 11 1 8 9 10 11 1 8 9 11 10 11 1 1 1 1 1 1 1 1 1 1 1 1 1 1	7.35 1 7.38 1 SH1D 323 p 324 p 325 p 325 p 325 p 326 p 329 p 320 p 320 p 320 p 320 p 320 p 320 p	ROBERTS RD & Appletrooke DR Park Pace DR & MATERLAND DR HILLS DE DR & MATERLAND DR 19 NINE MILE RD W & HAVERGALE ST NINE MILE RD W & DARCEY CT NINE MILE RD W & SOUTHNYCK CT SUMMER LW & AUTENNY PARK BLVD AUTUMN PARK BLVD & SUMYBROOK LW ARGYLE ST & WHITEHALL ST 42275 WRIZE RD W & DARCEY CT NINE MILE RD W & SOUTHNYCK CT SUMMER LW & AMBERLUND CT NINE MILE RD W & SOUTHNYCK CT SUMMER LW & AMBERLUND CT NINE MILE RD W & SOUTHNYCK CT SUMMER LW & AMBERLUND CT NINE MILE RD W & SOUTHNYCK CT SUMMER LW & AMBERLUND CT NINE MILE RD W & SOUTHNYCK CT SUMMER LW & AMBERLUND CT NINE MILE RD W & SOUTHNYCK CT SUMMER LW & AMBERLUND CT NINE MILE RD W & SOUTHNYCK CT SUMMER LW & AMBERLUND CT NINE MILE RD W & SOUTHNYCK CT SUMMER LW & AMBERLUND CT NINE MILE RD W & SOUTHNYCK CT SUMMER LW & AMBERLUND CT NINE MILE RD W & SOUTHNYCK CT SUMMER LW & AMBERLUND CT NINE MILE RD W & SOUTHNYCK CT SUMMER LW & AMBERLUND CT NINE MILE RD W & SOUTHNYCK CT SUMMER DR & SUMYBROOK LW MATEDAUL ST & SUMNYBROOK LW MATEDAUL ST & SUMNYBROK LW AUTON DR & SUMYBROK LW MATEDAUL ST & SUMNYBROK LN MATEDAUL ST & SUMNYBROK LN MATEDAUL ST & SUMNYBROK LN MATEDAUL ST & SUMNYBROK LN MATEDAUL ST & WHITEHALL ST 4275 WRIZE PRES DR 45555 WRIZE PRES DR 45555 WRIZE PRES DR 45555 WRIZE PRES DR 45555 WRIZE PRES DR 45556 WRIZE PRES DR 45556 WRIZE PRES DR 45557 WRIZE PRES DR 45557 WRIZE PRES DR 45557 WRIZE PRES DR 45557 WRIZE PRES DR 45558 WRIZE PRES DR 45568 WRIZE PRES	11 12 Run, 1 2 3 4 5 6 7 8 9 10 11 2 3 4 5 6 7 8 9 10 11 12 Run, 1 2 3 4 5 6 7 8 9 10 11 12 8 8 9 10 11 12 8 8 9 10 11 12 8 8 9 10 11 12 8 8 9 10 11 12 8 8 9 10 11 12 8 8 10 11 12 8 8 9 10 11 12 8 8 9 10 11 12 8 8 9 10 11 12 8 8 9 10 11 12 8 9 10 11 12 8 8 9 10 11 12 8 8 9 10 11 12 8 8 9 10 11 12 8 8 10 11 12 8 8 9 10 11 12 8 8 10 11 12 8 8 10 11 12 8 8 10 11 11 12 8 8 10 11 12 8 10 11 12 8 10 11 12 8 11 12 8 11 12 11 12 8 11 12 11 11 11 11 1 1 11 11 11 11 11 11	3 35 p EMMP 7.35 a 7.37 a 7.44 a 7.45 a 7.46 a 7.45 a 7.45 a 7.54 a 7.55 a 7.54 a 7.55 a 7.54 a 7.55 a 7.54 a 3.18 p 3.23 p 3.23 p 3.23 p 3.23 p 3.23 p 7.35 a 7.35 a 7.45 a 7.55 a 7.35 a 7.41 a	RESERVOIR & HIVES DR 15894 MORT-MULE RD 40 RESERVOIR & HIVES DR 15894 MORTHAULE RD RAYBURN DR & MINES DR 15894 MORTHAULE RD RAYBURN DR & MINES DR 15894 MORTHAULE RD RAYBURN DR & MINES HAVEN DR WEATHERFELD DR & KANNELL ST PARK LIN & RAYBURN DR WEATHERFELD DR & KANNES DR WEATHERFELD DR & KANNES DR WEATHERFELD DR & KANNES DR WEATHERFELD DR & KANNES DR WEATHERFELD RR & CANSTON DR WEATHERFELD RR & CANSTON WEATHERFELD RR & CANSTON SCANC HARBOUR DR & C	234567891011121314151617 R1234567891011121314151617 R12345	7.33 a 7.34 a 7.35 a 7.35 a 7.37 a 7.38 a 7.40 a 7.40 a 7.40 a 7.40 a 7.42 a 7.44 a 7.44 a 7.45 a 7.35 a 7.35 a 7.45 a 7.	RIDGE RD & RIDGE CT 18130 RIDGE RD 17455 RIDGE RD 17455 RIDGE RD 17455 RIDGE RD 17455 RIDGE RD 17555 RIDGE RD 18225 BINGHAMPTON DR 486'9 STONERIDGE DR STOMERIDGE DR & STONERIDGE DR 1812 RARISSHORE DR 18212 PARSSHORE DR 18216 PARSSHORE DR 18216 PARSSHORE DR 18216 PARSSHORE DR 18217 PARSSHORE DR 18216 PARSSHORE DR 18217 PARSSHORE DR 18217 PARSSHORE DR 18218 PARSSHORE	34567891011213 Run. R12345678910112131415161718 R1234567891011	12:06 p 12:07 p 12:17 p 12:18 p 12:19 p 12:21 p 12:21 p 12:22 p 12:22 p 12:23 p 4:00	SS1 ORCHARD 23406 MMSTIC FOREST 43465 EEN/MSTIC FOREST 43469 CASTLEWOOD 23235 MMSTIC FOREST 2301 MMSTIC FOREST 23031 MMSTIC FOREST 2305 MMSTOR FOREST 23056 WINKSBOROUGH MMSTIC FOREST 23050 WINKSBOROUGH MMSTIC FOREST & BEININGTON DR 43600 WINKSBOROUGH MMSTIC FOREST & BEININGTON DR 43600 WINKSBOROUGH MMSTIC FOREST & S 521 CADY ST W 368 WWN ST S FAIRBROOK ST & FIRST ST 522 FAIRBROOK ST 618 FAIRBROOK ST 618 FAIRBROOK ST 619 RANDOLPH ST 100 DR & GRANDYLEW AVE 007 FAIRBROOK ST 2016 FAIT RO 21002 TAT RO BYRNE DR & RATHLONE DR MMYO DR & CONNEWARA 45572 SCENIC UN SCENIC UN & VISTA UN 19 619 RANDOLPH ST 110 ROGERS ST S 521 CADY ST W 368 WWN ST S FAIRBROOK ST 618 FAIRBROOK ST 619 RANDOLPH ST 110 ROGERS ST S 521 CADY ST W 368 WWN ST S FAIRBROOK ST 618 FAIRBROOK ST 619 RANDOLPH BS 110 ROGER ST 610 FAIRBROOK	7 8 9 10 11 12 13 14 15 16 17 18 19 pr. 9 10 11 12 13 14 15 16 17 18 19 pr. 1 2 3 4 5 6 7 8 9 10 11 12 13 14 15 16 17 18 19 20 12 22 3 4 25 pr. 1	824 a 824 a 825 a 825 a 825 a 825 a 825 a 825 a 825 a 830 a 800 a 80	47830 BELLAGIO OR BELLAGIO DA & CAPRI CT 47515 BELLAGIO DA & CAPRI CT 47515 BELLAGIO DA 21321 BECK RD 21321 BECK RD 21321 BECK RD 21321 BECK RD 21321 BECK RD 21321 BECK RD 20350 MATSURY PARK DR 20360 MATSURY PARK DR 20360 MATSURY PARK DR 20360 MATSURY PARK DR 20370 MATSURY PARK DR 2037
4 5 6 7 8 9 10 11 2 3 4 5 6 7 8 9 10 11 1 2 3 4 5 6 7 8 9 10 11 1 2 3 4 5 6 7 8 9 10 11 1 2 3 4 5 6 7 8 9 10 11 1 2 3 4 5 6 7 8 9 10 11 1 8 9 10 11 1 8 9 10 11 1 8 9 10 11 1 8 9 10 11 1 8 9 10 11 1 8 9 10 11 1 8 9 10 11 8 8 9 10 11 8 8 9 10 11 8 8 9 10 11 8 8 9 10 11 8 8 9 10 11 8 8 9 10 11 8 8 9 10 11 8 8 9 10 11 8 8 9 10 11 8 8 9 10 11 8 8 9 10 11 8 8 9 10 11 8 8 9 10 11 8 8 9 10 11 8 8 9 10 11 8 8 9 10 11 8 8 9 11 8 8 9 11 8 8 9 11 8 8 9 10 11 8 8 9 10 11 8 8 9 11 8 8 9 11 8 11 8	7.35 1 7.38 1 SH1D 323 p 324 p 325 p 325 p 325 p 325 p 329 p 744 1 320 p 745 1 745 1	ROBERTS RD & Appletrooke DR Park Place DR & Fark Place CT Park Place DR & MATERLAND DR HILLS DE DR & WATERLAND DR 19 NINE MILE RD W & HAVERGALE ST NINE MILE RD W & DARCEY CT NINE MILE RD W & DARCEY CT NINE MILE RD W & SUTHAYTOK CT SUMMER LN & AUTUMN PARK BLVD AUTUMN PARK BLVD & SUMYBROOK LN WHITEHALL ST & SURNYBROK LN ARCYLE ST & WHITEHALL ST 46275 White Pines DR 45955 White Pines DR 45956 White Pines DR 45956 ROUMDAR & DARCEY CT 10 WHETEHALL ST 4591 ROUNDAR DR 45056 ROUMDAR & DARCEY CT 10 WHATEHALL ST 4591 ROUNDAR & DR 45556 ROUMDAR & DR 45556 ROUNDAR & LIGHTSWAY DR 47 600 DAR & LIGHTSWAY DR 47 600 DR & LIGHTSWAY DR 47 600 DR & MURTWACROSS DR DURBATON DR & MURTWACROSS DR DURBATON DR & MURTWACROSS DR DURBATON DR & LIGHTSWAY DR 47 600 DR & LIGHTSWAY DR 47 600 DR & MURTWACROSS DR DURBATON DR & MURTWACROSS DR	11 12 Run, 1 2 3 4 5 6 7 8 9 10 11 2 3 4 5 6 7 8 9 10 11 2 3 4 5 6 7 8 9 10	3 35 p EMMP 7.35 a 7.43 a 7.43 a 7.44 a 7.45 a 7.55 a 7.55 a 7.55 a 3.22 p 3.22 p 3.22 p 3.30 p FUMP 7.35 a 7.35 a 7.	RESERVOIR & HIVES DR 15894 MORT-MULE RD 40 RESERVOIR & HINES DA 15894 MORT-MULE RD RAYBURN DR & MAXWELL ST PARL LN & RAYBURN DR NINGHTSFORD RD & MATTE HAVEN DR WEATHERFIELD DR & KANGHTSFORD RD WEATHERFIELD DR & APPLEY LN 17020 ADB/CD R & KANGHTSFORD RD WEATHERFIELD DR & CANTE KINCL DR ADB/CR & BEXLEY WAY 17006 ADB/CR 18248 JAMESTOWN CR 18248 JAMESTOWN CR 18249 JAMESTOWN CR 18249 JAMESTOWN CR 18250 CR & BEXLEY WAY 17006 ADB/CR SCENC HARBOUR DR & CRYSTAL LAVE DR SCENC HARBOUR DR & CRYSTAL LAVE DR SCENC HARBOUR DR & RAPLING LN SCENC HARBOUR DR & RAPLING LN SLVER SPRING DR & RAPLING LN 20168 RPPLING LN & SCENC LN 20168 RAPLING IN & SCENC LN 20169 RAPDING IN & SCENC LN 20169 RAPLING IN & SCENC HARBOUR RAPLING IN RAPLING IN & SCENC HARBO	234567891011121314151617 R 1234567891011121314151617 R 123	7.33 a 7.34 a 7.35 a 7.37 a 7.38 a 7.37 a 7.40 a 7.40 a 7.40 a 7.40 a 7.42 a 7.44 a 7.44 a 7.45 a 7.	RIDGE RD & RIDGE CT 18130 RIDGE RD 17455 RIDGE RD 17455 RIDGE RD 48255 BINGHAMPTON CT 48370 BINGHAMPTON DR 48619 STONERIDGE DR STOMERIDGE DR & STONERIDGE DR STOMERIDGE DR & STONERIDGE DR 1812 PARISHORE DR 18212 PARISHORE DR 18210 POINTE & MANOR WOOD DR MANOR WOOD DR & CLAIRMONT CR E MISSION FOINTE & MANOR WOOD DR MANOR WOOD DR & LEWCASTLE CT 26 40003 TOURNAMENT DR 10URNAMENT DR & MERION BLYD 47178 MERION CR 46998 MERION CR 46991 MERION CR ASPEN VALLEY & OWK FOREST DR ASPEN VALLEY & OWK FOREST DR SPYGLASS DR & RIVERA DR PEBBLE BEACH CT & RIVERA DR SPYGLASS DR & RIVERA DR SPYGLASS DR & RIVERA DR PEBBLE BEACH CT & RIVERA DR SPYGLASS DR & RIVERA DR SPYGLASS DR & RIVERA DR PEBBLE BEACH CT & RIVERA DR SPYGLASS DR & RIVERA DR	3 4 5 6 7 8 9 10 11 2 13 A 5 6 7 8 9 10 11 22 13 H 15 16 17 18 km. R 1 2 3 4 5 6 7 8 9 10 11 12 13 H 15 16 17 18 km.	12:06 p 12:07 p 12:17 p 12:18 p 12:19 p 12:21 p 12:22 p 12:22 p 12:23 p 4:00	SS1 ORCHARD 23406 MMSTIC FOREST 43465 EEN/MGTON 43469 CASTLEWOOD 23235 MMSTIC FOREST 2301 MMSTIC FOREST 2301 MMSTIC FOREST 2305 MMSTIC FOREST 2305 MMSTIC FOREST 2305 MMMSOROUCH MMSTIC FOREST & BENNINGTON DR 4360 NINE MILE 19 619 FAMDOLPH ST 110 ROGERS ST S 521 CADY ST W 308 WWN ST S FAIRBROOK ST & FIRST ST 522 FARBROOK ST 610 FAIRBROOK ST 610 FAIRBROOK ST 610 FAIRBROOK ST 600 FAIRBROOK ST 600 FAIRBROOK ST 20102 TAT RO 877 MERE DR & RATHLONE DR MMYD DR & CONNEWARA 521 COLUM ST 521 CADY ST W 308 WWN ST S 618 FAIRBROOK ST 619 FAIRBROOK ST 20102 TAT RO 877 MSTIC UN & VISTA LIN 19 619 RAMDOLPH ST 110 ROGERS ST S 521 CADY ST W 308 WWN ST S 521 FAIRBROOK ST 521 FAIRBROOK ST 521 FAIRBROOK ST 521 FAIRBROOK ST 521 FAIRBROOK ST 522 FAIRBROOK ST 521 FAIRBROOK ST 521 FAIRBROOK ST 522 FAIRBROOK ST 523 FAIRBROOK ST 524 FAIRBROOK ST 524 FAIRBROOK ST 525 FAIRBROOK ST 525 FAIRBROOK ST 526 FAIRBROOK ST 527 FAIRBROOK ST 528 FAIRBROOK ST 528 FAIRBROOK ST 529 FAIRBROOK ST 520 FAIRBROOK ST 530 FAIRBROOK ST 540 FAIRBROOK ST 550 FAIRBRO	7 8 9 10 11 21 31 4 15 16 77 8 9 10 11 20 3 4 5 6 7 8 9 10 11 20 3 4 15 16 77 8 9 20 12 20 22 22 25 Aut. 20 4	824 a 824 a 825 a 825 a 825 a 826 a 827 a 830 a 830 a 833 a 835 a 837 a 839 a 8401 p 403 p 405 p 405 p 411 a p 422 p 423 p 423 p 423 p 422 p 423 p 423 p 423 p 423 p 423 p 423 p 423 p 839 a 809 a 809 a 809 a 811 a 810 a 811 a	47830 BELLAGIO OR BELLAGIO DA & CAPRI CT 47515 BELLAGIO DA & CAPRI CT 47515 BELLAGIO DA 21321 BECK RD 21321 BECK RD 21321 BECK RD 21321 BECK RD 21321 BECK RD 20350 MATSURY PARK DR 20350 MATSURY PARK 4710 EIGKT MILE W 20320 MATSURY PARK 47005 SEVEN MILE RD BER3 VESS EVEN MILE RD BER3 VESS CT & SEVEN MILE RD SEVEN MILE RD & ANK LEAF LN SEVEN MILE RD & ANK LEAF LN 18353 VALDICAS ST 18301 PINEBROOK ST 18253 SEVEN MILE RD LARAUGH DR & FERMANACH RD FERMANAGH RD & DOREGAL CT 45270 SEVEN MILE RD 21210 ATSEEDT ST 0 LEMENT RD & MEESTON ST 0 LEMENT
4 5 6 7 8 9 10 11 2 3 4 5 6 7 8 9 10 11 8 9 10 11 8 9 7 8 9 10 11 8 9 10 11 7 8 9 10 11 8 9 10 11 1 2 3 4 5 6 7 8 9 10 11 1 8 9 10 11 1 8 9 10 11 1 8 9 10 11 8 8 9 10 11 8 9 10 11 8 8 9 10 11 8 8 9 10 11 8 8 9 10 11 8 8 9 10 11 8 8 9 10 11 8 8 9 10 11 8 8 9 10 11 8 8 9 10 11 8 8 9 10 11 8 8 9 10 11 8 8 9 10 11 8 8 9 10 11 8 8 9 10 11 8 8 9 10 11 8 8 9 10 11 8 8 9 10 11 8 8 9 10 11 8 8 9 11 8 8 9 11 8 8 9 11 8 8 9 11 8 8 9 11 8 1 8	7.35 1 7.38 1 SH1D 323 p 324 p 325 p 325 p 325 p 325 p 325 p 329 p 744 1 320 p 329 p 329 p 329 p 745 1 320 p 329 p 329 p 329 p 745 1 320 p 745 1 745 1	ROBERTS RD & Appletrooke DR Park Pace DR & MATERLAND OR HILLS DE DR & MATERLAND OR 19 NINE MALE RD W & HAVERGALE ST NINE MALE RD W & DARCEY CT NINE MALE RD W & DARCEY CT NINE MALE RD W & SOUTHAYDK CT SUMMER LN & AUTOMY PARK BLVD AUTUMY PARK BLVD & SUMYNBROK LN WHITEHALL ST & SUMYNBROK LN AUTUMY PARK BLVD & SUMYNBROK LN WHITEHALL ST & SUMYNBROK LN AUTUMY PARK BLVD & SUMYNBROK LN AUTUMY PARK BLVD & SUMYNBROK LN AUTUMY PARK BLVD & SUMYNBROK LN WHITEHALL ST & SUMYNBROK LN HILE RD W & DARCEY CT NINE MILE RD W & SUTHWYCK CT SUMMER LN & AUTUMN PARK BLVD AUTUMN PARK BLVD & SUMYNBROK LN WHITEHALL ST & SUMYNBROK LN HITEHALL ST & SUMYBROK LN HITEHALL ST & SUMYBROK LN HITEHALL ST & WHITEHALL ST 4275 WIGE PINES DR 45955 WIGE PINES DR 47 FOTTON DR & HUNTINGCROSS DR DUNBARTON DR & BUZERA CT FORD WAY DR & LEEDS ST 47 FOTTON DR & HUNTINGCROSS DR DUNBARTON DR & DURBARTON CT FORD WAY DR & LEEDS ST 47 FOTTON DR & MURTINGCROSS DR DUNBARTON DR & MURTINGCRO	11 12 Run. 1 2 3 4 5 6 7 8 9 10 11 2 3 4 5 6 7 8 9 10 11 2 3 4 5 6 7 8 9 10 11 2 3 4 5 6 7 8 9 10 11 2 3 4 5 6 7 8 9 10 11 2 3 4 5 6 7 8 9 10 11 2 3 4 5 6 7 8 9 10 11 12 8 8 9 10 11 12 8 9 10 11 12 8 8 9 10 11 12 8 9 10 11 12 8 9 10 11 12 8 8 11 12 8 9 10 11 12 8 9 10 11 12 8 8 9 10 11 12 8 8 9 10 11 12 8 8 9 10 11 12 8 8 10 11 12 8 11 12 8 11 12 8 11 11 12 8 11 11 12 8 11 11 12 8 11 11 12 8 11 11 12 8 11 11 11 11 12 8 11 11 11 11 11 11 11 11 11 11 11 11 1	3 35 p EMMP 7.35 a 7.37 a 7.43 a 7.44 a 7.45 a 7.45 a 7.45 a 7.45 a 7.45 a 7.45 a 7.45 a 7.54 a 7.55 a 7.35 a	RESERVOIR & HIVES DR 15894 MORT-MULE RD 40 RESERVOR & HINES DR 15894 MORT-MULE RD RAYBURN DR & MAXWELL ST PARK LN & RAYBURN DR KNOCHTSPOR DR & MAYTE HAVEN DR WEATHERFIELD DR & KNOCHTSPORD RD WEATHERFIELD DR & APPLEY LN 17025 DUASWOOD DR ADD CLAR & BEXLEY WAY 17005 Abby CR 14 14 14 14 14 14 14 14 14 14	23456789101121314151617 R.1234567891011121314151617 Run 1234567891011234567891011121314151617 Run 2345678910	7.33 a 7.34 a 7.35 a 7.37 a 7.37 a 7.38 a 7.39 a 7.40 a 7.40 a 7.40 a 7.41 a 7.44 a 7.45 a 3.30 p 3.33 p 3.34 p 3.35 p 3.34 p 3.42 p 3.42 p 3.44 p 3.45 p 3.44 p 3.45 p 3.44 p 3.45 p 3.45 p 3.44 p 3.45 p 3.	RIDGE RD & RIDGE CT 18130 RIDGE RD 17455 RIDGE RD 17455 RIDGE RD 17455 RIDGE RD 17455 RIDGE RD 18225 BINGHAMPTON CT 48370 BINGHAMPTON DR 48679 STONERDOGE DR STOVERDOGE DR & STONERJODE DR 17444 PARISSHORE DR & STONERJODE DR 17444 PARISSHORE DR CUNRMONT CR W & STONERJODE CT CLAIRMONT CR & A FOUR SEASONS BLVD MANOR WOOD DR & NEWCASTLE CT 26 40003 TOURNAMENT DR 10URDIAMENT DR & MERION BLVD 17178 MERION CR 46991 MERION CR 46991 MERION CR 46991 MERION CR 46991 MERION CR 45737 TOURNAMENT DR 10URDIAMENT DR & DOUCHESTER CT 10URDIAMENT DR & DOUCHESTER CT 10URDIAMENT DR & TROOM CT WHITE FRICT & OAK FOREST DR SPYGLASS DR & PEBBLE BEACH CT 16200 CRYSTAL DOWNS E 26 40003 TOURNAMENT DR 10URDIAMENT DR & MERION BLVD 17178 MERION CR 46991 MERION CR 10000 CT & MERION BLVD 1010000000000000000000000000000000000	3 4 5 6 7 8 9 10 1: 12 13 m. 1 2 3 4 5 6 7 8 9 10 1: 12 3 4 5 6 7 8 9 10 11 12 13 14 15 16 17 18 m. 1 2 3 4 5 6 7 8 9 10 11 12 13 14 15 16 17 18 m. 1 2 3 4 5 6 7 8 9 10 11 12 13	1206 p 1207 p 1217 p 1218 p 1218 p 1219 p 1221 p 1221 p 1221 p 1222 p 1223 p 1233 p 133 a 134 a 154 a 155 a 1	SS1 OR-CHARD 23406 MMSTIC FOREST 43465 ED-WINGTON 43449 CASTLEWOOD 23235 MMSTIC FOREST 2301 MMSTIC FOREST 2301 MMSTIC FOREST 2305 MMSTIC FOREST 2305 MMSTIC FOREST 2305 MMSTIC FOREST 2305 MMSTIC FOREST 2305 MMSTIC FOREST 2305 MMSTIC FOREST 305 MMSTIC FORE 300 FM MSTIC FORE 305 MMSTIC FORE 305 MMSTIC FORE 305 MMSTIC FOREST 305 MMSTIC FORE 305 MMSTIC FORE 305 MMSTIC FOREST 305 MMSTIC FORE 305 MMSTIC FORE	7 8 9 10 11 12 13 14 15 16 17 18 19 Port 2 3 4 5 6 7 8 9 10 11 12 13 14 15 16 17 18 19 Port 2 3 4 5 6 7 8 9 10 11 12 13 14 15 16 17 18 19 20 12 22 24 25 Port 2 3	824 a 824 a 824 a 825 a 825 a 825 a 827 a 829 a 830 a 831 a 833 a 834 a 834 a 834 a 835 a 834 a 835 a 83	47830 BELLAGIO OR BELLAGIO DR & CAPRI CT 47515 BELLAGIO DR & CAPRI CT 47515 BELLAGIO DR & 21321 BECK RD 21321 BECK RD 21321 BECK RD 21321 BECK RD 21321 BECK RD 21321 BECK RD 21321 BECK RD 20350 MAYBLRY PARK DR 20350 MAYBLRY DR 2035
4 5 6 7 8 9 10 11 2 3 4 5 6 7 8 9 10 11 1 2 3 4 5 6 7 8 9 10 11 1 2 3 4 5 6 7 8 9 10 11 1 2 3 4 5 6 7 8 9 10 11 12 3 4 5 7 8 9 10 11 12 12 12 11 2 3 4 5 7 8 9 10 11 12 12 12 11 8 9 10 11 1 2 3 4 5 6 7 8 9 10 11 1 2 3 4 5 6 7 8 9 10 11 1 2 3 4 5 6 7 8 9 10 11 1 2 3 4 5 6 7 8 9 10 11 1 2 3 4 5 6 7 8 9 10 11 1 2 3 4 5 6 7 8 9 10 11 1 8 9 10 11 1 8 9 10 11 1 8 9 10 11 1 8 9 10 11 1 8 9 10 11 1 8 9 10 11 1 8 9 10 11 1 8 9 10 11 1 8 9 10 11 1 8 9 10 11 1 8 9 10 11 1 8 9 10 11 1 8 9 10 11 1 8 9 10 11 1 8 9 10 11 1 8 9 10 11 1 8 9 10 11 1 2 3 4 5 5 6 7 8 9 10 11 1 2 3 4 5 6 7 8 9 7 8 9 7 8 9 7 8 9 7 8 9 7 8 9 7 8 9 7 8 9 7 8 9 7 8 9 7 8 9 7 8 8 9 7 8 9 7 8 9 7 8 8 9 7 8 9 7 8 9 7 8 9 7 8 8 7 8 8 7 8 9 7 8 8 9 7 8 9 7 8 8 9 7 8 8 8 9 7 8 8 8 8	7.35 1 7.35 1 323 p 324 p 324 p 325 p 325 p 325 p 325 p 326 p 329 p 329 p 329 p 329 p 329 p 329 p 329 p 329 p 7.40 1 7.40	ROBERTS RD & Appletrooke DR Park Pace DR & MATERLAND DR HILLS DE DR & MATERLAND DR 19 NINE MILE RD W & HAVERGALE ST NINE MILE RD W & DARCEY CT NINE MILE RD W & DARCEY CT NINE MILE RD W & DARCEY CT NINE MILE RD W & SOUTHAYCK CT SUMMER LW & AJTUMN PARK BLVD AUTUMN PARK BLVD & SUMNYBROK LW AUTUMN PARK BLYD A SUMNYBROK CT FORD WAY DR & WAYCROFT DR DUNBARTON DR & WAYCROFT DR	11 12 Run. 1 2 3 4 5 6 7 8 9 10 11 2 3 4 5 6 7 8 9 10 11 2 3 4 5 6 7 8 9 10 11 2 3 4 5 6 7 8 9 10 11 2 3 4 5 6 7 8 9 10 11 2 3 4 5 6 7 8 9 10 11 2 3 4 5 6 7 8 9 10 11 12 8 8 9 10 11 12 8 9 10 11 12 8 8 9 10 11 12 8 8 9 10 11 12 8 8 9 10 11 12 8 8 9 10 11 12 8 8 9 10 11 12 8 8 9 10 11 12 8 8 9 10 11 12 8 8 9 10 11 12 8 8 11 12 8 8 9 10 11 12 8 8 9 10 11 12 8 8 9 10 11 12 8 8 10 11 12 8 8 11 8 8 8 8 11 8 8 10 11 11 8 8 9 10 11 11 8 8 8 8 9 10 8 11 8 8 8 8 8 8 8 9 10 8 8 8 8 8 8 8 8 8 8 8 8 8 8 8 8 8 8	3 35 p EMMP 7.35 a 7.37 a 7.43 a 7.44 a 7.45 a 7.45 a 7.45 a 7.45 a 7.45 a 7.45 a 7.45 a 7.55 a 7.35 a 7.35 a 7.35 a 7.35 a 7.45 a 7.45 a 7.35 a 7.35 a 7.45 a 7.45 a 7.45 a 7.35 a 7.45 a 7.45 a 7.45 a 7.25 a	RESERVOIR & HIVES DR 15894 MORT-WILLE RD 40 RESERVOIR & HIMES DR 15894 MORTH-WILLE RD 15894 MORTH-WILLE RD RAYBURN DR & MINEE DR RAYBURN DR & MAXWELL ST PARK LIN & RAYBURN DR NINGHTSFORD RD & MANTE HAVEN DR WEATH-ERFELD DR & KACHTSFORD RD WEATH-ERFELD DR & A KACHTSFORD RD WEATH-ERFELD RR & KACHTSFORD RD NULGGE RUN OR & CONTRY KNOLL DR ADDY CIR & BEXLEY WAY 17005 ADDY CIR 18725 JAMESTOWN CIR 18725 JAMESTOWN CIR 18725 JAMESTOWN CIR SCENC HARBOUR DR & CRYSTAL LAKE DR SCENC HARBOUR DR & REPELING LN 20168 RIPPLING UN SCENC HARBOUR DR & CRYSTAL 20168 RIPPLING UN SCENC HARBOUR DR & CRYSTAL LAKE DR SCENC HARBOUR DR & CRYSTAL 20168 RIPPLING UN SCENC HARBOUR DR & CRYSTAL 20168 RIPPLING UN SCENC HARBOUR DR & CRYSTAL LAKE DR 14 14 14 SUKER SPRING DA & R. PPLING LN 20168 RIPPLING UN SCENC HARBOUR DR & CRYSTAL 20168 RIPPLING UN SCENC HARBOUR DR & CRYSTAL LAKE DR 325 JAMESTOWN CR 18243 JAMESTOWN CR 18243 JAMESTOWN CR 18243 JAMESTOWN CR 18244 JAMESTOWN CR 18244 JAMESTOWN CR 18244 JAMESTOWN CR 18245 JAMESTOWN CR 18244 JAMESTOWN CR 18245 JAMESTOWN CR 18244 JAMESTOWN CR 18245 JAME	23456789101121314151617 R1234567891011121314151617 Run 123456789	7.33 a 7.34 a 7.37 a 7.37 a 7.37 a 7.38 a 7.37 a 7.40 a 7.40 a 7.40 a 7.41 a 7.42 a 7.44 a 7.44 a 7.44 a 7.44 a 7.44 a 7.44 a 7.44 a 7.45 a 7.47 a 7.45 a 7.47 a 7.45 a 7.47 a 3.30 p 3.33 p 3.34 p 3.35 p 3.42 p 3.42 p 3.43 p 3.44 p 3.45 p 7.26 a 7.27 a 7.20 a 7.31 a 7.32 a 7.33 a 7.35 a	RIDGE RD & RIDGE CT 18130 RIDGE RD 17455 RIDGE RD 17455 RIDGE RD 17455 RIDGE RD 17455 RIDGE RD 18225 BINGHAMPTON DR 485'9 STONERIDGE DR STOMERIDGE DR & STONERIDGE DR 1510 RINDGE DR & STONERIDGE DR 18212 PARISHORE DR 18213 PARISHORE DR 18212 PARISHORE DR 19212 PARISHORE DR	34567891011213 ml 1234567891011213 ml 12345678910112131415161718 ml 1234567891011213141516 1234567891011213141516	1206 p 1207 p 1217 p 1218 p 1218 p 1219 p 1221 p 1221 p 1222 p 1222 p 1223 p 1223 p 1223 p 1223 p 1225 p 1226 p 400 p 800 a 810 a 820 a	SS1 OR-CHARD 23406 MMSTIC FOREST 43465 ED-WINGTON 43449 CASTLEWOOD 23235 MMSTIC FOREST 2301 MMSTIC FOREST 2301 MMSTIC FOREST 2305 MMSTIC FOREST 2305 MMSTIC FOREST 2305 MMSTIC FOREST 2305 MMSTIC FOREST 2305 MMSTIC FOREST & 2305 MMSTIC FOREST & 2306 MMSTIC FOREST & 2306 MMSTIC FOREST & 2016 LWT FOO 21002 TAFT RO 21002 TAFT RO 21002 TAFT & 2016 SUFF &	7891011213141567789101121314156778910112131415677892212232425 Rul 2 3 4 5 6 7 8 910112131415677892212232425 Rul 2 3 4 5 6	8243 8243 8243 8254 8254 8254 8254 8254 8254 8304 8332 8332 8332 8332 8332 8333 8332 8333 8332 8333 833 83	47830 BELLAGIO OR BELLAGIO DA & CAPRI CT 47515 BELLAGIO DA & CAPRI CT 47515 BELLAGIO DA & CAPRI CT 47515 BELLAGIO DA & CT 21321 BECK RD 21321 BECK RD 21321 BECK RD 20381 MARSURY PARK DR Equestran & ROSEWOOD CT 21102 MARSURY PARK DR 20303 MARSURY PARK DR 20303 MARSURY PARK DR 20304 MARSURY PARK DR 20305 MARK DR 20

•

ć

		MILLE RECORD-Thursday, August 28,	2008											
7 8 9 10	327 p 328 p 331 p 333 p 334 p 335 p	WWNSBORDLICH LW & MYSTIC FOREST 23296 MYSTIC FOREST 43601 COTTISFORD ST COTTISFORD CT & COTTISFORD ST 44114 WYNGATE DR 44244 CHEDWORTH DR	1 2 3	UHILD 3 10 p 3 14 p 3 27 p UHILP	23 41318 RAYBURN DR 17212 VICTOR DR 10059 SX MILE RD 23	Run. 1 2 3 4	3.39 p GMMP 7.34 z 7.38 z 7.40 z 7.40 z	47753 SEVEN MALE RO 09 107755 SX MALE RO 19238 MAVBURY UK 49311 SEVEN MALE RO 49575 SEVEN MALE RO	Run: 1 2 3 4	744 a VILUD 319 p 320 p 321 p 322 p	16020 CRYSTAL DOWINS E 49 CRYSTAL DOWINS E & TOURNAMENT DR PINEHURST OR & TOURNAMENT DR 46/78 PINEHURST CIR PINEHURST CIR & TOURNAMENT DR		RAINE E BBMO 1201 p 1202 p 1203 p 1205 p	LEMENTARY 18 BLOOMCREST & CLEMENT RD 19740 CLEMENT NEESON ST & CLEMENT RD 19660 CMA LEAF
12 Rurc 1 2	3.40 p CHILP 7.36 1 7.38 1 7.39 1	43495 YERO CT G4 MAYO DR & NIME MILE RO W 43643 NIME MILE RO W 22323 CHELSEA LN	1 2 3 Run. 1	722 a 737 a 740 a XX41.D 325 p	10399 SXX MILE RD 41318 RAYBURN DR 17212 VICTOR DR 45 CRESTBROOK DR & BRIAR ROGE LN	5 6 7 8 9 10	7411 7421 7441 7452 7451 7451 7451	49575 SEVEN MALE RO STONEWATER BLVD & SEVEN MALE RO 18000 OVERLOOK TR 47873 SEVEN MALE RO 47775 SEVEN MALE RO 47753 SEVEN MALE RO	5 6 7 8 9 10	325 p 327 p 328 p 329 p 3.31 p 3.32 p	BECK RO & CURTS 1837 WOODBURY CT 18489 FOX HOLLOW CT BULE HERON & BULE HERON DR E 17375 BECK RO 47550 PME CREEK CT	5 6 7 8 9	12:06 p 12:07 p 12:08 p 12:12 p 12:12 p 12:15 p	18854 VALENCIA 18530 VALENCIA PICKTORD CT & PICKFORD ST 18100 STONEBROOK 17837 STONEBROOK 17410 ROLLING WDS
4 5 6 7 8	7412 7423 7463 7452 7452	MYSTIC BLVD & MYSTIC FOREST CASTLEWOOD & BENMINGTON DR WINNSBORDUCH LW & MYSTIC FOREST 22398 MYSTIC FOREST 43601 COTTISFORD ST	234567	326 p 327 p 329 p 330 p 331 p 331 p	CRESTBROOK OR & HIDDEN PTE OR TAMARACK TR & STARLITE RUN HEARTSDE WAY & N STAR WAY CRESTBROOK OR & N STAR WAY CRESTBROOK OR & TETON RUGE OR HEATHER REGGE OR & BAYEERRY WAY	11 Run. 1 2 3	7471 Hamad 319p 321p 322p	18810 BECK RD 46 ASPEN RDGE RD & BIRCHWOOD DR STONEBROOK DR & STONEBROOK CT 17672 STONEBROOK DR	11 12 13 14 15 16	334 p 335 p 336 p 337 p 338 p 339 p	47637 ARBOR TR SHERWOOD LN & DXFORD CT 16397 SHERWOOD LN 16393 SHERWOOD LN SHERWOOD LN & FOREST CT FOREST DR & HORSESHOE DR	11 Run: 1 2	1220 p BMCR 3.58 p 3.59 p 400 p	20229 BECK 06 17295 STOMEBROOK OR 17992 STOMEBROOK CT
10 11 Run. 1	750 a 751 a 754 a HOLD 320 p	COTTISFORD CT & COTTISFORD ST 44114 WYNGATE DR 43495 VERD CT 33 GREENRIDGE DR & WOODBEND DR	8 9 10 Run.	3 33 p 3 34 p 3 35 p X-8LP	ROSE TER & BAYBERRY WAY HEATHER RIDGE DR & ROSE TER HEATHER RIDGE DR & BAYBERRY WAY	4 5 6 7 8	323p 324p 326p 326p 326p 327p	CRANEROOK DR & STONEBROOK DR 17255 STONEBROOK DR HILLTOP VIEW DR & RED GAK DR HILLTOP VIEW DR & DUSTIC HILL DR HILLTOP VIEW DR & RUSTIC HILL DR	17 18	341 p 342 p 726 a 727 a	16957 LOCHMOOR CIR E LYONHURST CIR & LOCHMOOR CIR E 49 CRYSTAL DOWNS E & TOURNAMENT DR	3 4 5 6 7 8	4019 402p 403p 404p 404p	17672 STONEBROCK DR CRANEROOK DR & RUSTIC HILL DR 17566 HILLTOP VIEW DR 17538 ROLLING WOS CR 17530 ROLLING WOS CR FOX TRAL LN & ROLLING WOS CR
3 4 5 6	323 p 324 p 326 p 333 p 334 p 335 p	MAYBURY PARK OR & Equestran RUCHMOND & MAYBURY PARK OR 20115 WESTVEW OR 49770 SEVEN MILE RO SEVEN MILE RO SEVEN MILE RO & MAYBURY UN YA PHZZA & SEVEN MILE RO	1 2 3 4 5 6	7.32 a 7.33 a 7.34 a 7.36 a 7.36 a 7.37 a 7.38 a	CRESTBROCK OR & BRUAR ROCE UN CRESTBROCK OR & HOODEN PTE OR TUMARACK TR & STARLITE RUN HEARTSIDE WAY & IN STAR WAY CRESTBROCK OR & N STAR WAY CRESTBROCK OR & TETON ROCE DR	9 10 11 12 Run.	328 p 328 p 329 p 331 p	17613 POLLING WOS CR 17545 POLLING WOS CR POLLING WOS CIR & FOX TRAL LN RED OAK OR & TALL PINES CT 46	3 4 5 6 7	7284 7284 7334 7344 7344	PINEHURST OR & TOURNAMENT OR 46479 PINEHURST CIR PINEHURST CIR & TOURNAMENT DR 8ECK RD & CURTIS 18489 FOX HOLLOW CT 18397 WOODBURY CT	9 10 11 12 13 14	405 p 406 p 407 p 408 p 408 p 409 p	17337 ROLLING WOS CIR 17410 ROLLING WOS CIR 17510 DEER PATH DR HILLTOP VIEW DR & DEER PATH DR 46575 RED DAK DR 46508 RED DAK DR
8 9 Run 1	336p 340p HKP 7251 7251	50991 SEVEN MILE RO 9620 CHUB8 RD 33 49770 SEVEN MILE RO SEVEN MILE RO & MAYBURY LN	7 8 9 10 Burr	7.38 a 7 40 a 7 41 a 7 42 a ZHULD	HEATHER RIDGE DR & BAYBERRY WAY ROSE TER & BAYBERRY WAY HEATHER RIDGE DR & ROSE TER HEATHER RIDGE DR & BAYBERRY WAY	1 2 3 4 5 6	741 # 742 # 743 # 744 # 744 # 744 #	RED DAK OR & TALL PARES CT RED DAK OR & HALLTOP VIEW DR HALLTOP VIEW DR & DEER PATH DR 17510 DEER PATH DR ROLLING WDS COR & FOX TRAL LN 17545 ROLLING WDS COR	8 9 10 11 12 13	7.37 a 7.38 a 7.39 a 7.40 a 7.41 a 7.43 a	BLUE HERON & BLUE HERON OR E BLUE HERON DR E & BLUE HERON DR S 17875 BECK RD 47680 PANE CREEK CT 47687 ARBOR TR 54ERWOOD UN & OXFORD CT	15 16 17 18	410 p 413 p 414 p 415 p BMOR	RED DAY DR & TALL PINES CT 18208 WOODBURY CT 18425 FOX HOLLOW CT 18810 BECK RD 06
3 4 5 6 7	7262 7272 7313 7372 7402	VA PLAZZA & SEVEN MILE RD 50991 SEVEN MILE RD 9620 CHUBB RD 20115 WESTNEW DR RICHMOND & MAYBURY PARK DR	1 2 3 4 5	3.14 p 3.15 p 3.17 p 3.18 p 3.18 p	17892 STONEBROOK CT RUSTIC HULL DR & CRANBROOK DR 17589 ROLLING WOS CIR ROLLING WOS CIR & DEER PATH DR 17781 ROLLING WOS CIR	7 8 9 10 11 12	7461 7473 7483 7491 7503 7513	17613 ROLLING WOS CIR HILLTOP VIEW DR & RUSTIC HILL DR CRANBROOK DR & STONEBROOK DR 17672 STONEBROOK DR 18000 STONEBROOK CT 17265 STONEBROOK CR	14 15 16 17 18	7 44 a 7 44 a 7 46 a 7 46 a 7 48 a 7 49 a	16593 SHERWOOD LN 16997 SHERWOOD LN FOREST DR & HORSESHOE DR LYONHURST CIR & LOCHMOOR CIR E 16957 LOCHMOOR CIR E	1 2 3 4 5	821 2 822 2 823 2 824 3 824 3 825 8	17892 STONEBROOK CT 17711 STONEBROOK OR CRAMBROOK DR & RUSTIC HILL DR 17566 HULLTOP VIEW OR 17589 ROLLING WOS CIR
9 Run. 1 2	7 41 2 7 44 2 JHILD 3:30 p 3 31 p	MAYBURY PARK OR & Equestran WOODBEND DR & GREENRIDGE DR 44 47305 SEVEN MILE RD 47041 SEVEN MILE RD	1	320 p 323 p 324 p 2-41.P 732 a	TALL PAYES CT & FED CAX DR 1843 F0X HOLLOW 18273 WOODBURY 12 18443 F0X HOLLOW	13 Run. 1 2	7.54 z LMMD 3 19 p 3 23 p	ASPEN RIDGE RD & BIRCHWOOD DR 29 YERKES AVE & BEAL 18715 MANSBROOK DR	Run: 1 2 3 4 5	WMMD 323 p 330 p 331 p 331 p 333 p	03 1655 SHELDON RD SHELDON RD & THORNAPPLY IN CHERRY RDGE & SHELDON RD 18101 SHELDON RD GOLLED REDGE RD & MATE RING CIP E	6 7 8 9 10 11	825 a 826 a 827 a 827 a 828 a 828 a 829 a	1740 ROLLING WOS GR FOX TRAL LIN & ROLLING WOS OR ROLLING WOS CIR & DEER PATH DR 17337 ROLLING WOS CIR 17410 ROLLING WOS CIR HILLTOP YIEW OR & DEER PATH DR
4 5 6 7	3:31 p 3:33 p 3:35 p 3:37 p 3:38 p 3:40 p	SEVEN MILE FO & BEILI VISTA CT SEVEN MILE FO & OAK LEAF LN 607 FARBROOK ST ORCHARD OR & SCOTT ST 45805 SEVEN MILE FO 45805 SEVEN MILE FO	2 3 4 5 6 7	7.33 a 7.35 a 7.37 a 7.37 a 7.38 a 7.40 a	18273 WOODBURY TALL PARS CT & RED DAK DR 17781 ROLLING WOS CR ROLLING WOS CR & DEER PATH DR 17589 ROLLING WOS CR RUSTIC HILL DR & CRANSROOK DR	3 4 5 6 7 8	3 23 p 3 26 p 3 28 p 3 28 p 3 29 p 3 30 p	18575 UNXSBROOK DR SLIVER SPRING DR & SWAN LAKE DR SLIVER SPRING DR & DRYSTAL LAKE DR SLIVER SPRING DR & DRYSTAL LAKE DR SLIVER SPRING DR & LAKE SUCCESS DR	6 7 8 9 10	3.34 p 3.36 p 3.37 p 3.38 p 3.39 p	OACHARD RIGGE RD & WHITE PINE CIR E ORCHARD RIGGE RD & WHITE PINE CIR E OAK HILL DR & WHITE PINE CIR W 44598 WHITE PINE CIR W WHITE PINE CIR W & LARCHWOOD DR LARCHWOOD DR & WHITE PINE CIR E	12 13 14 15 16 17	8 30 a 8 31 a 8 32 a 8 35 a 8 35 a 8 36 a 8 37 a	46575 RED DAX DR 46300 RED DAX DR RED DAX OR & TALL PINES CT 18208 WOODBURY CT 18225 FCX HOLLOW CT 18215 RED HOLLOW CT 1810 BECK RD
10 11 12 13	3.41 p 3.43 p 3.43 p 3.44 p 3.46 p 3.46 p	AUTUMIN RIDGE DR & SEVEN M LE RD 47122 MAIN ST W MAIN ST W & WESTHILL ST MAIN ST W & WOODHILL RD CLEMENT RD & NORTON CT CLEMENT RD & NORTON CT		741a ADS MII BIWM	17892 STONEBROOK CT	9 Run: 1 2 3	3.31 p LMMP 7.46 a 7.47 a 7.48 a	Silver Spring Dr & Scenc Ln 29 Silver Spring Dr & Scenc Ln Silver Spring Dr & Laas Success Dr Silver Spring Dr & Laas Success Dr	13 Run. 1 2 3	343 p WMDAP 747 a 748 a 749 a	SCI MILE RD & Landhaven Way 03 18585 SHELDON RD SHELDON RD & THORWAPPLE LN OHERRY RIDGE & SHELDON RD	Run: 1 2 3 4	FFMOR 11:59 a 12:08 p 12:09 p 12:12 p	44 18306 BAYBERRY 17151 HILLTOP VIEW 17430 ROLLING WDS 17330 STUNEBROOK
15 16 17 18 19	3.47 p 3 48 p 3.50 p 3.51 p 3.52 p	CLEMENT RO & SUNSET ST CLEMENT RO & FREDERICK ST 18833 VALENCIA ST 46274 PICKFORD ST 18301 PINEBROOK ST	1	305 p 305 p 307 p 308 p 3 23 p 3 15 p	WINDward LAKE & FREESTONE DR JOKNISON CREEK DR & BLACK RIVER OR FREESTONE DR & JOHNSON CREEK DR FREESTONE DR & ALGOWOL'N OR PARKSIDE DR & BOLDER DR	4 5 7 8 9	7 49 a 7 50 a 7 51 a 7 54 a 7 54 a 8 00 a	SILVER SPRING DR & NORTHVILLE PL DR SILVER SPRING DR & DARTMOUTH PL SILVER SPRING DR & SWAN LAKE DR 18715 INNSBROOK DR 18675 INNSBROOK DR YERVES AVE & BEAL	4 5 7 8 9	750 a 750 a 751 a 752 a 754 a 755 a	18101 SHELDON RD WHITE PINE CIRE & WHITE PINE CT ORCHARD RIDGE RD & WHITE PINE CIR E DAX HILL DR & WHITE PINE CIR W 4438 WHITE PINE CIR W WHITE PINE CIR W WHITE PINE CIR W	5 6 7 8	12:16 p 12:23 p 12:27 p 12:31 p	18255 EDENDERRY 21127 ROSEWOOD 49730 EIGHT MILE W 48035 RAVELLO CT 28
20 21 22 23 24	3.53 p 3.55 p 3.56 p 3.58 p 3.58 p 3.59 p	18133 Sheley Pond CT SWADBROOK & PINEBROOK ST 18350 EDENDERRY DR 18308 LAAUGH DR LARAUGH DR & FERMANAGH RD	7 8 Run: 1	316 p 317 p 8*WM 7.36 z	Parkside or & Hawthorke CT Parkside dr & Boulder dr 48 Johkson Creek dr & Wicker Creel dr	Run. 1 2 3 4	MMM/2 316p 317p 318p 319p	18 4360 SX MILE RD DEEP HOLLOW CIR & WILLOW RIDGE DR WILLOW RIDGE DR & DEEP HOLLOW CIR 17729 WILDFLOWER DR	10 11 12 Run:	756 a 757 a 800 a YMMD 324 p	LAACHWOOD DR & WHITE PINE CIR E ORCHARD RIDGE RD & WHITE PINE CIR E Sty Mille RD & Landraven Way 02 Lywwston DR & Courfyille DR	Run 1 2 3 4 5	8 05 a 8 09 a 8 11 a 8 14 a 8 19 a	44070 DEEP HOLLOW CIR 17130 STOMEBROOK OR 18043 STOMEBROOK OR 44524 WHETE PINE CIR E 920 SCOTT ST
Run: 1 2 3 4 5	JHTLP 7.30 a 7.30 a 7.31 a 7.32 a 7.34 a	44 4706 SEVEN MILE RD 47041 SEVEN MILE RD SEVEN MILE RD & Beta Vista CT SEVEN MILE RD & BAK LEAF LN 18893 VALENCA ST	2 3 4 5 6 7	7382 7382 7392 7412 7422 7452	FREESTONE DR & Randow UN N FREESTONE DR & JOHNSON CREEK DR JOHNSON CREEK DR & BLACK RIVER DR FREESTONE DR & YELLOWSTONE DR WINDward LAKE & FREESTONE DR LIVINGSTON DR & ALGONOUN DR	5 6 7 8 9	3.20 p 3.23 p 3.24 p 3.25 p 3.25 p 3.27 p	17999 WILDR.OWER DR WHEATON DR & KOGHLAND LN HIGHLAND LN & BROOKLANE BLYD BROOKLANE BLYD & WABEER LN WABEEK LN & BROOKLANE BLYD	2 3 4 5 6	325 p 326 p 327 p 328 p 328 p	Livingston dr. & Rosewood Ct Livingston dr. & Warwick Ct Gleimoor dr. & Livingston dr. Gleimoor dr. & Courville dr. Carriage way & Algonouin dr.	6 7 8 9 Клт	8:30 z 8:32 z 8:34 z 8:37 z MORCA	22226 HILLSIDE DR 49005 NIVE MILE RD W 22825 VASILIOS CT 22165 BARCLAY DR 13
6 7 8 9 10 11	7:35 a 7:36 a 7:37 a 7:39 a 7:40 a 7:40 a 7:4.	45274 PICKFORD ST 18301 PINEBROOK ST 18133 Shatey Pond CT SHADBROOK & PINEBROOK ST 18355 EDENDERRY DR 18305 EDENDERRY DR 18305 LAALGEH DR	8 9 Run, 1 2	7 47 a 7 48 a DMMO 3 21 p 3 22 p	PARISIDE DR & BOULDER DR PARISIDE DR & HAWTHORKE CT 39 GRISTWOLD ST & LAKE SHORE LN 20634 NORTH/ILLE PL DR	10 11 12 13 14 15	327 p 330 p 331 p 332 p 333 p 334 p	HIGHLAND LN & BROOKLANE BLYD PWE VALLEY DR & DOG HALL RD. CYPRESS POINT DR & COG HALL RD 16003 Jupic HES DR CYPRESS POINT DR & AUGUSTA CT 44114 CYPRESS POINT DR	9 10 11 12	3.31 p -3.33 p 3.34 p 3.35 p 3.36 p 3.37 p	16701 CARRIAGE WAY CARRIAGE WAY ROUNDADOU & S GLACIER MUIDenry WAY & S GLACIER MUIDenry WAY & VENCE CT MUIDenry WAY & MUIDenry CT MuIDenry WAY & RIDGEWOOD CT	1 2 3 4 5 6	7:52 a 7:56 a 7:58 a 8:04 a 8:09 a 8:20 a	16040 Homestead Cr 1587 WWOHESTER DR 41741 Rayburn DR 18240 Cascade DR 18777 Inasbrook DR 44091 Gauway DR
12 13 14 15 16 17	7 43 a 7 45 a 7 46 a 7 47 a 7 50 a 7 50 a	LARAUGH DR & FERMANAGH RD 607 FAIRBROOK ST ORDNARD DR & SCOTT ST 45882 SEVEN MILE RD 48860 SEVEN MILE RD SEVEN MILE RD & AUTUMN RIDGE DR	3 4 5 6 7 8	3 24 p 3 25 p 3 27 p 3 28 p 3 29 p 3 30 p	42847 NORTHAULE PL DR Eight MLE W & NORTHAULE PL DR 41849 Eight MLE W FALLBROCK CT & WOODCREEX BLVD WOODCREEX BLVD & WOODCREEC CT WINTERGREED CR & EIGHT MLE W	16 17 18 Run: 1	337р 338р 340р МММР 715 г	EROLDMOOR % & BROLDMOOR CIR S BROLDMOOR BLVD & BROLDMOOR CIR S 43523 Prestwick CIR 18 17989 WILDRLOWER DR	13 Run: 1 2 3	338 p YVVP 7.31 a 7.32 a 7.33 a	49753 PARKSIDE DR 02 Luvingston DR & Courville DR Luvingston DR & Rosewood CT Luvingston DR & Warwick CT	7 Run: 1 2 3	824 a MORCA 404 p 409 p 417 p	23396 WINNSBORDUGH LN 13 23396 WINNSBORDUGH LN 44091 GALWKY DR 18777 WINSBROCK DR
18 19 20 21 22 23	752 a 753 a 754 a 755 a 756 a 757 a	47122 MAIN ST W MAIN ST W & WESTHILL ST MAIN ST W & WESTHILL ST MAIN ST W & WOODHILL RD CLEMENT RD & NORTON CT CLEMENT RD & SUNSET ST	9 10 11 12 13 14	3.32 p 3.35 p 3.36 p 3.37 p 3.38 p 3.39 p	EXENT MILE W & SPRING LN DANIELLE DR & CAMBRIDGE CT 3923 GOL/VIEW DR WIXDRIDGE DR & MIXDSOME DR WINDRIDGE DR & FOXWARY CT SEVEN MILE RD & WIXDRIDGE DR	2 3 4 5 6 7	7 16 a 7 17 a 7 18 a 7 19 a 7 20 a 7 22 a	17729 WILDRUWER DR WILLOW RIDGE DR & DEEP HOLLOW CIR DEEP HOLLOW CIR & WILLOW RIDGE DR HIGHLAND LIK & BROOKLANE BLVD BROOKLANE BLVD & WABEEK LN WABEEK LN & BROOKLANE BLVD	4 5 6 7 8 9	7,34 a 7,35 a 7,36 a 7,39 a 7,40 a 7,40 a 7,41 a	GLEMMOOR DR & LYVIGSTON DR GLEMMOOR DR & COURVILLE DR CARRIAGE WXY & ALGONOURN DR 15701 CARRIAGE WXY CARRIAGE WXY ROUNCABOU & S GLACIER MURDHY WXY & S GLACIER	4 5 6 7	425 p 4.31 p 4.32 p 4.38 p	18240 CASCADE DR 15871 WINCHESTER DR 41741 RAYBURN DR 16040 HOMESTEAD CJR 28
24	7.58 1	CLEMENT RD & FREDERICK ST	15 16	340 p 342 p	SEVEN MILE RD & MEADOWBROOK RD	8	7.23 1	HIGHLAND LN & BROOKLANE BLVD	12	7422	MUIDERTY WAY & VENICE CT	1		
1	юна.D 3.20 р 322 р	05 White Pines DR & BRAYDON CT White Pines DR & BERTRAM DR	17 18 19	344 p 345 p 346 p	MEADOWBROCK RD & HARBERT CT SEVEN MILE RD & PLERSON DR STOALEIGH ST & SMOCK OPPOLLO ST & FRY RD DROUTD ST & FRY RD	10 11 12	724 ± 726 ± 727 ± 728 ± 728 ±	WHEATON DR & HIGHLAND LN 16111 PINE VALLEY DR CYPRESS POINT DR & COG HILL RD CYPRESS POINT DR & Japter Hills DR 16472 Jonger Hills DR	12 13	7431 7441 7451	MUDENY WAY & MUDENY CT MUDENY WAY & RIDGEWOOD CT 49753 PARKSIDE DR	2 3 4 5	3.56 p 3.59 p 4 01 p 4 03 p 4 14 p	22180 BARCLAY OR 22825 VASUOS CT 49005 NWE MILE RD W 22226 HRLLSIDE CT 920 S00TT ST
1 2 3 4 5 6 7	3.20 p 3.22 p 3.22 p 3.25 p 3.25 p 3.27 p 3.28 p 3.28 p 3.30 p	White Pines DR & BRAYDON CT White Pines DR & BERITRAM DR VICLET, DI & BERITRAM DR DEVRON (CT & FLALER DR IRVINE DR & VIOLET LN IRVINE DR & MOORGATE ST 22320 JANUA MARIA CT	17 18 19 20 21 22 23 24 25	344 p 345 p 346 p 347 p 348 p 349 p 350 p 352 p 352 p 354 p	SEVEN MILE RD & PIERSON DR STOKLEIGH ST & SMOCK OPPOLID ST & FRY RD OPPOLID ST & MAXOFEL ST 19476 MAXWELL ST STOKLEIGH ST & MARTHRIDGE DR SEVEN MILE RD & NORTHRIDGE DR SEVEN MILE RD & NARTHRIDGE DR SEVEN MILE RD & HARBOUR VL DR	10 11	726 a 727 a	16111 PINE VALLEY DR CYPRESS POINT DR & COG HILL RD	12 13 AM R.m. 1	744 a 745 a ERMAN CAME 401 p	MURDenty WAY & MURDenty CT MURDenty WAY & RUDGEWOOD CT 49753 PARKSIDE DR ELEMENTARY	2 3 4 5 6 7 8 9 Fiun.	3.59 p 401 p 403 p 414 p 422 p 424 p 426 p 426 p 429 p	22825 VASELIOS CT 49005 INTIE INTIE RD W 22226 AVLISIDE CT 920 SCOTT ST 17190 STOKEBACOK DR 18043 STOKEBACOK DR 44524 WHITE PINE CIR E 44070 DEEP HOLLOW CIR 06
1 2 3 4 5 6 7 Run. 1 2 3 4 5	320 p 322 p 322 p 325 p 327 p 328 p 330 p KHLP 735 a 7.36 a 7.37 a 7.39 a 7.41 a	What Pines DR & BRAYDON CT What Pines DR & BERTRAM DR VICLET, DY & BERTRAM DR DEVRON (CT & TULLER DR IFWINE DR & VIOLET LN IRVINE DR & MORGATE ST 22220 ANNA MARIA CT OS What Pines DR & BRAYDON CT What Pines DR & BRAYDON CT What Pines DR & BERTRAM DR VIOLET LN & BERTRAM DR DEVRON CT & FULLER DR IRVINE DR & VIOLET LN	17 18 19 20 21 22 23 24 25 26	344 p 345 p 346 p 347 p 348 p 350 p 350 p 350 p 355 p 0400 P 720 a 721 a 723 a	SEVEN MILE RD & PIERSON DR STOKLEIGH ST & SMOCK OPPOLID ST & FRY RD OPPOLID ST & MAYOFELL ST 19476 MAXWELL ST STORELEIGH ST & MARRYN ST SEVEN MILE RD & NORTHRIDGE DR CARDENE WAY & NORTHRIDGE DR SEVEN MILE RD & NORTHRIDGE DR SEVEN MILE RD & ORTHRIDGE DR SEVEN MILE RD & CORLINA DR 39 LAKE SHORE LN & GRISMOLD ST GRISMOLD ST & NORTHRILE PL DR EIGHT MILE W & NORTHRILE PL DR	10 11 12 13 14 15 16 17 18 RunL 1 2 3 4	726 a 727 a 728 a 728 a 730 a 730 a 730 a 733 a 734 a 734 a 734 a 734 a 745 a	16111 PINE VALLEY DR CYTRESS POINT DR & COG HILL RD CYTRESS POINT DR & LOG HILL RD CYTRESS POINT DR & Jupder Hils DR TIGNT JUPICE POINT DR BROWDINGEN & BROWNT DR BROWDING N & BROWNT DR BROWDING N & BROWNT DR SCALE ADR & E NORTHAULE TR E NORTHAULE TR E NORTHAULE TR 40/73 NORTHAULE TR 40/70 NORTHAULE TR	12 13 R.n. 1 2 3 4 5 6 7	744 a 745 a ERMAN CAME 401 p 402 p 404 p 405 p 406 p 407 p 409 p	MURDenty WAY & MURDenty CT MURDenty WAY & RODGEWOOD CT 49753 PARKSIDE DR CONTRACTOR OF LEASE ELEMENTARY OF AG43 MARE MILE RD W ANNE MILE RD W	23456789 Fiun. 123456	359 p 401 p 403 p 414 p 422 p 424 p 422 p 424 p 426 p 429 p 1201 p 1205 p 1205 p 1207 p 1216 p 1216 p 1217 p	22825 VASILIOS CT 49005 MINE MILE RD W 22226 HALLSIDE CT 2203 SQUT ST 17130 STONEBROOK DR 44524 WHITE PINE CIR E 44070 DEEP HOLLOW CIR 06 47725 BELLAGIO 20490 WESTVIEW 21081 Equestrum 49569 SEVEN MILE 18852 BAVBERRY
1 2 3 4 5 6 7 7 2 3 4 5 6 7 7 8 4 1	3.20 p 3.22 p 3.22 p 3.25 p 3.27 p 3.28 p 3.30 p KARLP 7.35 a 7.35 a 7.35 a 7.37 a 7.39 a	What Pines DR & BRAYDON CT What Pines DR & BERTRAM DR YOLETJUK & BERTRAM DR DEVRON CT & FULLER DR IFWINE DR & VIOLET LN IRVINE DR & VIOLET LN IRVINE DR & VIOLET LN IRVINE DR & MORGATE ST 2220 ANNA MARKA CT 05 What Pines DR & BRAYDON CT What Pines DR & BRAYDON CT BRAYDON CT BRAYDON CT COS COS COS COS COS COS COS COS	17 18 19 20 21 22 23 24 25 26 Run. 7 2 3 4 5 6 7 8 9	3 44 p 3 45 p 3 47 p 3 47 p 3 48 p 3 50 p 7 20 a 7 20 a 7 22 a 7 28 a 7 28 a 7 30 a 7 33 a	SEVEN MILE RD & PIERSON DR STOKELEGH ST & SMOCK OPPOLLD ST & FRY RD OPPOLLD ST & FRY RD OPPOLLD ST & MAYOFELL ST ISTORELEGH ST & MARRIVN ST SEVEN MILE RD & NORTHRIDGE DR EXRODENE WAY & NORTHRIDGE DR SEVEN MILE RD & ARRBOUR VL DR SEVEN MILE RD & ARRBOUR VL DR SEVEN MILE RD & GORLINA DR 39 39 39 39 39 39 39 39 50 SEVEN MILE RD & GORLINA DR EXEMPLE W & SORTHRILLE PL DR EXEMPLE ST & WOODCREEK BLVD WOODCREEK BLVD & WOODCREEK BLVD WOODCREEK BLVD & WOODCREEK BLVD WOODCREEK BLVD & WOODCREEC CT WINTERGREEN CR & RDGT MILE W EXEMPLE DR & CAMBRIDGE CT	70 11 12 13 14 15 16 17 18 Run. 1 2 3 4 5 6 7 Run. 1	726 a 727 a 728 a 728 a 730 a 730 a 733 a 733 a 734 a 736 a 8 8 8 9 3 a 9 3 a 9 3 17 p 3 18 p 3 18 p 3 18 p 3 20 p 3 21 p 3 22 p 3 34 p 8 9 9 9 7 37 a	16111 PINE VALLEY DR CYTRESS POINT DR & COG HOLL RD CYTRESS POINT DR & LOG HOLL RD CYTRESS POINT DR & LIGUSTA CT 44114 CYTRESS POINT DR BROADMOOR N & BROADMOOR CR S BROADMOOR NA BROADMOOR CR S 43523 Prestwick CR 30 DELTA DR & E MORTHVILLE TR E MORTHVILLE TR & MEADOW TR 40783 MORTHVILLE TR FAIRFIELD CT & COACHWOOD CR 40545 COACHWOOD CR 874 CENTER ST N 30 43560 SXI MILE RD	12 13 R.m. 1 2 3 4 5 6 7 8 9 10 11 12 13	744 2 745 3 ERIMAN CAME 402 p 404 p 405 p 405 p 405 p 405 p 407 p 409 p 412 p 413 p 414 p 416 p 416 p 417 p	MURDENTY WAY & MURDENTY CT MURDENTY WAY & RODGEWOOD CT 497531 PARKSIDE DR ELEMENTARY D4 40643 NINE MILE RD W NINE MILE RD W & CHELSEA LN CASTLEWOOD & INTSIC FOREST 43488 CASTLEWOOD 2172 INTSIC FOREST 23220 MYSTIC FOREST 2320 MYSTIC FOREST	23456789 Fun. 123456789	3.59 p 401 p 403 p 414 p 422 p 424 p 426 p 429 p NNMO 1201 p 1205 p 1207 p 1207 p 1207 p 1214 p	22825 VASEUOS CT 49005 MNE MILE RD W 22256 HALLSDE CT 2203 SOUT ST 17130 STONEBROOK DR 44524 WHITE PINE CR E 44070 DEEP HOLLOW CR 06 47725 BELLAGO 20490 WESTVIEW 21081 Equestruin 4966 SEVEN MILE 18552 BAYBERRY
1 2 3 4 5 6 7 8 4 5 6 7 8 4 5 6 7 8 4 5 6	320 p 322 p 322 p 325 p 327 p 328 p 330 p KMLP 735 a 7.35 a 7.37 a 7.39 a 7.39 a 7.41 a 7.42 a 7.44 a PHILD 3.19 p	White Pines DR & BRAYDON CT White Pines DR & BERTRAM DR VICLET, DY & BERTRAM DR DEVRON (CT & FULLER DR FRVINE DR & VIOLET LN IRVINE DR & VIOLET LN IRVINE DR & MORGATE ST 22320 ANNA MARIA CT OS White Pines DR & BRAYDON CT White Pines DR &	17 18 19 20 21 22 23 24 25 26 Run. 1 2 3 4 5 6 7 8	3 44 p 3 45 p 3 46 p 3 47 p 3 48 p 3 50 p 3 50 p 3 50 p 3 52 p 3 55 p 0 4 V P 7 20 a 7 21 a 7 23 a 7 26 a 7 27 a 7 28 a 7 30 a	SEVEN MILE RD & PIERSON DR STOKLEIGH ST & SMOCK OPPOLLD ST & FRY RD OPPOLLD ST & FRY RD OPPOLLD ST & MAYOFELL ST 19776 MAXMEL ST STOKELENG HST & MARIYN ST SEVEN MILE RD & NORTHRIDGE DR EARDENE WAT & NORTHRIDGE DR SEVEN MILE RD & NORTHRIDE PL DR 41494 FORT MILE W FALLBROOK CT & WOODCREEK BLVD WOODCREEK BLVD & WOODCREEK CT WINTERGREDC CR & EDIGTT MILE W EDIGTT MILE W & SPRING LN	70 11 12 13 14 15 16 17 18 Run. 1 2 3 4 5 6 7 Run. 1	726 a 727 a 728 a 728 a 730 a 730 a 730 a 730 a 730 a 733 a 734 a 736 a NMMO 316 p 316 p 317 p 318 p 320 p 321 p 324 p	16111 PINE VALLEY DR CYTRESS POINT DR & COG MILL RD CYTRESS POINT DR & ALOG MILL RD TYPRESS POINT DR & ALOGUSTA CT 4114 CYTRESS POINT DR & ALOGUSTA CT 4114 CYTRESS POINT DR BROADMOOR N & BROADMOOR CIR S BROADMOOR BLYD & BROADMOOR CIR S 43523 Prestwick CIR 30 DELTA DR & E MORTHMULE TR E MORTHMULE TR 40725 MORTHMULE TR 40725 MORTHMULE TR 40726 MORTHMULE TR 40727 MORTHMULE TR 40726 MORTHMULE TR 40727 MORTHMULE TR 40726 MORTHMULE TR 40727 MORTHMULE TR 40727 MORTHMULE TR 40726 MORTHMULE TR 40727 MORTHMULE T	12 13 R.m. 1 2 3 4 5 6 7 8 9 10 11 12 13 14 Run 1 2 3	744 2 745 3 ERMAN CAME 401 p 402 p 404 p 405 p 405 p 405 p 405 p 412 p 413 p 414 p 416 p 416 p 417 p 418 p CAME 815 a 817 a 8.18 a	MURDENTY WAY & MURDENTY CT MURDENTY WAY & MORGEWOOD CT 49753 PARKSIDE DR ELEMENTARY D4 49643 NINE MILE RD W NINE MILE RD W & CHELSEA LN CASTLEWOOD & INFSTIC FOREST 43488 CASTLEWOOD 2172 MYSTIC FOREST 2220 MYSTIC FOREST 4020 COTTSFORD ST 4021 WYNGATE DR 4051 WYNGATE DR 4351 COTTSFORD ST 4051 COTTSFORD ST 4051 COTTSFORD ST 4051 COTTSFORD ST 4051 COTTSFORD ST 4051 COTTSFORD ST 4051 MYNGATE DR 4351 COTTSFORD ST 404 4051 MYNGATE DR 4351 COTTSFORD ST 404 4051 MYNGATE DR 4351 COTTSFORD ST 43461 COTTSFORD ST 4351 COTTSFORD ST 4352 COTTSFORD ST 4352 COTTSFORD ST 4352 COTTSFORD ST 4352 COTTSFORD ST 4351 COTTSFORD ST 4351 COTTSFORD ST 4352 COTTS	23456789 Fun. 123456789	359p 401p 403p 414p 422p 424p 424p 424p 424p 429p 1201p 1205p 1207p 1207p 1207p 1207p 1216p 1216p 1217p 1218p 1219p 1221p	22225 VASEUOS CT 49005 MINE MILE RD W 2225 ARUSDE CT 320 SCOTT ST 17130 STONEBROOK DR 44524 WHITE PINE CR E 44070 DEEP HOLLOW CR 06 47725 BELLAGIO 20490 WESTVEW 21081 Equestran 49665 SEVEN MILE 18852 RAYBERRY 18851 RAYBERRY 18851 RAYBERRY 18851 RAYBERRY 18841 HEATHER RIDGE 17919 CRESTBROOK 17477 MYSTIC VALLEY 10
1 2 3 4 5 6 7 8 4 5 6 7 8 4 5 6 7 8 4 5 6	320 p 322 p 322 p 325 p 325 p 326 p 326 p 326 p 328 p 330 p KrdLP 735 a 7.35 a 7.35 a 7.35 a 7.37 a 7.41 a 7.41 a 7.42 a 7.41 a 3.19 p 3.20 p 3.21 p 3.22 p	What Price DR & BRAYDON CT What Price DR & BERTRAM DR VICLET, DY & BERTRAM DR DEVRON CT & TLALER DR IFWINE DR & WOORGATE ST 22220 ANNA MARIA CT OS What Prices DR & BRAYDON CT What Prices DR & BRAYDON CT BRAYDON CT & FULLER CHICKEN CT &	17 18 19 20 22 22 22 22 22 22 22 22 22 22 22 22	3 44 p 3 45 p 3 45 p 3 47 p 3 48 p 3 50 p 3 50 p 3 52 p 3 52 p 3 55 p 0 4 V P 7 20 a 7 21 a 7 25 a 7 26 a 7 27 a 7 30 a 7 33 a 7 35 a 7 35 a	SEVEN MILE RD & PIERSON DR STOKELEGY ST & SMOCK OPPOLLD ST & FRY RD OPPOLLD ST & FRY RD OPPOLLD ST & MAYOFELL ST INFO MAXIMUM ST SEVEN MILE RD & NORTHRIDGE DR EARDENE WAY & NORTHRIDGE DR SEVEN MILE RD & NORTHRIDGE DR SEVEN MILE RD & NORTHRIDGE DR SEVEN MILE RD & CORLINA DR 39 LAKE SHORE LN & GRISWOLD ST GRISWOLD ST & NORTHRILE PL DR EIGHT MILE W & NORTHRILE PL DR EIGHT MILE W & NORTHRILE PL DR EIGHT MILE W & NORTHRILE PL DR HIMMERDENT MILE W FALLBROOK CT & WOODREDE CT WINTERGEEN CR & EIGHT MILE W EIGHT MILE W & SPRING LN DAVTELLE DR & CAURACCE CT 39/26 GOLYNEW DR WINDRIDGE DR & WINDSOME DR WINDRIDGE DR & WINDRIDGE DR SEVEN MILE RD & WANDRIDGE DR	70 11 12 13 14 15 16 17 18 Run. 1 2 3 4 5 6 7 Run. 1 2 3 4 5 6 7	726 a 727 a 728 a 728 a 730 a 740 a 740 a 740 a 740 a 745 a	16111 PINE VALLEY DR CYTRESS POINT DR & COG MILL RD CYTRESS POINT DR & ALOGI MILL RD TRESS POINT DR & ALOGISTA CT 1647 J-pter Hils DR CYTRESS POINT DR & ALOGISTA CT 4114 CYTRESS POINT DR BROADMOOR N & BROADMOOR CR S BROADMOOR NI & BROADMOOR CR S BROADMOOR & BROADMOOR CR S BROADMOOR & BROADMOOR CR S BROADMOOR & BROADMOOR CR S BROADMOOR & CR 90 CEITA DR & E MORTHYALLE TR E NORTHYALLE TR A0470 NORTHYALLE TR A0470 NORTHYALLE TR A0470 NORTHYALLE TR ANDROM TR & COACHWOOD CR	12 13 R.m. 1 2 3 4 5 6 7 8 9 10 11 12 13 13 14 Run 1 2	744 2 745 3 ERMAN 4001 p 402 p 402 p 404 p 405 p 405 p 405 p 405 p 405 p 413 p 416 p 417 p 418 p	MURDENTY WAY & MURDENTY CT MURDENTY WAY & MURDEWOOD CT 49753 PARKSIDE DR ELEMENTARY 04 49643 NINE MILE RD W NINE MILE RD W & DHELSEA UN CASTLEWOOD & MINSTIC FOREST 44982 CASTLEWOOD 23172 MINSTIC FOREST 22220 MINSTIC FOREST 44020 COTTASPORD ST 4051 COTTASPORD ST 4051 COTTASPORD ST 4051 MINE MILE RD W CASTLEWOOD & MINSTIC FOREST 43961 COTTASPORD ST 43961 COTTASPORD ST 44020 COTTASPORD ST	2345 6789 Funt 12345 6789 Runc 12345 6	3599 4019 4029 4029 4029 4220 4220 4220 4220 422	22225 VASELOS CT 49005 MINE MILE RD W 2226 RULSDOE CT 920 SCOTT ST 17139 STONEBROOK OR 16043 STONEBROOK OR 44524 MINTE PINE CIR E 44070 DEEP HOLLOW CIR 06 47725 BELLAGIO 20490 WESTVIEW 21081 Equestran 49969 SEVEN MILE 18827 ANYERRY 18841 HEATHER RIDGE 17919 CRESTBROOK 17477 MINSTIC VALLEY 10 22045 BECK RD 47530 BELLAGIO OR RUCRENCE DR & AVELLO CT 49305 BELLAGIO CT 47530 BELLAGIO CT 47540 BELLAGIO CT 47540 BELLAGIO CT 47550 BELAGIO CT 47550 BELLAGIO CT 47550 BELLAGIO CT 47550
1 2 3 4 5 6 7 Run. 1 2 3 4 5 6 7 Run. 1 2 3 4 5 6 7 7 Run. 1 2 3 4 3 4 5 6 7 7 8 1 7 8 1 7 8 1 7 8 1 7 8 1 7 8 7 7 8 8 7 8 8 7 8 8 7 8 8 7 8	320 p 322 p 322 p 325 p 325 p 327 p 328 p 330 p RrdLP 735 a 7.35 a 7.35 a 7.35 a 7.37 a 7.41 a 7.42 a 7.44 a 319 p 320 p 321 p 322 p 322 p 322 p 322 p 322 p 320 p 322 p 320 p 321 p 322 p 322 p 7.41 a 7.45 a 7.37 a 7.45 a 7.47 a 7.45 a 7.45 a 3.36 p 3.26 p 3.27 p 7.35 a 7.37 a 7.37 a 7.37 a 7.45 a 7.37 a 7.45 a 7.47 a 7.45 a 7.45 a 7.47 a 7.45 a 7.47 a 7.45 a 7.45 a 7.47 a 7.45 a 7.47 a 7.45 a 7.45 a 7.47 a 7.45 a 3.26 p 3.26 p 3.26 p 3.27 p 3.26 p 3.27 p 3.26 p 3.27 p 3.26 p 3.27 p 3.27 p 3.26 p 3.27 p 7.45 a 7.45 a 7.45 a 3.36 p 3.35 p	Whate Prices DR & BRAYDON CT Whate Prices DR & BERTRAM DR VICLET_UK & BERTRAM DR CVIDET_UK & BERTRAM DR DEVRONCT & TULLER DR IFWINE DR & VIOLET LN IRVINE DR & MOORGATE ST 22220 ANNA MARIA CT 05 Whate Prices DR & BRAYDON CT Whate Prices DR & BRAYDON CT 42 42 43 Waterland DR & MILLSIDE DR Par Race DR & MALSIOE DR Par Race DR & MARCH CT 43 Water Inter DR BAR Price CT	17 18 19 20 21 22 23 24 25 6 7 8 9 10 11 12 13 14 15 16 7 8 9 10 11 21 22 34 25 6 7 8 9 10 11 22 34 25 6 7 8 9 10 11 22 34 25 6 7 8 9 10 11 22 34 25 26 21 22 34 25 26 21 22 34 25 26 21 20 21 22 34 25 26 26 21 22 34 25 26 26 26 26 26 26 26 26 27 26 26 26 26 26 26 26 26 26 26 26 26 26	3 44 p 3 45 p 3 47 p 3 47 p 3 48 p 3 50 p 7 20 a 7 30 a 7 40 a 7 45 a 7 45 a 7 45 a 7 45 a 7 51 a 7 55 a	SEVEN MILE RD & PIERSON DR STOKELEGH ST & SMOCK OPPOLLD ST & FRY RD OPPOLLD ST & MAYOFELL ST STORELEGH ST & MARRIVN ST SEVEN MILE RD & MORTHRIDGE DR CARDENE WAY & NORTHRIDGE DR SEVEN MILE RD & CORLINA DR SEVEN MILE RD & MORTHRILE PL DR ENGHT MILE W & SORT-WILLE PL DR SEVEN MILE RD & MORTHRILE PL DR MINDRIDGE DR & SINGS ONE CT SEVEN MILE RD & MORDRIDGE CT SEVEN MILE RD & MARSOME DR WINDRIDGE DR & SWINDSOME DR WINDRIDGE DR & MANDRI DGE DR SEVEN MILE RD & PIERSON DR STOKELEGH ST & MARLYN ST SEVEN MILE RD & PIERSON DR STOKELEGH ST & MARLYN ST SEVEN MILE RD & MARDYN SE SEVEN MILE RD & MARDNIGE DR CARDENE WAY & NORTHRIDGE DR CARDENE WAY & NORTHRIDGE DR SEVEN MILE RD & HARBOUR VL DR	70 11 12 13 14 15 16 17 18 Run. 1 2 3 4 5 6 7 Run. 1 2 3 4 5 6 7 Run. 1 2 3 4 5 6 7 8 8 8 8 8 8 8 8 8 8 8 8 8 8 8 8 8 8	726 a 727 a 728 a 728 a 728 a 730 a 730 a 730 a 730 a 733 a 734 a 736 a 316 p 316 p 316 p 317 a 318 p 320 p 321 p 320 p 321 p 742 a 742 a 744 a 745 a 744 a 745 a 744 a 745 a 745 a 745 a 747 a	16111 PARE VALLEY DR CYTRESS POINT DR & COG MILL RD CYTRESS POINT DR & ALOGI MILL RD TYRESS POINT DR & ALOGISTA CT 1647 J-ptrzt Hils DR EROADMOOR N & BROADMOOR CR S BROADMOOR N & BROADMOOR CR S BROADMOOR NI DY & BROADMOOR CR S BROADMOOR CR S BROADMOOR CR S BROADMOOR CR S BROADMOOR CR S DELTA OR & E MORTHYALLE TR E NORTHYALLE TR A070 NORTHYALLE TR A070 NORTHYALLE TR FAIRFIELD CT & COACHWOOD CR 40834 COACHWOOD CR 40834 COACHWOOD CR 25 NEWEASTLE CT & MANOR WOOD DR MISSION POINTE & MANOR WOOD DR MISSION POINTE & MANOR WOOD DR	12 13 Run 1 2 3 4 5 6 7 8 9 10 11 12 3 4 5 6 7 8 9 10 11 12 3 4 5 6 7 8 9 10 11 12 3 4 5 6 7 8 9 10 11 12 3 4 5 6 7 8 9 10 11 12 3 4 5 6 7 8 9 10 11 12 3 4 5 6 7 8 9 10 11 12 3 4 5 6 7 8 9 10 11 12 13 10 10 10 10 10 10 10 10 10 10 10 10 10	744 2 745 3 EFIMAN CAME 401 p 402 p 402 p 403 p 404 p 405 p 405 p 405 p 405 p 405 p 410 p 410 p 410 p 410 p 410 p 411 p 416 p 416 p 416 p 416 p 416 p 417 p 418 p CAME 815 a 815 a 817 a 815 a 817 a 819 a 820 a 822 a 825 a	MURDENTY WAY & MURDENTY CT MURDENTY WAY & MURDENY CT MURDENTY WAY & MURDENYOOD CT 49753 PARKSIDE DR ELEMENTARY 04 40643 NINE MILE RD W NINE MILE RD W ANNE COTESTORD ST 4020 COTTESTORD ST 4020 COTTESTORD ST 40260 NINE MILE RD W CASTLEWOOD 23172 MYSTIC FOREST 40461 COTTESTORD ST 40560 NINE MILE RD W CASTLEWOOD 23172 MYSTIC FOREST 40461 COTTESTORD ST 40461 COTTESTORD ST 40471 COTTESTORD ST	23456789 Fun. 23456789 Fun. 23456789 Fun. 123456789101123141516718	3599 4019 4019 4019 4029 4220 4220 4220 4220 4220 12019 12029 12000 12000 12000 12000 12000 12000 12000 12000 1200	22225 VASELOS CT 49005 MINE MILE RD W 2226 RULSDOE CT 920 SCOTT ST 17190 STOKEBROOK OR 184321 WHITE PINE CIR E 44070 DEEP HOLLOW CIR 06 47725 BELLAGIO 20490 WESTVEW 21081 Equestion 4966 SEVEN MILE 1857 DAYBERRY 18841 HEATHER RIDGE 17919 CRESTBROOK 17477 MYSTIC VALLEY 10 22045 BECK RD 47530 BELLAGIO OR RUGENCE DR & RAVELLO CT 40035 RAVELLAGIO CT 47530 BELLAGIO CT 47540 BELLAGIO CT 47550
1 2 3 4 5 6 7 Run. 1 2 3 4 5 6 7 Run. 1 2 3 4 5 6 7 Run. 1 2 3 4 5 6 7 8	320 p 322 p 322 p 322 p 325 p 325 p 326 p 327 p 328 p 330 p 7 35 a 7 37 a 7 45 a 7 45 a 7 45 a 7 35 a 7 35 a 7 35 a 7 45 a 7 45 a 7 33 a 9 3 330 p 8 330 p 7 333 a 9 3330 p 3 330 p 3 340 p 3 342 p	What Price DR & BRAYDON CT What Price DR & BERTRAM DR VOLETIN & SERTISAN DR EVRON CT & FULLER DR EVRON CT & SUBSTITUTION EVRON CT & FULLER DR EVRON FOR EVRUER FR W EVRON FOR FOR EVRON CT & FULLER DR EVRON FOR	17 18 19 22 12 22 24 25 6 Rut. 1 2 3 4 5 6 7 8 9 10 11 12 13 14 15 16 17 18 19 20 12 22 23 4	3 44 p 3 45 p 3 45 p 3 47 p 3 48 p 3 50 p 7 20 a 7 23 a 7 25 a 7 26 a 7 26 a 7 30 a 7 30 a 7 30 a 7 40 a 7 40 a 7 45 a 7 51 a 3 16 p 3 17 p 3 18 p 3 17 p 3 18 p 3 16 p 3 17 p 3 18 p 3 17 p	SEVEN MILE RD & PIERSON DR STOKELEGY ST & SMOCK OPPOLLD ST & FRY RD OPPOLLD ST & FRY RD OPPOLLD ST & MAXOFELL ST INFOR MAXIMEL ST STOKELEGY ST & MARTIN'S T SEVEN MILE RD & NORTHRIDGE DR EXROME WAY & NORTHRIDGE DR SEVEN MILE RD & MARDUR VL DR SEVEN MILE RD & MARDUR VL DR SEVEN MILE RD & CORLINA DR SEVEN MILE RD & CORLINA DR SEVEN MILE RD & CORLINA DR SEVEN MILE RD & MORTHRIDEE PL DR ERGHT MILE W & NORTHRILE PL DR ERGHT MILE W & SPRING LN DAVTELLE DR & CAMBRIDGE CT 39728 GOLFAEW DR WINDRIDGE DR & SPRING LN DAVTELLE DR & CAMBRIDGE CT SEVEN MILE RD & WOOR RDGE CT SEVEN MILE RD & WOOR RDGE CT SEVEN MILE RD & MARDOWRROOK RD WEADOWRROOK RD & MARDERT CT SEVEN MILE RD & MAXOR DGE DR SEVEN MILE RD & MARDOWROOK RD WEADOWRROOK RD & MARDERT CT SEVEN MILE RD & MAXOFLIC ST STOKELEGY ST & MAXIVELL ST STOKELEGY ST & MAXIVELL ST STOKELEGY ST & MARDOWR DGE CARDENE WAY & NORTHRIDGE DR CARDENE RD & DORINGED R CARDENE RD & MARDENE DR CARDENE RD & MARDENE DR MARDINGED RD & MARDENE DR CARDENE RD & MARDENE DR MARDINGED RD & MARDENE DR MARDINGED RD & MARDENE DR CARDENE RD & MARDENE DR CARDENE RD & MARDENE DR CARDENE RD & MARDENE DR MARDINGED RD & MARDENE DR MARDINGED RD & MARDENE DR MARDENE RD &	10 11 13 14 15 16 7 8 9 10 11 2 3 4 5 6 7 8 9 10 11 2 3 4 5 6 7 8 9 10 11 2 3 4 5 6 7 8 9 10 11 2 3 4 5 6 7 8 9 10 11 2 3 4 5 6 7 8 9 10 11 2 3 4 5 6 7 8 9 10 11 2 3 4 5 6 7 8 9 10 11 10 11 10 11 10 11 10 11 10 11 10 10	7264 7273 7281 7281 7304 7304 7304 7304 7304 7304 7304 7304	16111 PINE VALLEY DR CYTRESS FONT DR & COG HILL RD CYTRESS FONT DR & COG HILL RD CYTRESS FONT DR & ADDER HIS DR 1647 J.ptrz HIS DR CYTRESS FONT DR & AUGUSTA CT 44114 CYTRESS FONT DR BRAADAOCR N & BROADMOOR CR S BROADMOOR BLYD & BROADMOOR CR S 43523 Preshwick CR 30 OELTA DR & E MORTHVILLE TR E MORTHVILLE TR & MEADOW TR 40783 NORTHVILLE TR FAIRFIELD CT & COACHWOOD CR 40783 NORTHVILLE TR FAIRFIELD CT & COACHWOOD CR 4054 COACHWOOD CR 4053C COACHW	12 13 Run 1 2 3 4 5 6 7 8 9 10 11 12 3 4 5 6 7 8 9 10 11 12 3 4 5 6 7 8 9 10 11 12 3 4 5 6 7 8 9 10 11 12 3 4 5 6 7 8 9 10 11 12 3 4 5 6 7 8 9 10 11 12 3 4 5 6 7 8 9 10 11 12 3 4 5 6 7 8 9 10 11 12 13 10 10 10 10 10 10 10 10 10 10 10 10 10	744 2 745 2 ERMAN CAME 401 p 402 p 404 p 405 p 405 p 405 p 405 p 412 p 413 p 413 p 414 p 416 p 416 p 417 p 418 p CAME 815 2 817 2 818 2 819 3 820 2 825 2	MURDENTY WAY & MURDENTY CT MURDENTY WAY & MURDENY CT MURDENTY WAY & MURDENY COO CT 49753 PARKSIDE DR CONTRACTOR AND AN AND AND AND AND AND AND AND AND	23456789 Fun. 23456789 Fun. 23456789 Fun. 123455789101112131415167181920 Func. 2	3599 4019 4019 4019 4029 4220 4220 4220 4220 4220 12019 12029 12019 12029 1200	22225 VASELOS CT 49005 MINE MILE RD W 2226 RULSDOE CT 920 SCOTT ST 17190 STOKEBROOK OR 44224 WHITE PINE CIR E 44070 DEEP HOLLOW CIR 06 47725 BELLAGIO 20490 WESTVIEW 21081 Equestion 49669 SEVEN MILE 18952 BAYBERRY 18841 HEATHER RIDGE 17919 CRESTBROOK 17477 MINSTIC VALLEY 10 22045 BECK RD 47530 BELLAGIO DR FLORENCE DR & RAVELLO CT 40035 RAVELLO CT 40035 RAVELLO CT 40035 RAVELLO CT 47530 BELLAGIO DR 10 21321 BECK RD 1325 BE
1 2 3 4 5 6 7 Run. 1 2 3 4 5 6 7 Run. 1 2 3 4 5 6 7 8 Run. 1 2 3 4 5 6 7 8 Run. 1 2 3 4 5 6 7 8 Run. 1 2 3 4 5 6 7 8 8 8 8 7 8 8 8 8 8 7 8 8 8 8 8 8 8	320 p 322 p 322 p 322 p 325 p 327 p 326 p 327 p 328 p 330 p 735 a 735 a 735 a 735 a 735 a 737 a 330 p 741 a 741 a 320 p 321 p 322 p 330 p 741 a 320 p 321 p 322 p 741 a 320 p 741 a 741 a 745 a 745 a 745 a 330 p PHILP 737 a 336 p 741 a 745 a 74	What Price DR & BRAYDON CT What Price DR & BERTRAM DR VOLETI, UK & SERTIGAM DR EVRON CT & FULLER DR EVRON CT & STOLET LN IRVINE DR & MOORGATE ST 22220 ANNA MARIA CT OS What Prices DR & BRAYDON CT What Prices DR & BRAYDON CT 42 42 43 44 45 42 43 44 45 43 44 45 43 44 45 43 44 45 45 45 45 45 45 45 45 45	17 18 19 20 21 22 23 24 25 6 7 8 9 10 11 12 13 14 15 16 17 18 19 20 12 22 23 24 R. T. 2. 3. 4. 5. 6 7 8 9 10 11 12 13 14 15 16 17 18 19 20 12 22 23 24 R. T. 2. 3. 4. 5. 6	3 44 p 3 45 p 3 45 p 3 47 p 3 48 p 3 50 p 3 52 p 3 52 p 3 52 p 3 52 p 7 20 a 7 21 a 7 23 a 7 26 a 7 27 a 7 26 a 7 27 a 7 30 a 7 30 a 7 40 a 7 45 a 7 55 a 7 45 a 7 55 a 7 45 a 7 55 a 7 45 a 7 55 a 7 45 a 7 45 a 7 55 a 7 45 a 7 45 a 7 55 a 7 45 a 7 55 a 7 45 a 7 55 a 7 45 a 7 55 a	SEVEN MILE RD & PIERSON DR STOKELEGY ST & SMOCK OPPOLLD ST & FRY RD OPPOLLD ST & FRY RD OPPOLLD ST & MAYOFELL ST INFO MAXIMEL ST STOKELEGY ST & MARTYN ST SEVEN MILE RD & NORTHRIDGE DR EARDENE WAY & NORTHRIDGE DR SEVEN MILE RD & CORLINA DR 39 20 20 20 20 20 20 20 20 20 20 20 20 20	10 11 13 14 15 16 17 18 Run. 1 2 3 4 5 6 7 Run. 1 2 3 4 5 6 7 Run. 1 2 3 4 5 6 7 Run. 1 2 3 4 5 6 7 Run. 1 1 2 3 4 5 6 7 8 9 10 11 12 13 14 15 16 17 18 17 18 17 18 17 18 18 19 19 19 19 19 19 19 19 19 19 19 19 19	726 a 727 a 728 a 728 a 730 a 730 a 730 a 730 a 733 a 734 a 736 a NMMO 316 p 317 p 318 p 318 p 318 p 321 p 321 p 321 p 742 a 742 a 744 a 7	16111 PINE VALLEY DR CYTRESS POINT DR & LOG MILL RD CYTRESS POINT DR & LOG MILL RD CYTRESS POINT DR & LOG MILL RD CYTRESS POINT DR & ALGUSTA CT 41114 CYTRESS POINT DR BROADMOOR N & BROADMOOR CR S BROADMOOR N & BROADMOOR CR S ABS23 PrESNIK CR 40730 NORTHVALLE TR FAIRFIELD CT & COACHWOOD CR 40733 NORTHVALLE TR FAIRFIELD CT & COACHWOOD CR 40734 NORTHVALLE TR FAIRFIELD CT & COACHWOOD CR 40735 NORTHVALLE TR FAIRFIELD CT & STONERIDGE DR 43513 STONERIDGE	12 13 Run 1 2 3 4 5 6 7 8 9 10 11 12 3 4 5 6 7 8 9 10 11 12 3 4 5 6 7 8 9 10 11 12 3 4 5 6 7 8 9 10 11 12 3 4 5 6 7 8 9 10 11 12 3 4 5 6 7 8 9 10 11 12 3 4 5 6 7 8 9 10 11 12 3 4 5 6 7 8 9 10 11 12 13 10 11 12 13 10 11 12 10 11 12 13 10 11 12 10 11 12 10 11 12 10 11 12 10 11 12 10 11 12 10 11 12 10 11 12 10 11 12 10 11 12 10 11 12 11 12 10 11 12 13 11 12 11 12 11 12 13 14 11 12 13 11 12 11 12 13 11 12 13 11 12 11 12 11 12 11 12 11 11 12 11 12 11 12 11 12 11 11	744 2 745 2 ERMAN CAME 401 p 402 p 404 p 405 p 405 p 405 p 405 p 412 p 413 p 413 p 414 p 416 p 416 p 417 p 418 p CAME 815 2 817 2 818 2 819 3 820 2 825 2	MURDENTY WAY & MURDENTY CT MURDENTY WAY & MURDENY CT MURDENTY WAY & MURDENY COO CT 49753 PARKSIDE DR ELEMENTARY D4 49643 NINE MILE RD W AVE MARE RD W & DHELSEA LN CASTLEWCOO & INTSIC FOREST 4488 CASTLEWCOO 20172 MYSTIC FOREST 2020 MYSTIC FOREST 4402 COTTSFORD ST 4402 COTTSFORD ST 4402 COTTSFORD ST 4402 COTTSFORD ST 4403 MYNGATE DR 44051 MYNGATE DR 4500 MINE MILE 03 349 ROGERS 40 FARBROOK 750 GRANDVEW SCOTT ST & ORCHARD DR	23456789 Fun. 123456789 Fun. 123456789 Fun. 1234557891011231415678920 mr.	3599 4019 4019 4019 4029 4029 4220 4220 4220 4220 4220 12019 12059 12059 12059 12059 12059 12079 12149 12059 12079 12179 12189 12219 12219 12219 12219 12219 12219 4039 4039 4039 4059 4059 4059 4059 4059 4059 4059 405	22225 VASELOS CT 49005 MINE MILE RD W 2226 RULSDOE CT 920 SOUTT ST 17130 STOKEBOOK DR 17130 STOKEBOOK DR 14424 WHITE PINE CR E 44070 DEEP HOLLOW CR 06 47725 BELLAGIO 20490 WESTVIEW 21081 Equestion 49669 SEVEN MILE 1852 BAYBERRY 18541 HEATHER RIOGE 17919 CRESTBROCK 17477 MYSTIC VALLEY 10 22045 BELLAGIO DR 47500 BELLAGIO CT 47500 BELLAGIO DR 47500 BELLAGIO CT 47500 BELLAGIO DR 47500 BELLAGIO CT 20459 MOYENT PARK DR 20450 MOYENT PARK DR 20450 MOYENT PARK DR 20459 MESTVEW DR 204
1 2 3 4 5 6 7 Run. 1 2 8 7 8 8 8 8 8 8 7 8 8 8 8 8 8 8 8 8 8	320 p 322 p 322 p 322 p 325 p 327 p 328 p 330 p 735 a 735 a 737 a 741 a 741 a 744 a 745 a 747 a 746 a 747 a 746 a 747 a 746 a 747 a 748 a 74	What Price DR & BRAYDON CT What Price DR & BERTRAM DR VOLETIJK & SERTIGAN DR EVRON CT & FULLER DR EVRON CT & SERTRAM OR VOLET LN & BERTRAM DR VOLET LN & BERTRAM DR VOLET LN & BERTRAM DR EVRON CT & FULLER DR ERVISE DR & VOLET LN ERVISE DR & SUDERT DR ELMSMERE DR & SUMMERSIDE LN STANSTEAD RD & ELMSMERE DR ELMSMERE RD & BATTLEFORD LN CHGMIDDEN DR & S DUNSANY RD GRASMERE RD & BATTLEFORD LN CHGMIDDEN DR & S DUNSANY RD GRASMERE RD & BATTLEFORD LN STANSTEAD RD & ELMSMERE DR GLENHTLL DR & ELMSMERE DR GLENHTLL DR & ELMSMERE DR 43 43 44 45550 NINE MILE RD W 45550 NINE MILE RD W 4550 NINE MI	17 18 19 20 21 22 23 4 25 6 7 8 9 10 11 12 13 14 15 16 17 18 19 20 12 22 34 5 6 7 8 9 10 11 12 13 14 15 16 17 18 19 20 12 22 34	3 44 p 3 45 p 3 45 p 3 45 p 3 47 p 3 48 p 3 50 p 3 52 p 3 52 p 3 52 p 3 52 p 7 20 a 7 21 a 7 25 a 7 26 a 7 26 a 7 27 a 7 30 a 7 30 a 7 40 a 7 45 a 3 16 p 7 45 a 3 16 p 3 17 p 3 18 p 3 20 p 3 25 p	SEVEN MILE RD & PIERSON DR STOKELEGY ST & SMOCK OPPOLID ST & FRY RD OPPOLID ST & MAYOFELL ST 1976 MAXMEL ST STOKELEGY ST & WAYOFELL ST 1976 MAXMEL ST STOKELEGY ST & WAYOFELL ST CARDENE WAY & NORTHRIDGE DR CARDENE WAY & NORTHRIDGE DR SEVEN MILE RD & HARBOUR VL DR SEVEN MILE RD & HARBOUR VL DR SEVEN MILE RD & CORTHRILE PL DR ENGT MILE W & NORTHRIDLE PL DR 20000 2000 2000 2000 20000 2000 2000 2000 2000	70 11 12 13 14 15 16 7 8 1 2 3 4 5 6 7 8 9 10 11 12 13 4 5 6 7 8 9 10 11 2 3 4 5 6 7 8 9 10 11 2 3 4 5 6 7 8 9 10 11 2 3 4 5 6 7 8 9 10 11 2 3 4 5 6 7 8 8 9 10 11 2 3 4 5 6 7 8 8 9 10 11 2 3 4 5 6 7 8 8 9 10 11 2 3 4 5 6 7 8 8 9 10 11 2 3 4 5 6 7 8 8 9 10 10 11 2 3 4 5 6 7 8 8 9 10 10 10 10 10 11 12 13 14 15 16 17 18 10 12 10 10 11 12 11 12 11 11 12 11 11 12 11 11 11	7264 7273 7284 7284 7304 7304 7304 7304 7304 7304 7304 730	16111 PINE VALLEY DR CYTRESS POINT DR & LOG MILL RD (TYRESS POINT DR & LOG MILL RD (TYRESS POINT DR & LOG MILL RD CYTRESS POINT DR & LOG MILL RD CYTRESS POINT DR & LOG MILL RD FRAADMOOR N & BROADMOOR CR S BROADMOOR N & BROADMOOR CR S HENDER TO R & MORTHAULE TR ENORTHAULE TR & MEADOW TR 40730 NORTHAULE TR ADVID NORTHAULE TR	12 13 Run 1 2 3 4 5 6 7 8 9 10 11 12 3 4 5 6 7 8 9 10 11 12 3 4 5 6 7 8 9 10 11 12 3 4 5 6 7 8 9 10 11 12 3 4 5 6 7 8 9 10 11 2 3 4 5 6 7 8 9 10 11 2 3 4 5 6 7 8 9 10 11 12 3 4 5 7 8 9 10 11 12 3 4 5 8 8 8 8 9 10 11 12 1 8 9 10 11 2 3 4 8 8 8 8 9 10 11 2 3 4 8 8 8 8 8 9 10 11 2 1 8 8 8 8 8 1 1 1 8 1 1 8 8 8 8 8	744 2 745 2 ERMAN 402 p 404 p 405 p 405 p 405 p 405 p 405 p 405 p 405 p 405 p 412 p 416 p 416 p 416 p 417 p 418 p CAME 815 2 817 2 818 2 822 2 825 2 825 2 827 2 8	MURDENTY WAY & MURDENTY CT MURDENTY WAY & RODGEWOOD CT 49753 PARKSIDE DR ELEMENTARY 04 49643 NINE MILE RO W NINE MILE RO W & DHELSEA UN CASTLEWOOD & MISTIC FOREST 44964 SINNE MILE RO W NINE MILE RO W & DHELSEA UN CASTLEWOOD & MISTIC FOREST 44962 OUTISFORD ST 4002 OUTISFORD ST 4002 OUTISFORD ST 4003 OUTISFORD ST 4015 WYNGATE DR 4030 OUTISFORD ST 4031 OUTISFORD ST 40361 OUTISFORD ST 40361 OUTISFORD ST 40362 OUTISFORD ST 40361 NINE MILE RD W CASTLEWOOD & MISTIC FOREST 40381 COTTSFORD ST 40361 OUTISFORD ST 4037 PUNCH 4051 WYNGATE DR 4051 CFOREST 300 FARBROOK 325 WYNGTE FOREST 300 FARBROOK 325 WYNGTE FOREST 300 FARBROOK 325 WYNGTE FOREST 300 FARBROOK 325	23456789 Fun. 23456789 Fun.	3599 4019 4029 4039 4039 4039 4039 4029 4240 4229 12019 4005 4005 4005 4005 4005 4005 4005 400	22225 VASELOS CT 49005 MNE MILE RD W 2225 HULSDOE CT 2225 HULSDOE CT 2225 HULSDOE CT 2225 HULSDOE CT 16043 STOMEBOOK OR 44224 WHTE PME CR E 44070 DEEP HOLLOW CR 06 47725 BELLAGO 20490 WESTVEW 21081 Equestion 4969 SEVEN MILE 18827 BAYBERRY 18837 BELLAGO DR 1003 SPRINGFIELD CT 1003 SPRINGFIELD DR 1003 SPRINGFIELD DR 1004 SPRINGFIELD DR 1005 SPRINGFIELD DR 1005 SPRINGFIELD DR 1006 SPRINGFIELD DR 1007 SPRINGFIELD DR 1007 SPRINGFIELD DR 1008 SPRINGFIELD DR 1008 SPRINGFIELD DR 1009 SPRINGFIELD CT 10000 SPRINGFIELD CT 1000 SPRINGFIELD CT 10000 SPRINGFIELD CT 1000 SPRINGFIELD CT 1000 SPRING
1 2 3 4 5 6 7 Run. 1 2 8 8 8 8 8 8 8 8 8 8 8 8 8 8 8 8 8 8	320 p 322 p 322 p 322 p 325 p 326 p 327 p 328 p 327 p 328 p 327 p 328 p 330 p R735 a 7.35 a 7.37 a 7.41 a 7.41 a 7.44 a 7.45 a 7.35 a 7.37 a 7.33 a 7.35 a 7.35 a 7.37 a 7.35 a 7.3	What Price DR & BRAYDON CT What Price DR & BERTRAM DR VOLETIJK SERTIGAN DR EVRON CT & FULLER DR EVRON CT & SULETIN IRVINE DR & MOCRATE ST 22200 ANNA MARIA CT OS What Price DR & BERTRAM DR VOLETIN & BERTRAM DR DEVRON CT & FULLER DR IRVINE DR & VOLETIN IRVINE DR & VOLETIN IRVINE DR & WOLETIN IRVINE DR & WOLETIN IRVINE DR & SUMERSIDE IN STANSTEAD RD & ELMSMERE DR ELMSMERE DR & SUMMERSIDE IN STANSTEAD RD & ELMSMERE DR ELMSMERE RD & BATTLEFORD IN CHIGMIDDEN DR & DINSANY RD 49696 Waterstone Este CR 42 43 44 44 45 43 43 43 43 43 43 43 43 43 43	17 18 19 20 1 22 23 4 25 6 7 8 9 10 11 12 13 14 15 16 17 18 19 20 1 22 23 4 5 6 7 8 9 10 11 12 8 1 2 3 4 5 6 7 8 9 10 11 12 8 1 2 3 4 5 6 7 8 9 10	344 p 344 p 345 p 345 p 347 p 348 p 350 p 352 p 352 p 352 p 352 p 352 p 721 a 723 a 725 a 725 a 725 a 725 a 727 a 725 a 725 a 725 a 727 a 725 a 725 a 727 a 728 a 728 a 727 a 728 a 728 a 727 a 728 a 72	SEVEN MILE RD & PIERSON DR STOKELEGY ST & SMOCK OPPOLLD ST & FRY RD OPPOLLD ST & MAYOFELL ST 1976 MAXMEL ST STOKELEGY ST & MARIYN ST SEVEN MILE RD & NORTHRIDGE DR CARDENE WAY & NORTHRIDGE DR SEVEN MILE RD & HARBOUR VL DR SEVEN MILE RD & HARBOUR VL DR SEVEN MILE RD & CORTHRILE PL DR 41649 EGHT MILE W FALLBROCK CT & WOODCREEK BLVD WOODCREEK BLVD & WOODCREEK T SEVEN MILE RD & NORTHRILE PL DR 41649 EGHT MILE W FALLBROCK CT & WOODCREEK BLVD WOODCREEK BLVD & WOODCREEK T WUNDRIDGE DR & WINCSOME DR WUNDRIDGE DR & WINCSOME DR WUNDRIDGE DR & WINCSOME DR WUNDRIDGE DR & WINCSOME DR SEVEN MILE RD & MARDRIGE DR CARDENE ST & MALVIN ST SEVEN MILE RD & NORTHRIDGE DR CARDENE ST & MALVIN ST SEVEN MILE RD & NORTHRIDGE DR CARDENE WAY & MORTHRIDGE DR CARDENE DR & MACKEL ST PARK LIN & RAYBURN DR NGUTERFEELD DR & MACKAISSOND RD WEATHERFEELD DR & MACKAI	10 11 12 13 14 15 16 7 8 9 10 11 12 14 15 16 7 8 9 10 11 12 14 15 16 7 8 9 10 11 12 13 14 15 16 7 8 9 10 11 12 13 14 15 16 17 18 8 12 3 4 5 6 7 8 9 10 11 12 13 14 15 16 17 18 8 8 9 10 12 12 13 14 15 16 17 18 8 12 3 4 5 6 7 8 9 10 11 2 3 4 5 6 7 8 9 10 11 2 3 4 5 6 7 8 9 10 11 2 3 4 5 6 7 8 9 10 11 2 3 4 5 6 7 8 9 10 11 2 3 4 5 6 7 8 9 10 11 12 3 4 5 6 7 8 9 10 11 12 3 4 5 6 7 8 9 10 11 12 3 4 5 6 7 8 9 10 11 12 3 4 5 6 7 8 9 10 11 12 3 4 5 6 7 8 9 10 11 12 3 4 5 6 7 8 9 10 11 12 3 4 5 6 7 8 9 10 11 12 3 11 12 3 4 5 6 7 8 9 10 11 12 3 14 5 16 7 8 9 10 11 12 3 4 5 6 7 8 9 10 11 12 3 4 5 6 7 8 9 10 11 12 3 4 5 6 7 8 9 10 11 12 3 4 5 6 7 8 9 10 11 12 3 4 5 6 7 8 9 10 11 12 3 4 5 6 7 8 9 10 11 12 3 4 5 6 7 8 9 10 11 12 3 4 5 6 7 8 9 10 11 12 3 4 5 6 7 8 9 10 11 12 3 4 5 6 7 8 9 10 11 12 3 4 5 6 7 8 9 10 11 12 3 4 5 6 7 8 9 10 11 12 3 4 5 6 7 8 9 10 11 12 3 1 1 11 11 11 11 11 11 11 11 11 11 11	726 a 727 a 728 a 728 a 728 a 730 a 731 a 742 a 742 a 742 a 742 a 742 a 742 a 742 a 742 a 733 a 742 a 744 a	16111 PARE VALLEY DR CYTRESS POINT DR & LOG MILL RD TYRESS POINT DR & LOG MILL RD CYTRESS POINT DR & LOG MILL RD PROADMOOR N & BROADMOOR CR S BROADMOOR NUT & BROADMOOR CR S BROADMOOR NUT & BROADMOOR CR S BROADMOOR NUT & BROADMOOR CR S BROADMOOR NA & BROADMOOR CR S HILL TR 40701 NORTHVILLE TR 40701 NORTHVILLE TR 40701 NORTHVILLE TR 40703 NORTHVILLE TR 40704 NORTHVILLE TR 40700 NORTHVILLE TR 40705 NORTHVILLE TR 40705 NORTHVILLE TR 40705 NOR A & CONCHWOOD CR 40834 CONCHWOOD CR	12 13 Run 1 2 3 4 5 6 7 8 9 10 11 2 3 4 5 6 7 8 9 10 11 2 3 4 5 6 7 8 9 10 11 2 3 4 5 6 7 8 9 10 11 2 3 4 5 6 7 8 9 10 11 2 3 4 5 6 7 8 9 10 11 2 3 4 5 6 7 8 9 10 11 2 3 4 5 6 7 8 9 10 11 2 3 4 5 6 7 8 9 10 11 2 3 4 5 6 7 8 9 10 11 2 3 4 5 6 7 8 9 10 11 2 3 4 5 6 7 8 9 10 11 2 3 4 5 6 7 8 9 10 11 2 3 4 5 6 7 8 9 10 11 2 3 4 5 6 7 8 9 10 11 2 3 4 5 6 7 8 9 10 11 2 3 4 5 6 7 8 9 10 11 2 3 4 5 6 7 8 9 10 11 12 3 4 5 6 7 8 9 10 11 12 3 4 5 6 7 8 9 10 11 12 13 14 8 9 10 11 12 13 14 8 10 11 12 13 14 12 13 14 12 13 14 12 13 11 2 13 14 12 13 14 12 12 13 11 2 13 11 2 13 11 12 13 14 11 2 13 11 2 11 2	744 2 745 2 ERMAN 400 p 400 p 200 p 1200 p	MURDENTY WAY & MURDENTY CT MURDENTY WAY & RODGEWOOD CT 49753 PARKSIDE DR ELEMENTARY 04 GRASS NINE MILE RD W NINE MILE RD W & CHELSEA UN CASTLEWOOD & MYSTIC FOREST 4488 CASTLEWOOD 23172 MYSTIC FOREST 22220 MYSTIC FOREST 44020 COTTISFORD ST COTTISFORD ST & COTTISFORD CT 44021 WYNGATE DR 4051 WYNGATE DR 4050 WYNGATE DR 4050 WYNGATE DR 4050 WYNGATE DR 4050 WYNGATE DR 4050 WYNGATE DR 4050 WYNGATE DR 4051 WYNGATE DR 4051 WYNGATE DR 4051 WYNGATE DR 4051 WYNGATE DR 4051 WYNGATE DR 4050 WYNGATE DR 4051 WYNGATE DR 4051 WYNGATE DR 4050 WYNGATE DR 4050 WYNGATE DR 4051 WYNGATE DR 4050 WYNGATE	23456789 Fun 23456789 Fun 23456789 Fun 23456789 Fun 23456789 Fun 23456789 Fun 123456789 Fun 12345789 Fun 123578789 Fun 123578789 Fun 123578789 Fun 1235789 Fun 1235	3599 4019 4029 4039 4039 4039 4039 4049 4229 4240 4260 4260 4260 12019 12019 12070 12140 12070 12140 12070 12170 4030 4030 4030 4050	22225 VASELOS CT 49005 MINE MATE PD W 2225 HULSDOE CT 2225 HULSDOE CT 2226 HULSDOE CT 2226 HULSDOE CT 2226 HULSDOE CT 4003 STONÉBROOK OR 44224 WHTE PINE CAR E 44070 DEEP HOLLOW CAR 06 47725 BELLAGO 20490 WESTVIEW 21081 Equestion 49969 SEVEN MILE 18837 BAYBERRY 18837 BELLAGO DR 174750 BELLAGO DR 1003 SPRINGFIELD CT 1003 SPRINGFIELD DR 1003 SPRINGFIELD DR 1004 SPRINGFIELD DR 1005 SPRINGFIELD DR 1007 SPRINGFIELD DR 1008 SPRINGFIELD CT 1000 SPRINGFIELD CT 1000 SPRINGFIELD CR 2005 MULSTYEW DR 2005 MULSTYEW D
1 2 3 4 5 6 7 Run. 1 2 8 8 8 8 8 8 8 8 8 8 8 8 8 8 8 8 8 8	320 p 322 p 322 p 322 p 322 p 325 p 327 p 327 p 328 p 327 p 328 p 327 p 328 p 328 p 329 p 327 p 328 p 329 p 32	What Price DR & BRAYDON CT What Price DR & BERTRAM DR VOLETIJK SERTIGAN DR EVRON CT & FULLER DR IRVINE DR & VOLET LN IRVINE DR & MOCRATE ST 22320 ANNA MARIA CT OS What Prices DR & BRAYDON CT What Prices DR & BLASMERE DR ELMSMERE DR & ELMSMERE DR CH GWODEN DR & & DUNSANY RD GRASMERE RD & BATTLEFORD LN CHIGMODEN DR & B DUNSANY RD GRASMERE RD & BLASMERE DR CH GWODEN DR & B DUNSANY RD GRASMERE RD & BLASMERE DR CH GWODEN DR & B DUNSANY RD GRASMERE RD & BLASMERE DR CH GWODEN DR & B DUNSANY RD GRASMERE RD & BATTLEFORD LN STANSTEAD RD & ELMSMERE DR 43 43 43 43 43 43 43 43 43 43	17 18 19 20 21 22 23 4 25 6 7 8 9 10 11 12 13 14 15 16 17 18 19 20 12 23 4 5 6 7 8 9 10 11 12 8 1 2 3 4 5 6 7 8 9 10 11 12 8 1 2 3 4 5 6 7 8 9 10 11 12 8 1 2	344 p 344 p 345 p 345 p 345 p 345 p 350 p 352 p 352 p 352 p 352 p 352 p 721 a 355 p 721 a 725 a 727 a 725 a 727 a 725 a 727 a 728 a 72	SEVEN MILE RD & PIERSON DR STOKELEGY ST & SMOCK OPPOLLO ST & FRY RD OPPOLLO ST & MAYOFELL ST 19776 MAXMEL ST STOKELEGY ST & MARIYN ST SEVEN MILE RD & NORTHRIDGE DR CARDENE WAY & NORTHRIDGE DR SEVEN MILE RD & HARDOUR VL DR SEVEN MILE RD & CORLINA DR 39 JAKE SHORE LM & GRISWOLD ST GRISWOLD ST & NORTHRIDEE DL RESHORE LM & GRISWOLD ST GRISWOLD ST & NORTHRIDEE DL RESHORE LM & GRISWOLD ST GRISWOLD ST & NORTHRILE PL DR HILE RD & CORTHRILE PL DR HILE RD & MOODOREEK RUD WOODCREEK RUD & MOODOREEK RUD WOODCREEK RUD & MOODOREEK RUD WOODCREEK RUD & MOODOREEK RUD WOODCREEK RUD & MOODOREEK T WINTERGEEN CR & E CORT MILE W EICHT MILE W & SPRING LM DAYTELE DR & CAUBRICGE CT 3922 GOLYNAW DR WINDRIDGE DR & WINDSOME DR WINDRIDGE DR & WINDSOME DR WINDRIDGE DR & MANDRI DGE DR SEVEN MILE RD & MANDRI DGE DR SEVEN WILE RD & NORTHRIDGE DR CARDENE WAY & MORTHRIDGE DR SEVEN WILE RD & MANTE HAVEN DR WEDNERFELD DR & MANDRI ST SEVEN WILE RD & MANTE HAVEN DR WEDNERFELD DR & MANDRI ST SEVEN WILE RD & MANTEL ST PARL IN & RAVELEST PARL IN & RAVELED DR ANGHTSFORD RD & MANTE HAVEN DR WEDNEFFELD DR & MANGHTSFORD RD WEATHERFELD DR & MANGHTSFORD RD WEATHERFELD DR & MANTE HAVEN DR WEATHERFELD DR & MANGHTSFORD RD WEATHERFELD DR & MANGHTSFORD RD WEATHERFELD DR & MANEL ST PARK IN & RAVELED ST PARK IN A RAVELES DR 15894 MORTHAULE RD ADAY CIR & BEXLEY WAY 17005 ANDY CIR 14 14 14 14 14 14 14 14 14 14	101121314151677 Run. 1234567 Run. 1234567 Run. 123456789101121314151617 Run. 1234567891011213145567891011213145567891011213145567891011213145151617 Run.	7264 7273 7284 7284 7304 7304 7304 7304 7304 7304 7304 730	16111 PARE VALLEY DR CYTRESS POINT DR & COG HILL RD CYTRESS POINT DR & COG HILL RD CYTRESS POINT DR & ALGUSTA CT 41114 CYTRESS POINT DR 8000000 RLYD & BROADMOOR CIR S BROADMOOR RLYD & BROADMOOR CIR S 81000000 RLYD & BROADMOOR CIR S 43523 Prestwick CIR 30 0ELTA DR & E MORTHAULE TR F MORTHAULE TR 40701 MORTHAULE TR 40701 MORTHAULE TR 60701 MORTHAULE TR 60700 MORTHAULE TR 60701 MORTHAULE TR 60700 MORTHAULE TR 60701 MORTHAUE TR 60701 MORTHAULE TR 60701 MORTHAUE TR 60701 MORTHAULE TR 60701 MORTHAUNTON FR 60701 M	12 13 Run 1 2 3 4 5 6 7 8 9 10 11 2 3 4 5 6 7 8 9 10 11 2 3 4 5 6 7 8 9 10 11 12 13 4 5 6 7 8 9 10 11 12 3 4 5 6 7 8 9 10 11 12 3 4 5 6 7 8 9 10 11 12 3 4 5 6 7 8 9 10 11 12 13 4 5 6 7 8 9 10 11 12 13 4 5 6 7 8 9 10 11 12 13 4 5 6 7 8 9 10 11 12 12 3 4 5 6 7 8 9 10 11 12 12 3 4 5 6 7 8 9 10 11 12 12 3 4 5 6 7 8 9 10 11 12 12 3 4 5 6 7 8 9 10 11 12 13 14 12 12 13 14 12 12 13 14 12 12 13 14 12 12 13 14 12 12 13 14 12 12 13 12 12 11 12 12 13 11 12 13 14 11 12 13 14 12 12 13 11 12 12 13 14 12 12 13 11 12 13 14 12 12 13 11 12 12 13 14 12 12 13 11 12 12 13 14 12 12 13 11 12 13 14 11 12 13 14 11 12 13 14 11 12 13 14 11 12 13 14 11 12 13 14 11 12 13 14 11 12 13 14 11 12 13 14 11 12 13 14 11 12 13 11 12 13 11 12 13 11 12 13 11 12 13 11 12 13 11 12 13 11 12 13 11 12 13 11 12 13 11 12 1 11 12 13 11 12 13 11 12 13 11 12 13 11 12 13 11 12 13 11 12 11 12 11 12 11 11 12 11 11 12 11 11	744 2 745 2 ERMAN CAME 4001 p 402 p 402 p 402 p 402 p 405 p 405 p 413 p 416 p 416 p 416 p 416 p 416 p 417 p 416 p 416 p 416 p 417 p 418 p CAME 8 15 2 8 20 20 2 8 20 20 20 20 20 20 20 20 20 20 20 20 20	MURDENTY WAY & MURDENTY CT MURDENTY WAY & RODGEWOOD CT 49753 PARKSIDE DR ELEMENTARY 04 6445 MINE MILE RD W NIVE MILE RD W & CHELSEA LN CASTLEWOOD & INFSITC FOREST 4456 CASTLEWOOD 23172 MYSTIC FOREST 22220 MYSTIC FOREST 4402 OUTISFORD ST 4402 OUTISFORD ST 4402 OUTISFORD ST 4402 OUTISFORD ST 44051 WYNGATE DR 45561 MILE RD W CASTLEWOOD 23172 MYSTIC FOREST 44051 WYNGATE DR 45661 MILE MILE RD W CASTLEWOOD & INYSTIC FOREST 43461 COTTISFORD ST 45661 MILE MILE RD W CASTLEWOOD & INYSTIC FOREST 43461 COTTISFORD ST 45661 MILE MILE RD W CASTLEWOOD & INYSTIC FOREST 43461 COTTISFORD ST 4061 WYNGATE DR 45601 MILE MILE RD W CASTLEWOOD & INYSTIC FOREST 43501 COTTISFORD ST 4020 COTTISFORD ST 4020 COTTISFORD ST 4020 COTTISFORD ST 4020 COTTISFORD ST 4021 WYNGATE DR 43501 MYSGATE DR 43501 MILE RD 4051 WYNGATE DR 43501 MILE RD 4051 WYNGATE DR 43501 MILE RD 4350 MILE MILE 13 39 ROGERS 40 FARBROOK 25 ORANDVEW SCOTT ST & ORCHARD DR 39 300 FARBROOK 25 ORCERST 2001 WISTIC FOREST 2001 WIST	·23456789 Fun 23456789 Fun	3599 4019 4029 4039 4039 4039 4049 4029 4026 4220 4226 4226 4226 4226 4226 4226 4226 4226 12079 4039 4059 40	22225 VASELOS CT 49005 MINE MATE RD W 2226 RUSSED CT 920 SCOTT ST 17130 STONEBROOK OR 4003 STONEBROOK OR 44224 MINTE PINE CAR E 44070 DEEP HOLLOW CAR 06 47725 BELLAGIO 20430 MESTVEW 21081 Equestran 49969 SEVEN MILE 18837 AUYERRAY 18837 AUYERRAY 19 22045 BECK RD 47530 BELLAGIO DR 17477 MYSTIC VALLEY 10 22045 BECK RD 47530 BELLAGIO DR 17475 MELLAGIO DR 17475 MELLAGIO DR 17475 MELLAGIO DR 17475 MELLAGIO DR 17475 MELLAGIO DR 11225 BECK RD 11232 BECK RD 11232 BECK RD 12321 BECK RD 12321 BECK RD 12325 AUKEK PARK LEFK RD 12325 AUKEK PA
1 2 3 4 5 6 7 Run. 1 2 8 8 8 7 8 8 8 8 7 8 8 8 8 8 8 8 8 8 8	320 p 322 p 322 p 322 p 325 p 327 p 325 p 327 p 328 p 327 p 328 p 735 a 7.35 a 7.35 a 7.35 a 7.37 a 320 p 7.41 a 320 p 7.41 a 320 p 321 p 7.35 a 320 p 7.37 a 320 p 7.37 a 320 p 7.37 a 320 p 7.37 a 320 p 7.37 a 320 p 7.37 a 3.36 p 7.35 a 3.36 p 7.35 a 3.36 p 7.35 a 3.36 p 3.36 p 3.36 p 3.32 p 7.35 a 3.36 p 3.32 p 7.35 a 3.36 p 3.32 p 7.35 a 3.36 p 7.35 a 3.36 p 3.32 p 7.35 a 3.36 p 3.32 p 7.35 a 3.32 p 7.45 a 3.32 p 7.35 a 3.32 p 7.45 a 3.32 p 7.35 a 3.32 p 7.45 a 7.45 a 7.4	Whate Prices DR & BRAYDON CT Whate Prices DR & BERTRAM DR VCRETID'S BERTRAM DR CONTROLOGY & TELLER DR IFYINE DR & VOLET LN IFYINE DR & MOORGATE ST 22220 ANNA MARIA CT 05 Whate Prices DR & BRAYDON CT Whate Prices DR & BRAYDON CT INFORMATION DR & ELMSMERE DR ELMSWERE RD & BLATLEFORD LN CHIGMIDOEN DR S & DUNSANY RD 49696 Waterstone Este CR 42 43 WATERLAND DR & ELMSMERE DR ELMSWERE RD & BLATLEFORD LN STANSTEAD RD & ELMSMERE DR GLENHILL DR & ELMSMERE DR 43 WATERLAND DR & MILLEIDE DR Park Pace DR & WALLSIDE DR Park Pace DR & MALERD W 45500 NINE MILE RD W & AMBERLUND CT NINE MILE RD W & DARCEY CT NINE MILE RD W & DA	17 18 19 20 12 23 24 25 26 m. 12 3 4 5 6 7 8 9 10 11 12 13 14 15 16 17 18 19 20 12 23 24 m. 1 2 3 4 5 6 7 8 9 10 11 12 m. 1 2 3 4 5 6 7 8 9 10 11 12 m. 1 2 3 4 5 6 7 8 9 10 11 12 m. 1 2 3 4 5 6 7 8 9 10 11 12 m.	344 p 344 p 345 p 345 p 345 p 345 p 345 p 345 p 350 p 352 p 352 p 352 p 352 p 721 a 725 a 726 a 727 a 727 a 728 a 728 a 728 a 728 a 728 a 728 a 728 a 728 a 727 a 728 a 727 a 728 a 729 a 72	SEVEN MILE RD & PIERSON DR STOKELEGY ST & SMOCK OPPOLLO ST & FRY RD OPPOLLO ST & MAYOFELL ST 19776 MAXMEL ST 19776 MAXMEL ST STOKELEGY ST & MARIYN ST SEVEN MILE RD & NORTHRIDGE DR EARDENE WAY & NORTHRIDGE DR SEVEN MILE RD & HARDON VL DR SEVEN MILE RD & CORLINA DD 39 LAKE SHORE LN & GRISWOLD ST GRISWOLD ST & NORTHRILE PL DR EIGHT MILE W & NORTHRILE PL DR EIGHT MILE W & NORTHRILE PL DR EIGHT MILE W & MOORTHRILE PL DR 11498 DERT MILE W FALBROOK CT & WOODCREEK RIVD WOODCREEK BLVD & WOODRIDGE CT WINTERSEEN CR & E EDHT MILE W EIGHT MILE W & SPRING LN DAYTELE DR & CAUBARDOSE CT 39729 GOLYARW DR WINDRIDGE DR & WINDSOME DR WINDRIDGE DR & WINDSOME DR WINDRIDGE DR & MAXDRI DGE DR SEVEN MILE RD & NORTHRIDGE DR CARDENE WAY & MOTHRIDGE DR CARDENE WAY & MOTHRIDGE DR CARDENE WAY & MOTHRIDGE DR CARDENE WAY & MOTHRIDGE DR SEVEN WILE RD & MAXTREIL ST PARL LN & RAVELEND R NYGHTSFORD DR & MAITE MAXEN DR WEATHERFELD DR & ARACHTSFORD RD WEATHERFELD DR & ARACHTSFORD RD WEATHERFELD DR & MAXTEL ST PARL LN & RAVELEND 40 RAVERY GR RESERVOIR & HINES DA 15954 MORTHRILE RD RAVENTSFORD RD & MATTE HAVEN DR WEATHERFELD DR & MAXDRI DR NOCHTSFORD RD & MATTE HAVEN DR WEATHERFELD DR & MAXDREIL ST PARL LN & RAVENDAR DR NOCHTSFORD RD & MATTE HAVEN DR WEATHERFELD DR & MAXDRI DR NOCHTSFORD RD & MATTE HAVEN DR WEATHERFELD DR & MAXENEL ST PARL LN & RAVENDAR DR SCENC MARDOUR DR & CONTRY KNOLL DR ADD CAR DOR SCENC HARBOUR DR SCENC MARDOUR DR & CONTRY KNOL	101112131415167781234567 R12345678910111213141516789101112345678910111213456789101112134567891011121314151617 R1234567	726 a 727 a 728 a 728 a 728 a 730 a 740 a 730 a 730 a 740 a 730 a 740 a 730 a 740 a 730 a 740 a 730 a 740 a 730 a 730 a 740 a 730 a 740 a 730 a 740 a 730 a 740 a 730 a 740 a 730 a 740 a 730 a 740 a 740 a 740 a 740 a 730 a 740 a	16111 PARE VALLEY DR CYTRESS FONT DR & AUGUSTA CT 1647 J-ptot His DR 1647 J-ptot His DR 1647 J-ptot His DR 1647 J-ptot His DR CYTRESS FONT DR & AUGUSTA CT 4114 (CYTRESS FONT DR BROADMOOR N & BROADMOOR CR S BROADMOOR N & BROADMOOR CR S ASSO SO MALE RD DELTA DR & E MORTHAULE TR ENORTHAULE TR A070 MORTHAULE TR ENORTHAULE TR A070 MORTHAULE TR ENORTHAULE TR A070 MORTHAULE TR A070 MORTHAUNCE TA A070 MORTHAUNCE TO A MANOR WOOD DR MANOR WOOD DR & AUMOR WOOD DR A070 MORTHAUNCE TO A MORTHAU A070 MORTHAUNCE TO A MANOR WOOD DR A070 MORTHAUNCE TO A AUGUSTA ROCE RD & RIDGE CT 15130 RUGE RD A1510 RUG	12 13 Run 1 2 3 4 5 6 7 8 9 10 11 12 3 4 5 6 7 8 9 10 11 12 3 4 5 6 7 8 9 10 11 12 3 4 5 6 7 8 9 10 11 12 3 4 5 6 7 8 9 10 11 12 3 4 5 6 7 8 9 10 11 12 13 14 5 6 7 8 9 10 11 12 13 14 5 6 7 8 9 10 11 12 13 14 5 6 7 8 9 10 11 12 13 14 5 6 7 8 9 10 11 12 13 14 5 6 7 8 9 10 11 12 13 14 5 6 7 8 9 10 11 12 13 14 5 6 7 8 9 10 11 12 13 14 5 6 7 8 9 10 11 12 13 14 5 6 7 8 9 10 11 12 13 14 5 6 7 8 9 10 11 12 13 14 8 11 2 3 4 5 6 7 8 9 10 11 12 13 14 8 11 2 3 4 5 6 7 8 9 10 11 12 13 14 8 11 2 3 4 5 6 7 8 9 10 11 12 3 4 5 6 7 8 9 10 11 12 13 14 8 9 10 11 12 13 14 8 11 12 13 10 11 12 13 14 12 13 11 12 1 11 12 13 11 12 13 11 12 13 11 11 11 11 11 11 11 11 11 11 11 11	7442 7453 EFIMAN CAME 401p 402p 404p 405p 405p 405p 405p 405p 412p 413p 416p 415p 415p 416p 417p 418p CAME 8152 8172 8172 8173 8272 8252 8252 8252 8252 8252 8252 8252	MURDENTY WAY & MURDENTY CT MURDENTY WAY & MURDEWOOD CT 49753 PARKSIDE DR ELEMENTARY 04 49643 NINE MILE RD W ANKE MALE RD W 40643 NINE MILE RD W ANKE MALE RD W & DRELSA LN CASTLEWOOD & INTSTIC FOREST 4428 CASTLEWOOD 2172 MYSTIC FOREST 14020 COTTSFORD ST 4402 COTTSFOR	23456789 Fun 23456789 Fun	3599 4019 4019 4019 4019 4029 4029 4029 4020 4220 4220 4220 4220 4220 4220 4220 4220 12019	22225 VASELOS CT 49005 MINE MATE PRO W 2226 RULESDOE CT 920 SCOTT ST 17139 STONEBROOK OR 40070 DEEP HOLLOW CR 06 47725 BELLAGIO 20490 WESTVEW 21081 Equestran 49969 SEVEN MALE 18625 BAVBERRY 1887 ANYEBRY 1887 ANYEBRY 19969 SEVEN MALE 1887 ANYEBRY 1887 ANYEBRY 19969 SEVEN MALE 1887 ANYEBRY 1887 ANYEBRY 1887 ANYEBRY 19969 SEVEN MALE 19969 SEVEN MALE 19969 SEVEN MALE 19969 SEVEN MALE 19969 SEVEN MALE 19969 SEVEN MALE 19969 SEVEN 1001 SPRINGPELO CT 1002 SPRINGPELD CR 1002 SPRINGPELD CR 1003 SPRINGPELD CR 1004 SAVEBRY 1005 SPRINGPELD CR 1005 SPRINGPELD CR 1007 SPRINGPELD CR 1008 SPRINGPELD CR 1008 SPRINGPELD CR 1009 SPRINGPELD CR 1009 SPRINGPELD CR 1000 SPRINGPELD
1 2 3 4 5 6 7 Run. 1 2 8 8 8 7 8 8 8 8 7 8 8 8 8 8 8 8 8 8 8	320 p 322 p 7 7 35 a 320 p 7 7 41 a 320 p 7 7 35 a 320 p 7 7 41 a 320 p 7 7 7	Whate Prices DR & BRAYDON CT Whate Prices DR & BERTRAM DR VOLETI, UK SERTISAN DR EVYDRY CT & FULLER DR EVYDRY FULLER DR & ANTERLAND DR FULLER DR & ANTERLAND DR FULLER DR & ANTERLAND DR EVYDRY FULLER DR & SUDTHAYTOC CT EVYDRY FULLER DR & ANTERLAND DR EVYDRY FULLER DR & SUDTHAYTOC CT EVYDRY FULLER DR & SUDTHAYTOC CT EVYDRYLEST & WHATPHALL ST & 4555 WHATE PRIES DR EVYDRE FULLER DR &	17 18 19 20 12 23 24 25 2 Run. 12 3 4 5 6 7 8 9 10 11 12 13 14 15 16 17 18 19 20 12 23 24 Run. Run. 12 3 4 5 6 7 8 9 10 11 12 Run. Run. 12 3 4 5 6 7 8 9 10 11 12 Run. Run. 12 3 4 5 6 7 8 9 10 11 12 Run.	344 p 344 p 345 p 345 p 345 p 345 p 345 p 350 p 352 p 352 p 352 p 352 p 352 p 352 p 352 p 721 a 723 a 725 a 726 a 726 a 727 a 726 a 727 a 726 a 727 a 727 a 728 a 730 a 728 a 730 a 731 a 740 a 74	SEVEN MILE RD & PIERSON DR STOKELEGY ST & SMOCK OPPOLID ST & MAXWELL ST 19776 MAXWELL ST 19776 MAXWELL ST 19776 MAXWELL ST 19776 MAXWELL ST 2000 CARDENE WAY & NORTHANDGE DR CARDENE WAY & NORTHANDGE DR SEVEN MILE RD & CORLINA DD 39 LAKE SHORE LN & GRISWOLD ST GRISWOLD ST & NORTHANLE PL DR 2000 200	1011213141516778 m.1234567 R.1234567 R.12345678910112131415167 R.123456789101121314151617 R.123456789101121314151617 R.1234567891011213	726 a 727 a 728 a 728 a 728 a 728 a 728 a 730 a	16111 PARE VALLEY DR CYTRESS FONT DR & AUGUSTA CT 1647 J-pipter Histor 1647 J-pipter Histor 1647 J-pipter Histor 1647 J-pipter Histor 1647 J-pipter Histor 1647 J-pipter Histor 1647 J-pipter Histor 174114 (CYTRESS FONT DR 1647 J-pipter Histor 174114 (CYTRESS FONT DR 174114 (CYTRESS FONT CT 17415 RIDGE RD 17415 RIDGE RD 17417 AURSHORE DR 17417 AURSHORE DR 17414 PARCSHORE DR 17417 AURSHORE DR 17414 PARCSHORE DR 17417 AURSHORE	1213 AM Run 1234567891011121314 Run 12345578910111213 Run 12345678910111213145161718 Run 123456789101112131415161718 Run 12345678910111213	7442 7453 ERMAN CAME 4001p 402p 402p 402p 402p 402p 402p 402p 402	MURDENTY WAY & MURDENTY CT MURDENTY WAY & MURDEWOOD CT 49753 PARKSIDE DR CALL STARAGE ALL AND	23456789 Fun 23456789 Fun 123456789 Run 123456789 Run 12345789 Run 1234578789 Run 123457878787878787878787878787878787877877777	359p 401p 414p 402p 402p 402p 402p 402p 402p 402p 402p 402p 402p 402p 402p 1205p 120	22225 VASELOS CT 49005 MINE MATE PD W 2226 RULESDE CT 920 SCOTT ST 17139 STOKEBOOK OR 4007 DEEP HOLLOW CR 06 47725 BELLAGO 20490 WESTVEW 21081 Equestran 49969 SEVEN MALE 18525 AVBERRY 18841 HEATHER RIDGE 17919 CRESTBROOK 17477 MINSTIC VALLEY 10 22045 BECK RD 47530 BELLAGO DR 47530 BELLAGO DR 47530 BELLAGO DR 47530 BELLAGO DR 47530 BELLAGO CT 8ELLAGO CR 47530 BELLAGO CR 4000 ECHT MILE W 20551 AVBURY PARK DR 20516 WESTVEW DR 20516 WESTVEW DR 20516 WESTVEW DR 20530 BELLAGO CR 47530 BELLAGO CR 4754 CR 4755 SEVEN MILE PD 5800 HAMBURY PARK DR 20516 WESTVEW DR 20520 MAYBURY PARK DR 20530 MAYBURY PARK DR 20530 MAYBURY PARK DR 20540 BELLAGO CR 44 47065 SEVEN MILE RD 5810 AVBURY PARK DR 20550 MAYBURY PARK DR 20500 MAYBURY PARK DR 20500 MAYBURY PARK DR 20510 MAYBURY PARK DR 44 47065 SEVEN MILE RD 5800 NAULAGO DR 5800 NAULAGO DR 5800 NAULA
1 2 3 4 5 6 7 Run. 1 2 8 8 8 7 8 8 8 7 8 7 8 8 7 8 8 8 8 8 7 8	320 p 322 p 7 45 a 330 p 7 45 a 320 p 7 45 a 321 p 7 45 a 321 p 7 45 a 321 p 7 45 a 322 p 7 45 a 322 p 7 45 a 320 p 7 7 7 7 7 7 7 7 7 7 7 7 7 7 7 7 7 7 7	What Price DR & BRAYDON CT What Price DR & BERTRAM DR VOLETI, JK & SERTIGAM DR EVRON CT & FULLER DR EVRON CONSOL OF & SUMMERSIDE LN STANSTEAD RO & ELMSMERE DR ELMSMERE RD & BATTLEFORD LN OHGWIDDEN DR S & DUNSANY RD 49596 Waterstone Este CR CLENHILL DR & ELMSMERE DR GLENHILL DR & ELMSMERE DR GLENHILL DR & ELMSMERE DR GLENHILL DR & FULSMERE DR 233 ROBERTS RD 49005 NINE MILE RD W 45200 NINE MILE RD W 4	17 18 19 20 1 22 32 4 25 6 7 8 9 10 11 12 13 14 15 16 17 18 19 20 12 22 32 R.T. 2 3 4 5 6 7 8 9 10 11 12 12 12 12 12 12 12 12 12 12 12 12	344 p 344 p 345 p 345 p 345 p 345 p 347 p 345 p 356 p 356 p 720 a 355 p 044 p 356 p 720 a 355 p 720 a 721 a 725 a 726 a 726 a 726 a 727 a 726 a 727 a 726 a 727 a 726 a 727 a 727 a 726 a 727 a 726 a 727 a 726 a 727 a 727 a 728 a 729 a 72	SEVEN MILE RD & PIERSON DR STOKELEGY ST & SMOCK OPPOLLO ST & FRY RD OPPOLLO ST & MAXOFELL ST 19776 MAXMELL ST 19776 MAXMELL ST STOKELEGY ST & MARIYN ST SEVEN MILE RD & NORTHRIDGE DR CARDENE WAY & NORTHRIDGE DR SEVEN MILE RD & CORLINA DD 39 LAKE SHORE LN & GRISWOLD ST GRISWOLD ST & NORTHRIDE PL DR 11449 EGHT MILE W & NORTHRIDE PL DR 11499 EGHT MILE W & SPRING LN 2720 GOLYGENE RUY & WOODRIDGE CT WINTERGEEN CR & E DGHT MILE W EGHT MILE W & SPRING LN DAYELLE DR & CAMPACCE CT 39728 GOLYGENE RUY & WOODRIDGE CT WINDRIDGE DR & WINDSOME DR WINDRIDGE DR & WINDSOME DR WINDRIDGE DR & MAXOSOME DR WINDRIDGE DR & MAXOSOME DR SEVEN MILE RD & WEADOWSROOK RD MEADOWSROOK RD & HARBERT CT SEVEN MILE RD & WEADOWSROOK RD MEADOWSROOK RD & HARBERT CT SEVEN MILE RD & MAXWELL ST STOKELEGY ST & MAXWELL ST STOKELEGY ST & MAXWELL ST SEVEN MILE RD & MAXOKEL ST SEVEN MILE RD & MAXWELL ST PAR LN & RAVERNA DR NYGHTSKORD RD & MATTERIDGE DR CARDENE WAY & MORTHRIDGE DR CARDENE RA & LANGEN DR NYCHTERFELD DR & KACHTEROR ND WEATHERFELD DR & ANDELEST PAR LN & RAVERNO R MULAGE RUN DR & COUNTRY KNOLL DR ADY CIR & BEXLEY WAY 17026 ANDY CIR 15294 MORTHRYLLE RD SCENC HARBOUR DR & COUNTRY KNOLL DR ADY CIR & SERVEY WAY 17026 ANDY CIR 15725 JAMESTOWY CIR 15725 JAMESTOWY CIR 15725 JAMESTOWY CIR 15725 JAMESTOWY CIR 15725 JAMESTOWY CI	10112131415167781234567 R123456789101121314151617 R123456789101121314151617 R123456789101121314151617 R123456789101121314151617	726 a 727 a 728 a 728 a 728 a 728 a 728 a 728 a 730 a 740 a 730 a 730 a 730 a 730 a 740 a 730 a 730 a 730 a 730 a 730 a 730 a 730 a 730 a 740 a 730 a 740 a	16111 PARE VALLEY DR CYTRESS FONT DR & ACG HEL RD CYTRESS FONT DR & ALGUSTA CT HITA CYTRESS FONT DR & ALGUSTA CT HITA CYTRESS FONT DR & BROADMOOR CR S BROADMOOR N & BROADMOOR CR S BROADMOOR NA & BROADMOOR CR S HITA CR & LOORTHAULE TR HORTHAULE TR & MEACOW TR 4070 NORTHAULE TR E NORTHAULE TR & MEACOW TR 4070 NORTHAULE TR E NORTHAUE T	1213 AM Run 1234567891011121314 Run 12345578910111213 Run 12345678910111213456789101112131415161718 Run 123456789101112131415161718 Run 123456	744 2 745 2 CAME 4000 p 4000 p 4000 p 4000 p 4000 p 4000 p 4000 p 4000 p 4100 p 4200 p	MURDENTY WAY & MURDENTY CT MURDENTY WAY & MURDERVOOD CT 49753 PARKSIDE DR ELEMENTARY 04 49643 NINE MILE RD W ANE MARE RD W & DRELSA LN CASTLEWOOD & INTSTIC FOREST 4488 CASTLEWOOD 20172 MISTIC FOREST 14020 COTTESFORD ST 44020 COTTESFORD ST 44021 WYNGATE DR 44051 WYNGATE DR 4501 COTTESFORD ST 4020 MINE MILE 403 404 ROGERS 500 FARBROOK 520 GRANDARE DR 43501 COTTESFORD ST 4020 NINE MILE 405 404 ANDER DR 4051 WYNGATE DR 4051 WYNGATE DR 4051 WYNGATE DR 4051 WYNGATE DR 4051 COTTESFORD ST 4020 NINE MILE 403 404 ROGERS 500 FARBROOK 520 GRANDARE DR 4051 WYNGATE DR 4051 WYN	23456789 Fun 23456789 Fun 123456789 Fun 12345789 Fun 123457889 Fun 1235789 Fun 1235789 Fun 12	$\begin{array}{l} 359p\\ 3401p\\ 414p\\ 422p\\ 402p\\ 402p$	22225 VASELOS CT 49005 MINE MATE RD W 2226 RULSDOE CT 920 SCOTT ST 171305 STOKEBOOK OR 4043 STOKEBOOK OR 4043 STOKEBOOK OR 40421 WHITE PINE CR E 44070 DEEP HOLLOW CR 06 47725 BELLAGO 20490 WESTVEW 21081 Equestran 49969 SEVEN MALE 18525 BAVBERRY 18841 HEATHER RIDGE 17319 CRESTBROOK 17477 MYSTIC VALLEY 10 22045 BECK RD 47530 BELLAGO DR RUGENEZ DR & RAVELLO CT 4003 SRAVELLO CT 47530 BELLAGO DR 47590 BELLAGO DR 44 47065 SEVEN MILE RD 44 47065 SEVEN MILE RD 5900 MAYBURY PARK DR 20120 WESTVEW DR 41 47065 SEVEN MILE RD 44 47065 SEVEN MILE RD 4500 REACHT RD 4
1234567 Run. 1234567 Run. 1234567 Run. 1234567 Run. 12345678 Run. 1234567891011 Run. 1234567891011 Run. 1234567891011 Run. 1234567891011 Run.	320 p 322 p 322 p 322 p 322 p 322 p 322 p 322 p 322 p 322 p 323 p 7 35 a 7 35 a 320 p 7 35 a 7 35 a 320 p 7 35 a 320 p 7 35 a 320 p 321 p 322 p 7 35 a 320 p 7 35 a 320 p 7 35 a 320 p 7 35 a 320 p 321 p 322 p 322 p 7 35 a 320 p 322 p 322 p 7 35 a 320 p 7 41 a 320 p 7 41 a 320 p 7 41 a 320 p 7 44 a 330 p 7 44 a 330 c 7 45 a 330 c 7 44 a 330 c 7 44 a 330 c 7 44 a 330 c 7 7 45 a 330 c 7 7 7 7 7 7 7 7 7 7 7 7 7 7 7 7 7 7 7	What Price DR & BRAYDON CT What Proc DR & BERTRAM DR VOLETI, 2013, SERTIGAM DR EVRON CT & FULLER DR EVRON CH & A SUMMERSIDE LN STANSTEAD RO & ELMSMERE DR ELMSMERE PR & SUMMERSIDE LN STANSTEAD RO & ELMSMERE DR GRASMERE RO & BATTLEFORD LN CHIGMIDOEN DR S & DUNSAWY RD 49596 Waterstone Este CR 42 43 44 45 45 44 45 45 45 45 45 45	17181922122224256 Rt 2 3 4 5 6 7 8 9 10 11 12 13 14 15 16 17 18 19 20 122 23 4 5 6 7 8 9 10 11 12 Rt 1 2 3 4 5 6 7 8 9 10 11 12 Rt 1 2 3 4 5 6 7 8 9 10 11 12 Rt 1 2 3 4 5 6 7 8 9 10 11 Rt 1 2 3 4 5 6 7 8 9 10 11 12 Rt 1 2 3 4 5 6 7 8 9 10 11 Rt 1 2 3 4 5 6 7 8 9 10 11 Rt 1 2 3 4 5 6 7 8 9 10 11 Rt 1 2 3 4 5 6 7 8 9 10 11 12 13 4 5 6 7 8 9 10 11 12 Rt 1 2 3 4 5 6 7 8 9 10 11 12 Rt 1 2 3 4 5 6 7 8 9 10 11 12 Rt 1 2 3 4 5 6 7 8 9 10 11 12 Rt 1 2 3 4 5 6 7 8 9 10 11 12 Rt 1 2 3 4 5 6 7 8 9 10 11 12 Rt 1 2 3 4 5 6 7 8 9 10 11 12 Rt 1 2 3 4 5 6 7 8 9 10 11 12 Rt 1 2 3 4 5 6 7 8 9 10 11 12 Rt 1 2 3 4 5 6 7 8 9 10 11 12 Rt 1 2 3 4 5 6 7 8 9 10 11 12 Rt 1 2 3 4 5 6 7 8 9 10 11 12 Rt 1 2 3 4 5 6 7 8 9 10 11 12 Rt 1 2 3 4 5 6 7 8 9 10 11 12 Rt 1 2 3 4 5 6 7	344 p 345 p 345 p 345 p 345 p 347 p 345 p 347 p 345 p 350 p 352 p 352 p 352 p 720 a 721 a 725 a 726 a 727 a 726 a 726 a 727 a 733 a 740 a 745 a 74	SEVEN MILE RD & PIERSON DR STOKELEGY ST & SMOCK OPPOLLO ST & MAXOFELL ST 19776 MAXMELL ST 19776 MAXMELL ST 19776 MAXMELL ST 19776 MAXMELL ST 2000 ST & NORTHANDOE DR CARDENE WAY & NORTHANDOE DR SEVEN MILE RD & CORLINA DD 39 LAKE SHORE LN & GRISWOLD ST GRISWOLD ST & NORTHANLE PL DR 2001 ST & NORTHANLE PL DR 2001 ST & NORTHANLE PL DR 2001 MILE W & NORTHANLE PL DR 2002 ST & NORTHANLE PL DR 2003 ST & NORTHANLE PL DR 2004 ST & NORTHANDE DR 2005 ST & NORTHANDE DR 2005 ST & NORTHANDE DR 2005 ST & NORTHANDE DR 2006 ST & STANG LN DAVELLE DR & CHARAGOR VC 2004 ST & STANG LN 2004 ST & STANG LN 2004 ST & NORTHANDOE DR 2004 ST & NORTHANDOE DR 2004 ST & NORTHANDOE DR 2004 ST & NORTHANDOE DR 2005 ST & MAXWELL ST 2004 ST & MAXWELL ST 2004 ST & MAXWELL ST 2004 ST & SANGAL VL DR 2004 ST & NORTHANDOE DR 2005 ST MALE RD & NORTHANDOE DR 2004 ST STOKELEGY ST & MAXWELL ST 2004 ST & SANGAL VL DR 2004 ST STOKELEGY ST & MAXWELL ST 2004 ST ST MALE RD & NORTHANDOE DR 2004 ST STOKELEGY ST & MAXWELL ST 2004 ST ST ST A MAXIVEL ST 2004 ST ST ST ST ST 2004 ST ST ST 2005 ST ST ST ST 2005 ST ST ST ST ST S	10111111111111111111111111111111111111	726 a 727 a 728 a 728 a 728 a 728 a 728 a 730 a 730 a 316 p 316 p 317 p 318 p 318 p 318 p 321 p 3318 p 321 p 742 a 332 p 322 p 323 p	16111 PAIL VALLEY DR CYPRESS POINT DR & COG MILL RD CYPRESS POINT DR & ALGUSTA CT 4111 CYPRESS POINT DR & ALGUSTA CT 41113 CYPRESS POINT DR & ALGUSTA CT 41113 CYPRESS POINT DR & ALGUSTA CT 41113 CYPRESS POINT DR BROADMOOR BLYD & BROADMOOR CR S BROADMOOR BLYD & BROADMOOR CR S BROADMOOR BLYD & BROADMOOR CR S 82523 Preshwak CR 30 0ELTA DR & E MORTHAULE TR ENORTHAULE TR & MEADOW TR 40701 MORTHAULE TR 40701 MORTHAULE TR 60701 MORTHAUE TR 60701 MO	1213 AM Run 1 2 3 4 5 6 7 8 9 10 11 12 3 4 5	7442 7453 ERMAN CAME 4017 p 4026 p 2000 p 20	MURENTY WAY & MURENTY CT MURENTY WAY & MURENTY CT MURENTY WAY & MURENCO CT 49753 PARKSIDE DR CLEAR ALL ALL ALL ELEMENTARY 04 49643 NINE MILE RO W NNE MURE RO W & DIRELSA LN CASTLEWOOD & INTSTIC FOREST 4488 CASTLEWOOD 20172 MISTIC FOREST 2020 MISTIC FOREST 4402 COTTISFORD ST 4402 COTTISFORD ST 4402 COTTISFORD ST 4402 COTTISFORD ST 4402 COTTISFORD ST 4402 COTTISFORD ST 4402 COTTISFORD ST 4403 INTSTIC FOREST 4405 INTSTIC FOREST 4405 INTSTIC FOREST 4406 COTTISFORD ST 4406 COTTISFORD ST 4407 COTTISFORD ST 4408 CASTLEWOOD 2172 MISTIC FOREST 2220 MISTIC FOREST 2277 MISTIC FOREST 2277 MISTIC FOREST 44051 WYIGATE DR 4501 COTTISFORD ST 4020 MINE MILE 39 99 FARBROOK 20 GRANDVEW SCOTT ST & ORCHARD DR 99 90 FARBROOK 22 SO MISTIC FOREST 2306 MINE MILE 19 619 RANDOLPH ST 10 ROGERS ST 22 FARBROOK ST 60 FARBROOK ST 60 FARBROOK ST 60 FARBROOK ST 60 FARBROOK ST 51 CATT FO 2205 WING ST & FRST ST 2246 MISTIC FOREST 2206 MINE MILE 19 619 RANDOLPH ST 10 ROGERS ST 52 FARBROOK ST 60 FARBROOK ST	23456789 Fun 23456789 Fun 23456	359 9 401 9 401 9 401 9 402 402 402 402 9 402 402 402 402 402 402 402 9 1207 9 1207 9 1207 9 1207 9 1207 9 1207 9 1207 9 1207 9 1207 9 1207 9 1207 9 1207 9 1217 1218 9 1207 9 1217 1218 9 1207 9 1207 9 1217 1218 9 1207 9 1217 1218 9 1207 9 1217 1218 9 1207 9 1217 1218 9 1207 9 1217 1218 9 1207 9 1217 1218 9 1207 9 1217 1218 9 1207 9 1217 1218 9 1217 1218 9 1207 9 1217 1218 9 1217 1218 9 1217 1218 9 1217 1218 9 1217 1218 9 1217 1218 9 1217 1218 9 1217 1218 9 1217 1218 9 1217 1218 9 1217 1218 9 1217 1218 9 1217 1218 9 1217 1218 9 1217 1218 9 1217 1218 9 1217 1218 1217 9 1217 1218 1217 1218 1217 1218 1217 1218 1217 1217 1218 1217 1218 1217 1218 1217 1218 1217 1218 1217 1217 1218 1217 1217 1217 1218 1217	2222 VASELOS CT 49005 MINE MILE RD W 2226 RULSDE CT 920 SOUTT ST 1719 05 STOKEBAODK OR 4424 WHITE PINE CR E 44070 DEEP HOLLOW CR 06 47725 BELLAGO 20490 WESTVEW 21081 Equestran 49669 SEVEN MILE 18525 BAYBERRY 18637 ANYERRY 18637 ANYERRY 18637 ANYERRY 18637 ANYERRY 18641 HEATHER RIDGE 17919 CRESTBROOK 171477 MYSTIC VALLEY 10 22045 BECK RD 47530 BELLAGO DR RUGENCE DR & AVELLO CT 40035 RAVELLO CT 47530 BELLAGO DR 1003 SPRINERY DR 21525 BECK RD 47500 BELLAGO CT 47500 BELAGO CT 47500 BELLAGO CT 47500 BELAGO CT 47
1234567 Run. 1234567 Run. 1234567 Run. 1234567 Run. 1234567 Run. 1234567 Run. 1234567891011 Run. 1234567891011 Run. 1234567891011 Run. 1234567891011 Run.	320 p 322 p	Whate Prices DR & BRAYDON CT Whate Prices DR & BERTRAM DR VOLET JUX SERTISAN DR EVRON CT & FULLER DR EVRON CT & SUBJECT ST 2220 ANNA MARIA CT 42 42 43 44 45 45 42 43 44 45 44 45 45 45 45 45 45 45	17181922122224256 Rt 2 3 4 5 6 7 8 9 10 11 12 13 14 15 16 17 18 19 20 12 22 22 Rt T 2 3 4 5 6 7 8 9 10 11 12 Rt 2 3 4 5 6 7 8 9 10 11 12 Rt 2 3 4 5 6 7 8 9 10 11 12 Rt 2 3 4 5 6 7 8 9 10 11 Rt 2 3	344 p 344 p 345 p 345 p 345 p 346 p 350 p 352 p 352 p 352 p 352 p 721 a 723 a 723 a 723 a 723 a 725 a 726 a 727 a 728 a 728 a 729 a 72	SEVEN MILE RD & PERSON DR STOKELEGY ST & SMOCK OPPOLLO ST & FRY RD OPPOLLO ST & MAXOFELL ST STOKELEGY ST & MAXAFEL ST STOKELEGY ST & MARAYN ST SEVEN MILE RD & MORTHRIDGE DR CARDENE WAY & NORTHRIDGE DR SEVEN MILE RD & MORTHRIDGE DR SEVEN MILE RD & CORTHRIDGE DR CARDENE WAY & NORTHRIDGE DR SEVEN MILE RD & CORTHRIDE PL DR 41469 EGYT MILE W & MORTHRIDE CT WINDRIDGE DR & WINCSOME DR WINDRIDGE DR & WINCSOME DR WINDRIDGE DR & WINCSOME DR SEVEN MILE RD & MAXOR DGE DR SEVEN MILE RD & MAXOR DGE DR SEVEN MILE RD & MORTHRIDGE DR CARDENBROK RD & HARBERT CT SEVEN MILE RD & MORTHRIDGE DR CARDENBROK RD & MARBERT CT SEVEN MILE RD & MORTHRIDGE DR CARDENBROK RD & MARBERT CT SEVEN MILE RD & MORTHRIDGE DR CARDENBROK RD & MORTHRIDGE DR CARDENE WAY & MORTHRIDGE DR CARDENE WAY & MORTHRIDGE DR CARDENE WAY & MORTHRIDGE DR CARDENE WAY & MORTHRIDGE DR CARDENE RD & MORTHRIDGE DR CARDENE RT & MAXIFUL ST STOMELEGY ST & MAXIFUL ST STOMELEGY ST & MAXIFUL ST STOMELEGY DA & MARBERT VIN ST SEVEN WILE RD & NORTHRIDGE DR CARDENE WAY & MORTHRIDGE DR CARDENE WAY & MORTHRIDGE DR CARDENE WAY & MORTHRIDGE DR CARDENE RD & MORTHRIDGE DR CARDENE RT & MAXIFUL ST PARK LN & RAYBURN DR NIGHTSFORD RD & MHITE HAVEN DR WEATHERFELD DR & XAGIFSFORD RD WEATHERFELD DR & XAGIFSFORD RD WEATHERFELD DR & XAGIFSFORD RD WEATHERFELD DR & SCHNET KNOLL DR ADDY CIR & BEDLEY WAY 17006 ADDY CR 15855 MORTHA'LLE RD RAYBURN DR & MANTEL HAVEN DR WEATHERFELD DR & SCHNET KNOLL DR ADDY CIR & ARPLEBY LN 17026 ADDY CR 15855 MORTHA'LLE RD SCENC HARBOUR DR & CONTRY KNOLL DR ADDY CIR & ARPLEBY LN 1705 ADDY CR 15855 MORTHA'LLE RD SCENC HARBOUR DR & CONTRY KNOLL DR ADDY CIR & SCENC LN SCENC HARBOUR DR & CONTRY KNOLL DR ADDY CR & DENES DR 1 ERIGHTN 15945 SCENC HARBOUR DR & CONTRY KNOLL DR ADDY CIR & SCENC LN SCENC HARBOUR DR & R.PPLING LN SCENC HARBOUR DR & SCENC LN SCENC HARBOUR DR & R.PPLING LN SCENC HARBOUR DR & S	101121314151677 R1234567 R1234567 89101121314151617 R123456789101121314151617 R123456789101121314151617 R123456789101121314151617 R12345	7263 3 7263 3 7263 3 7263 3 7263 3 7263 3 7263 3 7263 3 7263 3 7273 3 316 p 316 p 317 p 318 p 321 p 321 p 322 p 323 p 322 p 323 p 32	16111 PAIE VALLEY DR CYTRESS FONT DR & COG MIL RD CYTRESS FONT DR & ALGUSTA CT 4111 CYTRESS FONT DR & ALGUSTA CT 4111 CYTRESS FONT DR BROADMOOR N & BROADMOOR CR S BROADMOOR N & BROADMOOR CR S ASS23 PrESNVCK CR 30 00100 00110 0011041LE TR 40701 MORTHVILLE TR 40701 MORTHVILLE TR 40701 MORTHVILLE TR 40701 MORTHVILLE TR 40701 MORTHVILLE TR 40703 MORTHVILLE TR 40704 MODO CR 40834 CONCHWOOD CR MASOR WOOD DR & CLARMONT CR E CLARMONT CR W & STONERIDGE CT 15127 PARCSHORE DR MISSION POANTE & MANOR WOOD DR MASOR WOOD DR & CLARMONT CR E 4225 BINGHAMPTON DR 4255 MORENDE DR 42505 BINGHAMPTON DR 4252 BINGHAMPTON DR 4250 BINGHAMPTON DR 4250 BINGHAMPTON DR 4250 BINGHAMPTON DR 4251 BINGHAMPTON DR 4251 BINGHAMPTON DR 4252 BINGHAMPTON DR 4252 BINGHAMPTON DR 4252 BINGHAMPTON DR 4255 BINGHAMPTON DR 43570 BINGHAMPTON DR 43571 DURING CR B ANDOR WOOD DR 1000000000000000000000000000000000000	1213 AM Run 1234567891011121314 Run 1234567891011121345678910111213456789101112131415161718 Run 123456789101112131415161718 Run 1234567891011	7442 7453 ERMAN AUXP 405p 405p 405p 405p 405p 405p 405p 405p	MURENTY WAY & MURENTY CT MURENTY WAY & MURENTY CT MURENTY WAY & MURENCOO CT 49753 PARKSIDE DR ELEMENTARY 04 GRASS NINE MULE RD W NINE MULE RD W & CHELSEA LN CASTLEWOOD & MISTIC FOREST 4486 CASTLEWOOD 23172 MISTIC FOREST 22220 MISTIC FOREST 44020 COTTISFORD ST 44020 COTTISFORD ST 44020 COTTISFORD ST 44020 COTTISFORD ST 44021 MYNGATE DR 44051 WYNGATE DR 4051 WYN	23456789 Fun 23456789 Fun 23456	$\begin{array}{l} 359p\\ 359p\\ 401p\\ 414p\\ 422p\\ 400p\\ 400p\\$	22225 VASELOS CT 49005 MINE MILE RD W 2226 RULESDE CT 920 SOUTT ST 17190 STOKEBROOK OR 4424 WHITE PINE CR E 44070 DEEP HOLLOW CR 06 47725 BELLAGIO 20490 WESTVEW 21081 Equestion 49665 SEVEN MILE 1857 DAYBERRY 18587 DAYBERRY 18597 DECHT MILE W 20055 MAYBURY PARK DR 20150 MAYBURY PARK DR 20120 WESTVEW DR 20120 WESTVEW DR 20120 WESTVEW DR 20120 WESTVEW DR 20150 MAYBURY PARK DR 20120 WESTVEW DR 20120 WESTVEW DR

Thursday, August 28, 2008-NORTHVILLE RECORD 18A

						л	rursday, August 28,	2008-NORTHVILLE RECORD 18
17 826 8 FERMANACH 18 827 8 45001 SEVEN 19 828 8 607 FARSHO 20 8.31 8 CLEMENT RD 21 832 8 CLEMENT RD 22 832 8 CLEMENT RD	ERRY DR 1 3.54 g DT 2 3.55 p GH DR 3 3.57 p GH DR 3 3.57 p RD & DONEGAL CT 5 3.58 p MULE RD 6 3.59 p X ST 7 4.00 p X ST 8 4.01 p A NORTON CT 8 4.01 p & NURSET ST 10 4.03 p	4 YELLOWSTONE DR & FREESTONE OR 16688 YELLOWSTONE DR WOOZE OREEL DR & BROOK TROUT UN JOHISON CREEK DR & BROOK TROUT UN JOHISON CREEK DR & BLACK RIVER DR JOHISON CREEK DR & BLACK RIVER DR JOHISON CREEK DR & BLACK RIVER DR 49123 FREESTONE DR WINDward LAKE & FREESTONE DR	Rur: WSSD 1 356p 2 357p 3 354p 4 359p 5 400p 6 400p 6 400p	03 ORCHARD RIGGE RD & WHITE PANE CR E LARCHARDO DR & WHITE PANE CR R LARCHARDO DR & WHITE PANE CR W STONEBROOK DR & WHITE PANE CR W 4459 WHITE PANE CR W 18020 STONEBROOK DR NINGS ELEMENTARY	13 4.07 p Rurc LSSP 1 8.13a 2 8.14a 3 8.15a 4 8.15a 5 8.17a 6 8.18a 7 8.19a 8 8.20a	16730 HIGHLAND UN 29 KIGSED SIX MILE RD HIGHLAND UN & BPOOKLANE BLVD 16955 BROOKLANE BLVD KUTSE WABEEK UN BROOKLANE BLVD & WABEEK UN 16445 BROOKLANE BLVD 16355 HIGHLAND UN	5 \$16a 6 \$16a 7 \$17a 8 \$18a 9 \$18a 10 \$19a 11 \$21a 12 \$22a 13 \$24a 14 \$25a 15 \$25a	44452 MIDWAY DR 44510 ROUNDVIEW DR 45108 ROUNDVIEW DR 45329 ROUNDVIEW DR 45331 ROUNDVIEW DR 45331 ROUNDVIEW DR White Pres DR & BRAYDON CT 25640 ROMOOR DR 46235 White Pres DR 47275 White Pres DR 47275 White Pres DR 46382 THORNTON CR DR
24 8.34 a 19300 CLEME 25 8.35 a 46270 SEVEN	MILE RD 13 407 p	Oxford CT & Sherwood LN 16565 Sherwood LN 16368 Sherwood LN	Run: AASSA 1 12:05 p	38 41557 FALLBROOK	9 822 a 10 823 a 11 824 a	16680 BROOKLANE BLVD 16850 BROOKLANE BLVD 44102 GREENVYEW LN	WINDUFOT	
26 8 35 a 20220 BECK Run: PMOR 42	14 408 p 15 4 10 p 16 4 11 p	16594 Sherwood LN 16979 Horseshoe Dr Horseshoe Dr & Victoria Ct	2 1211 p 3 1215 p 4 1218 p	39449 WINDSOME FRY RD & OPPOLLO ST HARBOUR VL DR & SEVEN MILE RD	12 825 a 13 826 a	44210 GREENVIEW LN 16793 HIGHLAND LN	Run GGWIP	SC ELEMENTARY
7 406 p MAIN ST W & 8 407 p 47000 MAIN ST W & 9 4.11 p 78605 RUGGE 10 4.12 p 43499 Waters 11 4.13 p 49782 Waters 12 4.16 p 49770 SEVEN 13 4.17 p 5054 JOUNT 14 4.18 p 19349 MAYB	W Run. B1R05 W 1 £17a W 1 £17a WW 2 £19a WOODHILL RD 3 £20a WESTHRL ST 4 822a IT W 5 822a IT W 5 822a IT W 5 822a IT W 5 822a IN CT 6 823a Ione Este CIR 7 825a Ione Este CIR 7 827a MALE RD 9 828a INI CT 10 829a RY LN 11 830a	16115 BECK RD 48 16115 BECK RD 16579 HORSESHOE DR HORSESHOE DR & VCTORIA CT 16565 SHERWOOD LN 16564 SHERWOOD LN 16564 SHERWOOD LN 47822 OXFORD CT WWDward LAKE & FREESTONE DR 49123 FREESTONE DR FREESTONE DR & JOHNSON CREEK DR JOHNSON DREEK DR & JUHNSON CREEK DR JOHNSON DREEK DR & RUNNING TROUT LN	5 1221 p Run. DOSSP 1 1141 a 2 1142 a 3 1147 a 4 1148 a 5 1150 a 6 1154 a 7 1202 p 8 1205 p 9 7206 p 10 1208 p 11 1208 p	317 YERKES 43 41481 STONECHOFT WOODCREEK BLYD & WOODRIDGE ET 19829 WINDRIDGE 39467 NORTHWIND SEVEN MALE RD & PERSON DR 18955 INKSBROOK 44350 INSFLAND 44414 WHITE PINE 44354 WHITE PINE 4454 WHITE PINE 4454 WHITE PINE	Runc OCTCA 1 12:01 p	C3 ORCHARD RIDGE RD & WHITE PARE CIR E LARCHWOOD DR & WHITE PARE CIR E LARCHWOOD DR & WHITE PARE CIR W HARGS WHITE PARE CIR W 10020 STOMEBROOK DR STOMEBROOK DR & WHITE PARE CIR W CREEK ELEMENTARY C5 47400 CHELTENHAM	3 11424 4 11433 5 11453 6 11513 7 11583 8 11593 9 1203p 10 1207p 11 1213p 12 1215p 13 1217p	4003 CYPRESS POINT 45018 DAK FOREST 15780 CRYSTAL DOWNS 16212 CRYSTAL DOWNS 18212 CRYSTAL DOWNS 18190 CASCADE 18005 CASCADE 18005 FRANGLIN 40570 NORTHALLE 40513 COACHWOOD BOLLEY WAY & Abby CR
15 4.19 p 49937 SEVEN 16 4.20 p 50255 SEVEN 17 4.21 p 9165 NA/PER 19 4.23 p 9667 MA/PER 20 4.27 p 9666 CHU88 Run. PMOR 42 1 8.12 a 726 MA/N ST 2 8.13 a 810 MA/N ST 3 8.14 a 870 MA/N ST	MULE 13 832.a RD 14 832.a RD 15 834.a RD 16 835.a RD 17 836.a RD 77 836.a Run. ORIGO W 1 359.p W 2 400.p	RUMMING TROUT UN & BLACK RIVER DR JOHNSON CREEK DR & BLACK RIVER DR JOHNSON CREEK DR & ROUND & John WICKER CREEL DR & BROOK TROUT UN 16683 YELLOWSTONE DR YELLOWSTONE DR & FREESTONE DR 25 17747 PARISHORE DR 17843 PARISHORE DR 17841 Devonsture	12 1211 p 13 1212 p 14 1213 p 15 1214 p 16 1219 p Run: EESSA 1 1207 p 2 1209 p 3 1212 p 4 1213 p	41190 DEEP HOLLOW 44126 DEEP HOLLOW 44070 DEEP HOLLOW 4303 DEEP HOLLOW 4303 YERKES 25 17300 OAK HILL 4409 WHITE PINE 16557 HIGHLAND 16557 HIGHLAND	2 12:02 p 3 12:03 p 4 12:05 p 5 12:06 p 6 12:08 p 7 12:11 p 8 12:13 p 9 12:14 p 10 12:15 p 11 12:23 p 12 12 1 p	47650 AGEROEEN 47647 CHELTENHAM 47655 BECKENHAM KENSINGTON & BRITTANY CT 48820 NIKE MIRE 22259 PROBERTS 22271 FULLSIOE 22275 WATERLAND 22255 WATERLAND 22255 WATERLAND 21961 GARFIELD 49741 DEER RUN	Run: H+MM 1 1158 a 2 1200 p 3 1202 p 4 1205 p 5 1207 p 5 12107 p 6 1210 p 7 1213 p 8 1219 p 9 1220 p 10 1223 p	12 1684 Abby 17961 MORTHYILLE 18085 MAPLE HILL BRADNER & LEYPAD CT 17309 HIDDEN LAKE 18073 CASCADE HINES DR & RESERVOR 4011 CYPRESS POINT 15937 Jupker Hills 44942 OKK FOREST
6 8.16 a MAIN ST W 8 7 8.17 a 47000 MAA: 8 8-22 a 18605 RIOGE 9 8.23 a 49499 Waters 10 8.23 a 49752 Waters 11 826 a 49770 SEVEN 12 8.27 a MAPBERY LU 13 8.28 a 50255 SEVEN 14 8.30 a 9165 MAPER 15 8-31 a 9550 MAPER 16 8.32 a 997 MAPER 17 8.35 a 9666 CHUE8	TW 4 409 p WOOCHLLRD 5 410 p WESTHULST 6 412 p STW 7 412 p CT 8 413 p Done Esta CIR 9 414 p MULE RO 11 415 p MULE RO 12 416 p RO 14 418 p RO 14 418 p RO 16 420 p RO 16 420 p	18957 STONEWATER BLYD CLOYER HILL CT & CLARMONT CIR W 18465 STONERIOGE CT 18218 CLARMONT CIR E CLARMONT CIR E CLARMONT CIR B FIDDLERS DOVE & CLARMONT CIR E FOUR SEASONS BLYD & HEATHER CIR 18605 WARBLE HEAD DR 18009 WARBLE HEAD DR 45009 WARBLE HEAD DR 9 FEINISLAL WAY & MISSION POINTE 4131 WARDR WOOD DR NEWCASTLE CT & MANOR WOOD DR	5 12:13 p 6 12:14 p 7 12:16 p 8 12:17 p 9 12:19 p 10 12:21 p 11 12:22 p 12 12:23 p Runc ISSP 1 8:15 a 2 8:17 a 3 8:17 a 4 8:18 a	C3855 WABEEK WABEEK CT & WABEEK LN 168279 BROOKLANE 168279 BROOKLANE 168279 BROOKLANE 168279 BROOKLANE 44027 DEEP HOLLOW 44223 DEEP HOLLOW 44252 DEEP HOLLOW 33 WHITE PINE CT & WHITE PINE CR E SPRING HALL DR & SPRING HALL CT WHITE PINE CT & WHITE PINE CR E	Rurc HTCAP 1 1200 p 2 1201 p 3 1201 p 4 1202 p 5 1203 p 6 1204 p 7 1206 p 8 1207 p 9 1208 p 10 1209 p 11 1210 p 12 1211 p	47 4765 HUNTINGCROSS 44900 STEEPLE PATH 45020 FOXTON 44924 HUNTINGCROSS 44924 HUNTINGCROSS 44435 HUNTINGCROSS 44471 MIDWAY 4428 MIDWAY 44410 MIDWAY 44429 MIDWAY 60RD MAY DR & DETER CT 44684 FORD WAY DOCTON CT & LIGHTSWAY DR	11 1225 p 12 1230 p Run: ZWNAD 1 3:43 p 2 3:45 p 3 3:46 p 4 3:49 p 5 3:51 p 6 3:51 p 7 3:52 p 8 3:54 p 9 3:55 p 10 3:57 p	15762 SPYGLASS 47124 MERION 12 8RICHWOOD OR & ASPEN RIDGE RD 44745 ASPEN RIDGE RD 44745 ASPEN RIDGE RD 04K FOREST OR & LINCEN CT 45170 04K FOREST OR & LONK FOREST CT 15748 CRYSTAL DOWNS E 15765 SPYGLASS DR 15636 CRYSTAL DOWNS E 45221 TULRNUMENT DR
3 408 p CRESTBROOM 4 408 p CRESTBROOM 5 409 p TETON RIDGE 6 4.11 p HEATHER RID 7 4.12 p HEATHER RID 8 4.13 p HEATHER RID	Run: ORIGP	BLUE HERON DR S & BLUE HERON DR E 25 19557 STONEWATER BLVO STONEWATER BLVO & CLARMONT CIR E FOUR SCASONS BLVO & HEATHER CIR 18552 MARSLE HEAD DR 18509 MARSLE HEAD DR FOUR SCASONS BLVO & CLARMONT CIR E 4339 MANOR WOOD DR MISSION FOUR SCAOD DR	5 8.19a 6 820a 7 821a Rur: DSSD 1 353p 2 353p 3 355p 4 355p 5 357p 6 401p 7 402p	1741 DAK HILL DR 1735 DAK HILL DR DAK HILL DR & WHITE PINE CIR W 39 41835 EIGHT MILE W 41845 EIGHT MILE W FALLBROOK CT & WOODCREEK BLVD WOODCREEK BLVD & WOODCREEK BLVD WOODCREEK BLVD & WOODCREEK BLVD DAVIELLE DR & CAMBRIDGE CT 39729 GOLFVEW DR	13 12:12 p 14 12:12 p 15 12:16 p 16 12:16 p 17 12:17 p Rurt: ATCO 1 4:00 p 2 4:01 p 3 4:02 p 4 4:04 p 5 4:06 p	22751 WAYCROFT 45255 COURTVIEW 22499 EATON White Prices OR & BRAYDON CT FOXMOOR DR & COLONY CT 38 47400 CHELTENHAMI OR ABERDEEN DR & SARMA DR SHQLO DR & ABERDEEN DR 20055 BECK RD 22755 BECKENHAMI CT	11 359 p 12 400 p 13 404 p 14 406 p Runc ZWMP 1 806 z 2 807 z 3 808 z 4 812 a 5 813 a 6 814 a	47124 MERION CIR 46709 MERION CIR 46677 PMEHURST CIR 16165 CRYSTAL COWINS E 12 BIRCHWOOD OR & ASPEN RIDGE RD 44745 ASPEN RIDGE RD 44745 ASPEN RIDGE RD CAK FOREST OR & LINDEN CT 45170 CAK FOREST OR & LINDEN CT 45170 CAK FOREST OR & LINDEN CT
10 415 p 19031 BAYBE 11 416 p 19000 ANGE 12 4.17 p 49969 SEVEN 13 413 p 48625 SEVEN 13 413 p 48625 SEVEN 2 8.15 a CRESTBROOD 2 8.15 a CRESTBROOD 3 816 a TAMARACK T 4 8.17 a CRESTBROOD 5 8.19 a CRESTBROOD	RRY WAY 10 8.23 a L BL/D 11 8.24 a L BL/D 11 8.24 a MILE RD 12 8.26 a MILE RD 13 8.27 a 14 8.28 a 15 8.29 a 16 8.30 a 10 R & BRIAR RIDGE LN 16 10 R & BRIAR RIDGE LN 16 10 R & BRIAR RIDGE LN 18 10 R & BRIAR RIDGE LN 18 10 R & LAUREL RUN 19 10 R & LAUREL RIDGE CT 19	48033 MANOR WOOD DR NEWCASTLE CT & MANOR WOOD DR CLOVER HALL CT & CLARMONT CIR W CLARMONT CIR W & STEEP HOLLOW CT 18465 STOMERIOGE CT 18213 CLARMONT CIR E FLODLERS COVE & CLARMONT CIR E PARKSHORE DR & RIDGEVEW 17843 PARKSHORE DR 17747 PARKSHORE DR	8 403 p 9 404 p 10 404 p 11 406 p 12 406 p 13 4.10 p 14 4.12 p 15 4 13 p 16 4.19 p Run. DSSP	WINDRIDGE DR & WYKOSOME CR WWORDGE DR & LEGOND CT WYNDRIDGE DR & LEGOND CT WWORDGE OR & SOVEN MILE RD MEADOUER OA & SOVEN MILE RD MEADOWBROOK RO & HARBERT CT SEVEN MILE RO & PRESON DR SEVEN MILE RO & HARBOR VL DR SEVEN MILE RD & CORLINA DR GRISWOLD ST & PENNELL AVE 39	6 406 p 7 408 p 8 409 p 9 411 p 10 412 p 11 413 p 13 414 p 14 4.15 p 15 416 p	47577 BALDWIN CT 47537 BALDWIN CT 47539 BECKENHAM BLVD 57314 BECKENHAM BLVD BRITANY CT & KENSINGTON 47950 NINE MILE RO W 48315 NINE MILE RO W 48315 NINE MILE RO W 48530 NINE MILE RO W 45530 NINE MILE RO W	7 & 152 8 & 163 9 & 172 10 & 182 11 & 193 12 & 822 13 & 822 14 & 827 15 & 828 16 & 828 2	15748 CRYSTAL DOWNS E CRYSTAL DOWNS E & PEBBLE BEACH CT 15762 SPYCLASS DR 15636 CRYSTAL DOWNS E 45821 TOURHAMENT DR 47124 MERION CIR 46709 MERION CIR 46647 PINEHURST CIR 16058 CRYSTAL DOWNS E 16165 CRYSTAL DOWNS E
7 822 a HEATHER RIC 8 823 a HEATHER RIC 9 824 a HEATHER RIC 9 824 a HEATHER RIC	L BLVD 6 4 10 p MillE RD 7 4 12 p MillE RD 8 4 14 p	25 44365 BROADMOOR N 4400 BROADMOOR CIA S TOURIAMENT DR & POPLAR DR 45471 TOURIAMENT DR & DORCHESTER CT TOURIAMENT DR & TROON CT TOURIAMENT DR & DORCHESTER CT CRYSTAL DOWNIS E & OAK FOREST DR SYNGLASS DR & RIVERA DR TOURIAMENT DR & CRYSTAL DOWNIS E 45800 TOURIAMENT DR	1 &:12a 2 &15a 3 &16a 4 &16a 5 & 18a 6 & 19a 7 & 820a 8 & 824a 9 & 825a 10 & 826a 11 & 827a 12 & 827a	GRISWOLD ST & FENRELL AVE 41845 EIGHT MILE W 41845 EIGHT MILE W FALLBROOK CT & WOODCREDE BLVD WOODCREDE BLVD & WOODCREDE CT EIGHT MILE W & WINTERGREEN CIR DANGELE DR & CAMBROGE CT 39729 GOLFVEW DR WINDRIDGE DR & WINGSOME DR WINDRIDGE DR & LEGEND CT WINDRIDGE DR & LEGEND CT	17 4.19 p 18 4.20 p 19 4.21 p 20 4.22 p 21 4.22 p Parr. AICP 1 8.11 a 2 8.12 a 3 8.13 a 4 8.14 a 5 8.15 a	49425 DEER RUN 49651 DEER RUN 49511 DEER RUN 21820 GARFIELD RO 22155 GARFIELD RO 38 47480 CHELTENHAMI DR ABERDEEN DR & SARMA DR ABERDEEN DR & SARMA DR SHILL DR & ABERDEEN DR 23005 BECK RO	Run: EWIND 1 3.40 p 2 3.42 p 3 3.45 p 4 3.45 p 5 3.46 p 6 3.48 p 7 3.43 p 8 3.43 p 9 3.50 p 10 3.51 p	40 WALKER CT & COUNTRY KNOLL DR 19245 COUNTRY KNOLL DR BOLEY WAY & Abby CR 19316 Abby CR 17076 Abby CR VICTOR DR & MAPLE HILL DR 17650 MAPLE HILL OR 18101 MAPLE HILL DR 18101 MAPLE HILL CT
RIDGEWOOD ELEME Pur: LLPIG 09	12 4 19 p	47068 MERION CIR 46907 MERION CIR 46835 MERION CIR 46691 MERION CIR	13 8284 14 8314 15 8334 16 835a	WINDRIDGE DR & SEVEN MILE RD MEADOWBROOK RD & HARBERT CT SEVEN MILE RD & PIERSON DR SEVEN MILE RD & HARBOUR VL DR	6 8.17 a 7 8.18 a 8 8.19 a 9 8.21 a	22735 BECKENHAM CT 47577 BALDWIN CT 47539 BECKENHAM BLVD 47914 BECKENHAM BLVD	Runc EWNNP 1 8:13 a 2 8:15 a 3 8:17 a	40 WALKER CT & COUNTRY KNOLL DR 36245 COUNTRY KNOLL DR Abby CIR & BEXLEY WAY
1 12:03 p 49144 FREES 2 12:04 p 16657 JOHNS 3 12:05 p 48881 RUNN 4 12:10 p 45264 PNEH	ON CREEK 17 425 p NG TAOUT JRST Run: ORIGP	15640 MZRJON CT 15413 BAY HILL DR 26	17 8.36 a 18 8.39 a Bun: FSSD	SEVEN MILE RD & CORLINA DR 19801 SILVER SPRING DR	10 822 a 11 823 a 12 824 a 13 825 a	BECKENHAM BLVD & HALIFAX LN BRITTANY CT & KENSINGTON 47950 XINE MILE RD W 47953 NINE MILE RD W	4 8.18 # 5 8.19 # 6 821 # 7 822 #	16916 Abby C/R 17076 Abby C/R VICTOR DR & MAPLE HILL DR 17550 MAPLE HILL DR
5 1211 p 545374 PUKEH 6 1212 p 45591 PUKEH 7 1213 p 45509 PUKEH 8 1216 p 45571 MERC 9 1217 p 46619 MERC 10 1219 p 4570 TOURY 11 1221 p 15716 CRYST 13 1225 p 15716 CRYST 13 1225 p 15445 BAY H Run: MMR0 02 1 1204 p 86500 NAPLER 2 1214 p 45930 MEROC 3 1219 p 45500 PERB 4 1221 p 15366 CRYST	SRST 2 808 a JRST 2 809 a JRST 2 809 a JRST 2 809 a JRST 3 812 a N 4 813 a N 5 8.14 a JAMENT 6 8.14 a JAMENT 6 8.14 a JAMENT 6 8.14 a JUBRUAMENT DR 7 8.18 a LL 9 8.19 a 10 8.20 a 11 R 11 8.21 a N 12 8.22 a N 13 8.24 a AL DOWNS 15 8.25 a	44499 BROADMOCR BLYD 45407 BROADMOCR BLYD TOLRNAMENT DR & POPLAR DR 45471 TOLRNAMENT DR TOLRNAMENT DR & TROOK CT TOLRNAMENT DR & TROOK CT CRYSTAL DOWNS E & OAK FOREST DR 45871 RYYERA DR SYNGLASS DR & RAYLERA DR TOLRNAMENT DR & CRYSTAL DOWNS E 45806 TOLRNAMENT DR 45934 TOLRNAMENT DR 45934 TOLRNAMENT DR 45937 MERION CIR 46799 MERION CIR	1 3.51 p 2 3.53 p 3 3.54 p 4 3.59 p 5 3.59 p 6 4.00 p 7 4.01 p 8 4.01 p 9 4.02 p 10 4.03 p 11 4.05 p 12 4.06 p 13 4.07 p 14 4.14 p	42865 SEVEN INDUERD 19011 INNERPOOK DR 19573 INNERPOOK DR 19170 SMOCK SMOCK & STOVELEIGH ST SMOCK & OPPOLLO ST OPPOLLO ST & FRY RD MAXWELL ST & OPPOLLO ST OPPOLLO ST & MARLYN ST 19510 MARLYN ST NORTHRIDGE DR & MORTHRIDGE RD CARDENE WAY & NORTHRIDGE DR 19549 CARDENE WAY 19318 SCENIC HARBOUR DR	14 8251 15 8251 15 8252 16 8273 17 8273 18 8282 19 8283 20 8332 21 8333 22 8333 23 8344 24 8353 Runc KTCD 1 400 p 2 403 p	12233 Julie MALE RD W 48315 NINE MALE RD W 48320 NINE MALE RD W 48520 NINE MALE RD W 48520 NINE MALE RD W 22853 VASILOS CT 49651 DEER RUN GARFIELD RD & DEER RUN 21820 GARFIELD RD 22155 GARFIELD RD 22155 GARFIELD RD 05 06 06 06 08 A DUNBARTON DR DUNBARTON DR A DUNBARTON DR	8 8223 9 8223 10 8223 Run: HWW0 1 347 p 2 349 p 3 350 p 4 350 p 5 352 p 6 353 p 7 354 p 8 354 p 9 356 p Run: HW00	417500 WATE FULL DR 18101 NAPLE HUL CT 17953 MAPLE HUL CT 46 4664 WATERFALL DR 42048 CRESTVIEW CIR 42036 CRESTVIEW CIR 42336 CRESTVIEW CIR 42336 CRESTVIEW CIR 42336 CRESTVIEW CIR 42505 BRADNER 17233 LILYPAD CT WATERFALL DR & PONVALLEY DR 46
5 1224 p 1637 SHER 6 1228 p 4904 FREES 7 1229 p 4904 FREES 8 1230 p 16569 JOHNS 9 1230 p 49115 FREES 9 1230 p 49115 RUNN 10 1231 p 48306 RUNN 11 1232 p 48775 RUNN 12 1233 p 16673 YELLO 13 1235 p 16472 PROD 14 1236 p 16472 OKRS Runc OORIG 43 1 1205 p 19022 OVER	TONE 17 8.27 a. TONE 18 8.30 a. ON CREEK	46691 MERON CIR 15643 MERION CT 15413 BAY HILL DR 23 46597 CRYSTAL DOWNS W 46471 CRYSTAL DOWNS W 16229 CRYSTAL DOWNS E 16005 CRYSTAL DOWNS E 15766 CRYSTAL DOWNS E RYMERA DR & PEBBLE BEACH CT SPYGLASS DR & PEBBLE BEACH CT 19906 CRYSTAL DOWNS E	Run. FSSP 1 802a 2 805a 3 805a 4 807a 5 805a 6 809a 7 809a 8 811a 9 813a 10 8.13a 12 818a	14 C2865 SEVEN MULE RD 19170 SMOOK SMOOK & STONELEGH ST OPPOLLO ST & FRY RD MAXWELL ST & OPPOLLO ST OPPOLLO ST & MARILYN ST 19510 MARILYN ST 19510 MARILYN ST 19510 MARILYN ST 19511 MARILYN ST 19511 INNSBROOK DR 19311 INNSBROOK DR	4 405 p 5 407 p 6 408 p 7 410 p Run: KTCP 1 826 a 2 826 a 3 827 a 4 828 a 5 829 a 6 830 a	DURSAFION DR & FORD WAY DR LIGHTSWAY DR & FORD WAY DR LIGHTSWAY DR & FORD WAY DR 45346 COURTYEW TR HUATWIGCROSS DR & EATON CT 05 044582 DURBARTON DR DURBARTON DR & DURBARTON CT DURBARTON DR & FORTON DR DURBARTON DR & FORTON DR DROCTON CT & LIGHTSWAY DR LIGHTSWAY DR & FORD WAY DR 43548 COURTYEW TR	1 8.19 a 2 8.20 a 3 821 a 4 8.22 a 5 8.23 a 6 8.24 a 7 8.25 a 9 8.27 a Run: MMWM 1 3.48 p	41694 WATERFALL DR 42048 CRESTWEW CR 42176 CRESTWEW CR 42306 CRESTWEW CR WATERWHEEL CT & WATERWHEEL DR WATERWHEEL CT & WATERWHEEL DR 42505 BRADNER 42505 BRADNER WATERFALL DR & PONVALLEY OR 18 42552 WATERFORD RD
2 1209 47711 MANO 3 1210 47644 MANO 4 1211 p 18130 MSSI 5 1212 p 17959 MISSI 6 1214 p 18130 MSSI 6 1214 p 18150 PARSI 7 1215 p 17956 Device 8 1216 p 17844 PARSI 9 1218 p 48558 STOR5 10 1218 p 48568 NGP 11 1219 p 48246 BNGP 12 1225 p 50358 MuSe Run. PPRIA 33	R WOOD 10 410 p NK PORKTE 11 4.11 p NK PORKTE 12 413 p NK PORKTE 12 413 p HORE 13 412 p htts 14 413 p HORE 13 414 p HORE 16 414 p HORE 16 414 p AMPTON AMPTON Run. Ty T 808 a 3 809 a 3	4226 PAXELIEST DR PIXEHURST CR & TOURAWMENT DR 46559 PIXEHURST CR 46470 PIXEHURST CR 46470 PIXEHURST CR 46471 PIXEHURST CR 46399 PIXEHURST CIR TOURAWENT DR & PIXEHURST CIR 23 46597 CRYSTAL DOWNS W 46471 CRYSTAL DOWNS W 16229 CRYSTAL DOWNS W 16229 CRYSTAL DOWNS E	13 8 26 a Run. 6550 1 352 p 2 353 p 3 354 p 4 356 p 5 359 p 6 400 p 7 401 p 8 402 p 9 403 p 10 403 p	1931& SCENIC HARBOUR DR 09 YERKES AVE & BEAL JOHNSON AVE & YERKES AVE RIVER ST & GARDNER ST 312 SI Lawrence BLVO 1545 SHELDON RD SHELDON RD & THORMAPKE UN SHELDON RD & CHERRY RUGE 18024 WILDFLOWER DR 17730 WILDFLOWER DR 17730 WILDFLOWER DR WILDFLOWER DR WILDFLOWER DR 10024 WILDFLOWER DR	7 832.8 Run: RTCD 1 401.p 2 401.p 3 402.p 4 404.p 5 404.p 6 405.p 7 408.p 8 407.p 9 408.p 10 409.p	HURTINGCROSS DR & EACON CT 43 48689 NCNE MILE RD W 48500 NINE MILE RD W 49050 NINE MILE RD W 50240 NCME MILE RD W 50240 NCME MILE RD W 22239 ROBERTS RD 22244 ROBERTS RD 22244 ROBERTS RD 22244 ROBERTS RD 22244 ROBERTS RD 51082 SUMOAY DR 51082 SUMOAY	2 3:49 p 3 350 p 4 354 p 5 356 p 6 357 p 7 402 p 8 403 p 9 404 p 10 405 p 11 405 p 12 407 p 13 409 p 14 414 p 15 415 p	FRANKLIN RO & FRST AVE 16515 FRANKLIN RO 17203 COVE DR 18080 CASCADE DR 18222 CASCADE DR 18222 CASCADE DR 18222 CASCADE DR 18225 CYPRESS POINT DR 16143 Jupiter Hils DR 16144 Jupiter Hils DR 16144 Jupiter Hils DR 16144 Jupiter Hils DR 16145 AUGUSTA CT 16171 PWE VALLEY DR RESERVOR & HINES DR 15926 NORTHWALLE RD
9 12:21 p 18191 PENIN 10 12:22 p 48170 MANO 11 12:22 p 48066 MANO 12 12:23 p 47680 MANO	TY 5 8.12 a MODO 6 813 a HORE 7 8.14 a HORE 7 8.15 a HORE 8 8.15 a HORE 8 8.15 a HURE 8 8.15 a HUR 9 8.16 a HUR 10 8.17 a DR W & STONEWATER BLVD 11 8.17 a SULA 12 8.18 a R WODO 13 8.19 a R WODO 14 8.19 a	16005 CRYSTAL DOWNS E 15761 CRYSTAL DOWNS E RYVERA DR & PEBBLE BEACH CT 15906 CRYSTAL DOWNS E 46274 PINEHURST DR PINEHURST DR & TOURNAMENT DR 46655 PINEHURST CIR 46559 PINEHURST CIR 46471 PINEHURST CIR 46471 PINEHURST CIR 46470 PINEHURST CIR 46470 PINEHURST CIR 46470 PINEHURST CIR 10URNAMENT DR & PINEHURST CIR	11 404p 12 405p 13 406p 14 406p 15 407p 16 408p 17 4.12p 18 413p 19 414p 20 415p Run. GSSP 1 8.12a	4028 DEEP HOLLOW CIR 4433 DEEP HOLLOW CIR 4403 DEEP HOLLOW CIR 4403 DEEP HOLLOW CIR 4407 DEEP HOLLOW CIR WILLOW RIDGE DR & DEEP HOLLOW CIR WILLOW RIDGE DR & WILLOW RIDGE CT 18745 JAMESTOWN CIR 18157 JAMESTOWN CIR 18334 NORTHVILLE RD 09 18755 JAMESTOWN CIR 1875 JAMESTOWN CIR	11 4.10 p 12 4.11 p 13 4.12 p 14 4.13 p 15 4.16 p 16 4.17 p 17 4.18 p 18 4.21 p 19 4.22 p 20 4.25 p Run, RTCP 1 1 8.06 a	22275 WATERLAND OR Park Place CT & Park Place CT 22144 ROBERTS RD 50831 Applebrooke DR NAKE MILE RD W & SUMCHECK 51800 WALE MILE RD W 52002 CURIS CT 21520 CHUBB RD 21200 CHUBB RD 21102 HUNTER RIDGE 21102 HUNTER RIDGE 21200 CHUBB RD	13 417 p 16 417 p Run, MMMR 1 800 a 2 801 a 3 802 a 4 803 a 5 804 a 5 805 a 7 806 a 8 807 a 9 813 a 10 815 a	16110 NORTHVILLE RD 18 16171 PINE VILLEY DR 16013 COG HILL RD 16144 Jupter Hils DR 15973 Jupter Hils DR 15962 AUQUSTA CT CYPRESS POINT DR 44114 CYPRESS POINT DR 44325 CYPRESS POINT DR 44325 CYPRESS POINT DR RESERVOIR & HINES DR
Run: RUGIT 51 1 346 p 50106 VENOC 2 347 p 16472 MURO 3 355 p 4066 MANO 4 358 p 17872 Devon 5 404 p 17692 ROLLI 6 413 p 42648 STEEP Run: RPPID 32 1 1228 p 15130 MURDe 2 1230 p 17027 BOULI 3 1237 p 46407 PMOLI	TY WAY 1 352 P R WOOD DR 2 352 P share CT 3 354 P GW WDS CIR 4 354 P LE VLEW ST 5 355 P 7 357 P TY WAY 8 401 P KER DR 9 402 P	49 48210 BJNGHAMPTON CT 48243 BINGHAMPTON DR 48439 BINGHAMPTON DR 48619 STONERROGE DR WELLSLEY CT & STONERROGE DR WILLIAMSBURG CT & PARKSHORE DR 43363 PARKSHORE CT 8650 NARER 8650 NARER RD 3700 NARER RD	2 8:13 a 3 8.14 a 4 8.17 a 5 820 a 6 822 a 7 823 a 8 824 a 9 826 a 10 827 a 11 827 a 11 827 a 12 828 a 13 829 a	18455 JAMESTOWN CIR 18167 JAMESTOWN CIR 18304 NORT-MILLE RO COVINGTON CT & ST Lawrence RLVD 18585 SHELDON RO SHELDON RO & THORNAPPLE LN SHELDON RO & CHERRY RIDGE 44053 DEEP HOLLOW CIR WILLOW RIDGE DR & WILLOW RIDGE CT 4333 DEEP HOLLOW CIR	2 8094 3 8104 4 8124 5 8142 6 8144 6 8144 7 8174 8 8184 9 8194 10 8204 11 8214 12 8214 13 8238	2120 CHUB HD 52002 CURTIS CT 51800 HME MILE RO W NATE MILE RO W NATE MILE RO W NATE MILE RO W 5180 HME 51251 Part Pace DR 51251 Part Pace DR 22141 ROBERTS RD 50831 Applebroak DR 22244 ROBERTS RD	11 & 18 a 12 & 19 a 13 & 822 a 14 & 824 a 15 & 825 a 16 & 826 a 17 & 829 a Run, NMNO 1 & 348 p 2 & 348 p	15894 NORTHVILLE RD 13000 CASCADE DR 18222 CASCADE DR 17203 DOVE DR 42552 WATERORD RD FRANDUR RD & FRRST AVE 16515 FRANDUR RD 16141 WINCHESTER DR 30 17463 E NORTHVILLE TR 40470 COACHWOOD CR
4 12:39 44654 BROM 5 12:50 42239 LUDC(6 12:52 p 16199 TVER 7 12:55 p 30 1 8:37 a 16199 TVER 2 8:38 a 42239 LUDC(3 8:43 a 18100 MAPL 4 8:50 a 44654 BROM 5 8:55 a 44654 BROM	ANDOR N 11 4 03 p W CT 12 4 05 p YON CT 13 4 07 p ION CT 13 4 07 p ISON CT 14 4 08 p 15 4 10 p 16 4 11 p YON CT 17 4 12 p W CT 18 4 13 p HMLL CT 19 4 15 p MOOR N 20 4 17 p MOOR N 20 4 17 p	8906 NAPLER RD 49675 SEVEN MLE RD 18510 RUGE RD 18766 Grande Vista DR 18806 OVERLOOK TR 18802 OVERLOOK TR 47273 SEVEN MILE 47733 SEVEN MILE 8LLE HERON & BLUE HERON DR E 47761 PINE CREEK CT	14 830a 15 830a 16 831a 17 832a 18 836a 19 836a 19 836a 20 837a Run, ISSO 1 356p 2 358p 3 400p	4289 DEEP HOLLOW CIR WILDELOWER OR & DEEP HOLLOW CIR 17730 WILDELOWER DR 18024 WILDELOWER DR RIVER ST & JOHNSON AVE JOHNSON AVE & VERIES AVE YERKES AVE & BEAL 33 WHOTE PINE CT & WHITE PINE CIR E SPRING HILL DR & SPRING HILL CT WHITE PINE CIR W & SPRING HILL DR	14 824 # 15 825 # 16 825 # 17 827 # 18 827 # 19 #29 # 20 830 # 21 831 # Run. TTCO 1 359 # 2 400 p	50965 SUNDAY OR 51082 SUNDAY OR HILLSIDE DR & SUNDAY DR NINE MALE RO W & ROBERTS RD 50240 KINE MALE RD W 49050 NINE MALE RD W 48820 NINE MALE RD W 48820 NINE MALE RD W 47 47 MIDWAY DR & LOUVERT CT MIDWAY DR & LOUVERT CT	3 349 p 4 350 p 5 351 p 7 352 p 8 351 p 9 353 p 10 354 p 11 355 p 12 355 p Run, MWMP	40524 COACHWOOD CIR FARRELD CT & COACHWOOD CIR 40732 COACHWOOD CIR 40337 COACHWOOD CIR E NORTHWILLE TR & DELTA DR E NORTHWILLE TR & MEADOW TR 40733 MORTHWILLE TR 40533 MORTHWILLE TR 17561 W NORTHWILLE TR W NORTHWILLE TR & MEADOW TR 30
3 403 p MURDerry WA	rg WAY 1 8.73 2 8.18a 3 8.19a 5 CT 4 820a 7 6 Westminister OR 5 821a 7 6 Nauberry CT 6 822a 1 6 RIOGEWOOD CT 7 827a inister DR 8 827a 5 R S 9 821a 1 8.30a 11 8.30a 11 8.30a	49 48240 BINCHAMPTON DR 48439 BINCHAMPTON DR 48619 STONERIOGE DR WELLSLEY CT & STONERIOGE DR WILLIAMSBURG CT & PARKSHORE OR 49363 PARISHORE CT 8661 NAPLER RD 8700 NAPER RD 8906 NAPLER RD 8906 NAPLER RD 49675 SEVEN MILE RD 18510 RIOGE RD	4 400 p 5 401 p 6 402 p 7 403 p Run LSSD 1 355 p 2 355 p 3 356 p 4 358 p 5 358 p	17303 BLACK PINE DR 17431 OAK HALL DR 17354 OAK HALL DR OAK HALL DR & WHITE PINE CIR W 29 43560 SDX MALE RD HIGHUAND UN & BROOKLANE BLVD 19955 BROOKLANE BLVD 43762 WABEEK UN BROOKLANE BLVD & WABEEK UN	3 401 p 4 402 p 5 403 p 6 404 p 7 404 p 8 405 p 9 406 p 10 407 p 11 408 p 12 4.10 p 13 4.12 p	FORD WAY DR & DETER CT 44452 MADWAY DR 44510 ROUNDYEW DR 45108 ROUNDYEW DR 45369 ROUNDYEW DR 45369 ROUNDYEW DR 45369 ROUNDYEW DR What Pres DR & BRAYDON CT FOXADOR DR & COLONY CT 22633 FOXADOR OR 46255 What Pres DR 47275 What Pres DR	Aut: Antion 1 \$15a 2 \$15a 3 \$16a 4 \$17a 5 \$18a 6 \$18a 7 \$19a 8 \$20a 9 \$20a 10 \$21a 13 \$22a	JU 17453 E NORTH-VILLE TR 40470 COACHWOOD CIR 40524 COACHWOOD CIR FAIRFELD CT & COACHWOOD CIR 40537 COACHWOOD CIR 40537 COACHWOOD CIR E NORTH-VILLE TR & DELTA DR E NORTH-VILLE TR & MEADOW TR 40553 NORTH-VILLE TR W AORTH-VILLE TR & MEADOW TR
1 820 a MUlberry WA 2 821 a MUlberry WA	Y & Westminister DR 12 8 33 a Y & Multberry CT 13 8 55 a Y & ROGGWOOD CT 14 8 55 a Inster DR 15 8 56 a RS 16 8 39 a	18766 Grande Vista DR 19022 OVERLOOK TR 47873 SEVEN MALE 47733 SEVEN MALE RD BLUE HERON DR 5 & BLUE HERON DR E 47761 PINE OREEK CT	8 3.59 p 7 400 p 8 401 p 9 400 p 10 404 p 11 405 p 12 406 p	16445 BROOKLANE BLVD 16335 HGRILAND LN HIGHLAND CT & HIGHLAND LN 16630 BROOKLANE BLVD 16550 BROOKLANE BLVD 41102 GREENVIEW LN 4210 GREENVIEW LN	14 418 p Run: TTCP 1 & 10a 2 & 13a 3 & 14a 4 & 14a	WORCESTER DR & GALWAY DR 47 WORCESTER DR & GALWAY DR MIDWAY DR & GALWAY DR HOWAY DR & CORD WAY DR FORD WAY DR & DETER CT		

5

•

CHURCH EVENTS: Check our weekly Etcetera listings for local happenings at

Cal Stone, editor (248) 349-1700, ext. 113 cstone@gannett.com

FAITH

for yourself."

other students with their

English." Since Meryl and Leah won't be able to visit their parents and six brothers during the school year, Carol said she'll try to raise some money to make a trip to Japan.

"We've had a lot of lemonade stands there at the corner, and I'll be out there having a few more," Carol said. "Stop by and grab a glass."

2nd Spider Vein

Treatment

hometownlife.com

Thursday, August 28, 2008

hometownlife.com

fax: (248) 349-9832

wvonb@hometownlife.com (734) 953-2019




Virtually pain-free
Minimal downtime Jeffrey H. Miller, M D ADVANCED VEIN Metro Detroit's authority in varicose & spider vein care Jeffrey H. Miller, M.D. Bring in this ~ Board Certified ~ coupon for 46325 W. 12 Mile Rd. Suite 335 • Novi received many 248-344-9110 www.AVtherapies com honors and awards named one of



Before

After



Sisters leave Northville to study in Japan

By Wensdy Von Buskirk CONTRIBUTING WRITER

Meryl and Leah Waldo do everything together, and now they're embarking on their greatest adventure to date - a year of study in Japan. The Northville sisters left Aug. 23 for Kansai Gaidai University in Hirakata. located just outside Osaka. Japan's second largest city.

The girls became intrigued with the idea of studying abroad while tutoring English to Asian students at the University of Michigan.


At Kansai Gaidai, they'll study written and spoken Japanese, as well as take electives in Japanese brushwork and pottery.

Meryl, 19, hopes to pursue a career in design, while Leah, 20, plans to work in the hospitality industry.

"A lot of Japanese people are moving into the area, especially in Novi," Leah said. "As I want to be a personal chef, or work in hotel management, that will help me cater to their needs."

Both Waldos recently graduated from Schoolcraft Community College - Leah with a degree in culinary arts and Meryl with an associate's in liberal arts.

Being homeschooled by their parents, Carol and Martin, helped them complete the rigorous requirements to study abroad,





Sisters Meryl (left) and Leah Waldo recently left Northville for a year of study in Japan.

"We're hopeful that they will have Christian influence there and that they will help other students with their English."

> Carol Waldo Mother of Mervi and Leah Waldo

their quest to raise \$22,000 each Scholarships from the Benjamin A. Gılman International Scholarship Program and the Association of Teachers of Japanese, along with a private donation, will cover their tuition as well as living and travel expenses.

"Being homeschooled taught us how to manage our time well as well as be diligent achieving

our goals," Leah said. We learned to be more independent," Meryl said. "No one's going to tell you what to do when you reach a certain age. You have to make things happen

Cost-Effective Statewide Coverage Place your 2x2 display ad and MPA (reach over 3.5 million readers

Michigan Press Association

for just \$999! Place a 25-word

Japanese 'study buddies' they've been set up with to ease the transition. They hope to find jobs, attend a traditional tea ceremony.


The Waldos will live in a dorm

and have been e-mailing the

and take side trips to Tokyo and other destinations. On the way back to Northville, they hope to stop in Thailand, India, Jerusalem and Europe using "Around the World" plane tickets.

Carol Waldo said she is excited about the opportunities her daughters will share.

"We're thankful that they can do it together. That's huge. If we were sending one daughter over there it would be different," she said. "We're hopeful that they will have Christian influence there and that they will help



including being

"Detroit's Top Docs" by Hour Magazine

REGIONAL MARKETPLACE

Local News That Fits Your Life...

Get to know people, places & things to do in your community & more.



12 Months Only \$26.00

ADVERTISEMENT Body and Soul Three services in one location to energize you

By John R. Hall SPECIAL WRITER

There is a type of "one stop shopping" for women who want to feel good and look good in the South Lyon community. That stop is 105 N. Lafayette in downtown South Lyon. The building, located right next to the South Lyon Herald, is home to three businesses that serve the health and beauty needs of South Lyon and others from neighboring communities.

On the top floor of the building are Jan's Skin Spa and Youthology. Below that is Divine Yoga & Massage. All of the businesses are quaint and cozy, and offer products and services especially designed to improve the quality of life for any woman.

JAN'S SKIN SPA

Jan Eldon is the owner of Jan's Skin Spa, a business which offers a variety of services including facials, peels, bodywraps, professional make-up application, and waxing. Owner Jan Eldon is a licensed esthetician, which is defined as "a person trained to administer facials, body-wraps, waxing, professional makeup application, and advise clients on the care of the skin, etc."

Jan has developed a unique blend of techniques from Ayurvedic, Facial Sculpting, Bioelements Uplift Massage, and Facelift Massage.

"These techniques relax facial muscles, improve overall metabolism, helps muscle tone and product absorption, and provides a sense of physiological and psychological well-being," she said.

Jan also believes in giving her clients the very best techniques and products. She attends numerous educational seminars each year and brings back these new techniques and methodologies in order to keep her clients looking and feeling their very best.

Jan's Skin Spa also carries products for the body as well as the home including Bioelements Skin Care, AHAVA Body Care, Miarabella Mineral Makeup, and Root Candles. "We have our fall and winter candles

"We have our fall and winter candles in stock now," Jan added. "We also have gift certificates available in any denomination."

Jan said that no one else in South Lyon offers her type of services and she is looking forward to hearing from new clients. You can call her and set up an appointment at 248-515-8987 or visit her Web site at www.jansskinspa.com.

DIVINE YOGA & MASSAGE

Another important business in this trio of health and beauty professionals is



Photo by JOHN R HALL

At 105 N. Lafayette St. in downtown South Lyon, Jan's Skin Spa, Divine Yoga & Massage, and Youthology offer products and services especially designed to improve the quality of life for any woman.





Divine Yoga & Massage, owned and operated by Cheryl Wickham. Cheryl is a Hatha yoga instructor registered with the National Yoga Alliance as well as a Nationally Certified massage therapist and bodywork practitioner.

Cheryl said. "Here at Divine we strive to offer a variety of yoga classes and massage treatments to promote your over all well being and fit your individual needs. We also carry a wide array of



nce as well as a massage therapist oner. at Divine we strive yoga classes and carefully chosen associated products like our Jade Harmony Yoga Mats, our natural Badger Body products and beautiful

our Jade Harmony Yoga Mats, our natural Badger Body products, and beautifully detailed silk eye pillows and yoga mat bags, just to name a few."

A complete class schedule and class

517-304-1971

REASONS TO VISIT 105 N. LAFAYETTE ST.

All business owners are committed to education within their fields in order to keep their skills up and to offer clients the very best service.

Speaking of service, each owner brings many years of day-to-day operational excellence, reflecting in superior customer-relation skills.

All businesses are in one location in beautiful and historic downtown South Lyon.

Browsing is encouraged in each business, as visitors will enjoy the quaint boutique atmosphere

Jan Eldon, owner of Jan's Skin Spa, offers a variety of services including facials, peels, body-wraps, professional make-up application, and waxing, at her downtown South Lyon spa.

descriptions can be found on our Web site.

"We have diverse and well-educated staffs, who all continue to grow in the exploration of their practices." Cheryl said "1 am in ongoing training with the nationally renowned instructor Baron Baptiste. We also offer two instructors on staff that have trained with nationally renowned instructor Johnny Kest."

For more information visit the Web site at www.divineyogacompany.com or call 248-437-YOGA.

YOUTHOLOGY

)

The third member of the business traumvirate is Youthology, whose motto is "Changing the Face of Aging."

Youthology is owned and operated by Kris Rondeau, RN, BSN. Kris is a nationally certified nurse injectionist and has been a registered nurse since 1996 Her business specializes in Botox injections and Dermal fillers.

Kris said that Botox is the "most popular clinician-administered procedure in the U.S." Botox works on the underlying muscle responsible for unwanted lines and wrinkles.

"As we age, we lose Collagen and hydration, which give our skin structure and support, thus leading to wrinkles." Kris said. "Dermal fillers are designed to restore the volume lost to aging, resulting in a smooth, more youthful appearance."

She noted that these injections are fast, safe, and minimally invasive, which eliminate the unnecessary cost, risk, and downtime associated with many cosmetic surgical procedures

As part of her ongoing training Kris is also studying under renowned medical director Dr. Brian Young, DO

For more information or a consultation call Kris at 517-304-1971.

L






IN YOUR VOICE: Join in discussing our stories online at hometownlife.com

Cal Stone, editor (248) 349-1700, ext. 113 cstone@gannett.com

OUR NEIGHBORS



Northville publisher picks up on children's book with an important message

By Kelly Murad STAFF WRITER

Lucy has big hair, mismatched socks and eats toast with ketchup for breakfast. Lucy represents any child of the past, present or future who has been teased or bullied for being different.

"I recently ran into the guy who used to be my bully and it just hit home to me that children can bully each other but they're just normal human beings," said Maria Dismondy, Novi resident and author of the children's book "Spaghetti in a Hot Dog Bun."

Dismondy, 30, said she used some of her own childhood experiences to pen the book she hopes will empower children.

"My mom actually gave us spaghetti in a hot dog bun and we were teased about it, and I was always teased about my big hair," she said. "(The book) is really about having the courage to be who you are. Instead of changing who she is, Lucy con-tinues to be herself. She's kind of like a little Punky Brewster."

As a second grade teacher in the Plymouth Canton School District, Dismondy inspires kids in the classroom everyday, but she wanted to do more.

"As a teacher, I reach 25 kids a year, but I wanted to reach more," she said. "I'm going on my eighth year of teaching and I know children struggle with this all the time. I'm really excited to get the message out to children."



Although this is the first book Dismondy has published, she already has ideas for the second.

"I'd like to do another book about the same concept of bullying," she said. "I'd love it to be a

series because I think she's (Lucy) such a great character." Even though it didn't take Dismondy long to write the book, it took about a year before it was picked up by Northville-

Maria Dismondy has a new children's book, "Spaghetti in a Hot Dog Bun," published

based Nelson Publishing and Marketing. "I'm very wordy, so (the book) started off 1,900 words,"

Photo by JOHN HEIDER/Northville Record

Dismondy said. "It was cut down to half of that. You want to paint a picture, but I learned it was better to show through the illustrations than tell with the words.

And thanks to the talents of Plymouth resident Kimberly Shaw-Peterson, the colorful illustrations do just that.

The official launch of 'Spaghetti in a Hot Dog Bun'' was Aug. 16. The book is available for \$9.95 at Barnes and Noble, Borders, Amazon.com and www.mariadismondy.com.

'The store's philosophy is all about empowering women to be healthy in their lifestyles," Dismondy said, noting the name "Lucy" is just a coincidence. Prior to the book signing, Mid American Studio of Farmington Hills is hosting a free yoga and child class at the Novi store.

As an aerobics instructor in her spare time at the Life Time Fitness in Commerce, Dismondy supports the lucy store's mission.

"I really like helping people feel good about themselves," she said. "I always set really high goals for myself and if I really set my mind to something, I can do it

Dismondy dedicated the book to her husband of three years, Dave.

"He was such a big supporter." she said. "He comes to all my meetings, he's my financial advisor.'

Dismondy will be at Biggby Coffee, at 31208 Beck Road, 11 a.m.-2 p.m. Saturday, Sept. 13.

For more information or a list of upcoming events visit www.mariadismondy.com.

> kmurad@gannett.com (248) 349-1700, ext. 103

Earn extra money doing taxes.*

H&R Block Income Tax Course

Ask about time and locations of the H&R Block Income Tax Course. H&R Block teaches tax preparation to everyone from beginner to CPAs. Successful students could go on to earn extra money as tax professionals

Bilingual students encouraged to enroll.

For class times and locations visit hybiock.com/taxcourses or call 866-853-4122







Introducing Northville to a fun. fast, friendly neighborhood

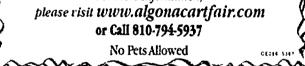


Herry Classes Starting Now! H&R BLOCK turnon is FREE ** Enrollment restrictions may apply. Enrollment in a s nether an offer nor a guarantee of employment nether an offer nor a guarantee of employment s nether an offer nor a guarantee of employment s nether an offer nor a guarantee of employment s nether an offer nor a guarantee of employment s nether an offer nor a guarantee of employment s nether an offer nor a guarantee of employment s nether an offer nor a guarantee of employment s nether an offer nor a guarantee of employment s nether a second s network s net ent in or completion of H&R Block Income Tax Course (ment "Fees for courses materials may apply Valid at 36th annual Algonaciar ...on the

Waterfront in Algonac City Park **FREE ADULT ART CLASSES** 3-4 pm daily (registration required at fair) Saturday & Sunday • August 30th & 31st 10 a.m. - 6 p.m. Daily

Fine Arts & Crafts • Entertainment • Refreshments For More Information,

by Northville-based Nelson Publishing and Marketing.



New Kresge Eye Institute RETINA DOC on the block Tamer H. Mahmoud, MD, PhD

Dr. Mahmoud completed his ophthalmology training at the Duke University Eye Center. He uses state-of-the-art technology specializing in medical and surgical diseases of the retina and vitreous, including diabetic retinopathy, macular degeneration, vascular occlusions, complex retinal detachment, uveitis, small gauge retinal surgery and more.



1

New patients and second opinions welcome For an appointment call: 248-594-6702 31500 Telegraph Rd., Ste 005

Bingham Farms, MI 48025

)

KRESGE EYE INSTITUTE

restaurant and tavern!

Serving lunch and dinner daily Great Kid's Menu!

Rusty Bucket of Wings • Bucket O' Shrimp Bucket Bites • Italian Torpedo • Fish 'n Chips

> Northville • (734) 254-9699 15400 Sheldon Road . Call Ahead Seating Available www.rustybuckettavern.com



Selective Hearing or Hearing Loss?



Do you HEAR but not UNDERSTAND? Do People tell you to TURN that TV Down? Do you miss out in meetings? Do you miss what your grandchildren say?

Join us at Hearing Healthcare Center for a Special Experience A LIVE in-office Demonstration of Nu-Ear's NEW VOZ One Week Only - 9:00 AM to 5:00 PM Call 734-591-4327 or 1-866-334-7712 for an appointment

> What's keeping you from hearing with VOZ Video Otoscopy! Could it be as simple as earwax build-up?

What frequencies you're not hearing. See what is now possible -- thanks to VOZ Integrated Speech Mapping!

Your loved one to really, See, Hear and Understand your hearing loss with the VOZ Simulator!

ENCOURAGE 2 Unique Hearing Solutions - You Choose for Yourself!





107

COME SEE

DISCOVER

Introducing Voz Looks Great...Sounds Beautiful

- 100% Water Resistant
 - Virtually Eliminates Feedback
- Automatically Detects Phones & Adjusts for Optimal Listening
- Automatically Adjusts for Different Noise Levels
- Lifetime Circuit Warranty
- Modern Design

We will give you 30 minutes of our TIME FREE if you will give us 30 minutes of YOUR TIME ... You will be glad YOU did.



F

Improved Rhapsody with Blue Wave Signal Processing In a Hearing Aid so Small Only You Will Know it's There!

- Virtually Eliminates Feedback
- Automatically Detects Phones &
- Custom Fit for your ear
- Automatically Adjusts for Different



MUSTANG SCHEDULES INSIDE: Northville schedules for all fall sports - 4B

Cal Stone, editor (248) 349-1700, ext. 113 cstone@gannett.com

IS GAME TIME

SPORTS

Northville varsity football players come off the field after a morning of practice. Northville starts its season tonight at home against Pinckney.

QB Matt Kreager returns to lead Mustangs' offense

By Jeff Theisen RECORD SPORTS WRITER

Matt Ladach has taken over the Northville football reins. He's hoping to change around a program that has struggled to get

wins in recent years. He gets some help

good arm strength, and he puts a nice touch on the ball - which makes his passes easy to catch. He has great vision, and his knowledge for the game is far beyond what one might expect from a high school quarterback." Working into the back-up

of our go-to guys on offense. Kris runs solid routes, he blocks well, and he is an elusive runner." Joining him outside are Aaron

Brown, Trystin Scott and Ryan Gerblick (tight end). Ladach said Brown has had a

great camp and Gerblick appears to be one of the best tight ends

from the hard work of the linemen. The Wildcats struggled with injuries last year and had a tough time putting together the same line from one week to the next.

Ladach said the competition for line spots is still a work in progress, but it's creating some good matching beading down the

tion and might handle kickofts as he has shown the strongest leg in practices

Defense

Stopping the opposition was a huge struggle for the Mustangs last year. Again, injuries deplet

SEASON BEGINS TONIGHT

WHO: Northville vs. Pinckney WHERE: Northville WHEN: 7 p m. tonight

Photo by JOHN HEIDER Northy "e Record

Thursday, August 28, 2008

www.hometownlife.com

fax (248) 349-9832

and allow our opponents to bring it to us," he said. We are going to take away their bread and but ter plays, and we will force them out of their gameplan * Coach Darrel Schumacher has done a great job in coordinating our defense. He has a tremendous amount of knowledge and expenence, and we are fortunate to have

bat in returning quarterback Matt Kreager, who missed almost all of last season with a back injury.

He's back and looking good in early practices.

I am very happy with the job Matt has done for us so far,' Ladach said. "He is solid in all aspects of the game. He has

king roles are Dan narte Mills and Matt Deacon.

Ladach admits the offense is loaded with talent that is geared to passing, especially with Kris Baumgardner returning to the receiving role.

"Wide Receiver is a strength for us again this season," Ladach said. "Kris Baumgardner is one

around.

The running game will be carried by a huge committee. In the mix at fullback are Jake Weddle. Pat Keady and Joe Hrika. Brett Smith, Kyle Galdes and Darius Whitlow are competing for carries

All good running games come

final stretch of practices

The special teams will get an overhaul with the graduation of kicker-punter Max Bojovic leaving. Jake Robideau has the early lead on the kicking spot, but Kyle Hnatiuk, Dan Mills and Pat Keady are all in the mix. Hnatiuk has the lead for the punting posithe defense, making for a patchwork line. Linebacking tackling maniac Greg Hasse is also gone. leaving the defense with some huge holes to fill

Ladach isn't worried about the past. He wants his team to take an aggressive approach all year

"We are not going to sit back

continued on 3

Teeters takes over rebuilding Northville volleyball program

By Jeff Theisen RECORD SPORTS WRITER

Northville volleyball is in a rebuilding stage as new head coach Tom Teeters takes over the program. The Mustangs return just four

players from last year's divisionwinning team.

Back are Shelby Temple, Claire Wixted, Kelly Maise and Elizabeth Foucher.

Though the team is thin on returning starters, they fill an array of spots on the floor.

Foucher will be the libero, Temple will set, Maise returns as one of the most talented outside hitters and Wixted will also provide a presence at the net.

With only three seniors on the team, the future is in the works for the Mustangs. The Mustangs will carry six juniors and three sophomores on the roster.

Teeters said he will keep the style of play as simple as possible until he can get to know the personnel better.

Goals will be to try and finish in the middle of the pack or in the upper-tier of the conference.

The conference will be loaded with several powerhouse teams. In the division is Novi, which finished in the final four at state last year, and fellow KVC pow-



Photo by JOHN HEIDER Northwile Record

Mustang Claire Wixted pops a shot over the net during Northville's playoff game against Canton.

erhouse South Lyon. Former WLAA members Livonia Stevenson and Salem are in the division along with South Lyon East, a new school which will

have varsity sports for the first year

> jtheisen@gannett.com (248) 349-1700, ext. 104

Mustangs enter a loaded Central Division

By Jeff Theisen SPORTS WRITER

Things go from tough to tougher for the Northville girls swimming program.

Last year, the Mustangs won their division before finishing second to Livonia Stevenson at the WLAA meet

The two now are in the same Central Division of the KLAA But if that wasn't enough, two of the best teams from the KVC are also in the division

Stevenson finished second in the league and was followed by South Lyon in third Northville finished a very respectable fifth, with Novi placing 11th. Salem didn't crack the top 20 at state. but still managed to score 16 points at state.

All of these teams will be in a

continued on 3



Photo by JOHN HEIDER/Northwile Record

The Northville High School swim team pauses in swimming laps during a recent practice.

Football

Cross Country Aug. 23

Sept. 6

Sept. 9

Sept. 12

Sept 16

Sept. 20

Sept. 23

Sept. 30

Oct. 4

0ct. 7

Oct. 14

Oct. 18

Oct. 25

Nov. 1

Girls Golf

Aug. 13

Aug. 14

Aug. 18

Aug. 25

Sept. 11

Sept. 12

Sept. 15

Sept. 17

Sept. 19

Sept. 20

Sept. 22

Sept. 24

Sept. 26

Sept. 29

Oct. 1

Oct. 3

Oct. 7

Aug. 28	Pinckney	Home	7 p.m.
Sept. 5	Chelsea	Away	7 p.m.
Sept. 12	South Lyon	Home	7 p.m.
Sept. 19	S. Lyon East	Away	7 p.m.
Sept. 26	Stevenson (homeco	ming)Home	7 p.m.
Oct. 3	Salem	Áway	7 p.m.
Oct. 10	Novi	Home	7 p.m.
Oct. 17	WLAA crossover	Home	7 p.m.
Oct. 24	WL Northern	Away	7 p.m.

Dexter Invite (girls only) Away

Away 9:30 a.m.

Home 3:50 p.m.

Away 4:30 p.m.

Home 5:35 p.m.

Away 4:30 p.m.

Away 9 a.m. Away 4:30 p.m.

Home 4:30 p.m.

Away 8:30 a.m.

Away 8:30 a.m.

Away 9:30 a.m. Away 9 a.m.

Home 3:30 p.m.

Away 3:30 p.m.

Home 3:30 p.m.

Away 3:30 p.m.

Away 1:30 p.m.

Away 3:30 p.m.

Away 3:30 p.m.

Home 3:30 p.m.

Away 3:30 p.m.

Home 3:30 p.m.

Home 3:30 p.m.

TBA

Away

Away

Away

Away

Away

Away

MIS Speedway

TBA

TBA

TBA

TBA

TBA

TBA

Noon

Oct. 10 Reg

Oct. 17-18 Stat

Boys Soccer

Aug. 22

Aug. 23

Aug. 26

Sept. 2

Sept. 4

Sept. 8

Sept. 9

Sept. 11

Sept. 16

Sept. 18

Sept. 19

Sept. 23

Sept. 26

Sept. 29

Sept. 30

Novi

Canton

South Lyon

S. Lyon East

South Lyon Invite

Salem

Novi

MSU Invite

CC Invite

South Lyon

S. Lyon East

Stevenson

Regionals

State Finals

Division Meet

Conference Finals

Tavers City Invite

Tavers City Invite

Seaholm Invite

Brighton Invite

AA Pioneer

South Lyon

S. Lyon East

Stevenson

South Lyon

Stevenson

S. Lyon East

Conference Tourn.

Salem

Novi

Grosse lle Invite

Salem

Novi

Portage Central

Northville Mustangs



							Nov. 8 Nov. 13 Nov. 18 Nov. 21-22
							Volleyba l Aug. 26
Regionals	Away	TBA	Oct. 2	Stevenson	Home	7 p.m.	Sept. 6
8 State Finals	Away	TBA	Oct. 6	Conference crossover	Home	7 p.m.	Spet. 20
			Oct. 8	Association crossover	Home	7 p.m.	Sept. 23
ccer			Oct. 13	District	Away	TBA	Sept. 25
Country Day Invite	Away	TBA					Sept. 30
Country Day Invite	Away	TBA	Tennis				Oct. 2
Churchill	Home	7 p.m.	Aug. 19	 Port Huron Invite 	Away	TBA	Oct. 6
Salem	Home	7 p.m.	Aug. 26	Home quad	Home	8 a.m.	Oct. 9 Oct. 11
Novi	Away	7 p.m.	Sept. 6	Grand Blanc	Away	TBA	Oct. 14
Dearborn	Home	7 p.m.	Sept. 8	Salem	Home	4 p.m.	Oct. 16
South Lyon	Home	7 p.m.	Sept. 10	Novi	Away	4 p.m.	Oct. 18
S. Lyon East	Away	7 p.m.	Sept. 12	South Lyon	Home	4 p.m.	Oct. 21
Stevenson	Away	7 p.m.	Sept. 13	Troy High quad	Away	8 a.m.	Oct. 23
Salem	Away	7 p.m.	Sept. 15	S. Lyon East	Away	4 p.m.	Oct. 28
Saline	Home 5	5:30 p.m.	Sept. 17	Stevenson	Away	4 p.m.	Oct 30

00000	LIVII J	ringy	Q Q.(11,
Sept. 29	Stevenson	Home	4 p.m.
Oct. 3	Conf. crossover	Home	4 p.m.
Oct. 9	Regional	Away	TBA
	8 State Finals	Away	TBA
Girls Sw	Imming		
Aug. 28	AA Huron Invite	Away	Noon
Sept. 11	WL Northern	Home 6	:30 p.m.
Sept. 18		Home 6	:30 p.m.
Sept. 25			:30 p.m.
Sept. 27			Noon
Sept. 30	Churchill		:30 p.m.
Oct.7	Canton	6:30 p.m.	
Oct. 9	S. Lyon East		:30 p.m.
Oct. 11	MISCA Meet		TBA
Oct. 16	Stevenson	Away 6	:30 p.m.
Oct. 23	Conf. crossover		:30 p.m.
Nov. 6	Division meet	Away	
Nov. 8	Conf. finals	Away	TBA
Nov. 13	Last Chance		:30 p.m.
Nov. 18	MHSAA diving	Away	TBA
	2 State Finals	Away	TBA
1104. 21-2	C Grand I mana	Anay	104

Away

8 a.m.

Sept. 27

Holly

				Volleyba	11		
				Aug. 26	Saline Invite	Away	8 a.m.
Oct. 2	Stevenson	Home	7 p.m.	Sept. 6	Berkley	Away	9a.m.
Oct. 6	Conference crossover	Home	7 p.m.	Spet. 20	K-zoo Central	8:30 a.m.	
Oct. 8	Association crossover	Home	7 p.m.	Sept. 23	Salem	Home	7 p.m.
Oct. 13	District	Away	TBA	Sept. 25	Novi	Away	7 p.m.
		· ···- ·		Sept. 30	South Lyon	- Home	7 p.m.
Tennis				Oct. 2	S. Lyon East	Away	
Aug. 19	Dort Uuron Imite	A	TOA	Oct. 6	Stevenson	Away	7 p.m.
Aug. 19 Aug. 26	Port Huron Invite	Away	TBA	Oct. 9	Salem	Away	7 p.m.
	Home quad Grand Blanc	Home	8 a.m.	Oct. 11	MEGA vs. KLAA	Home	8:30 a.m.
Sept. 6		Away	TBA	Oct. 14	Novi	Home	7 p.m.
Sept. 8	Salem	Home	4 p.m.	Oct. 16	South Lyon	Away	7 p.m.
Sept. 10 Sept. 12	Novi South Luon	Away	4 p.m.	Oct. 18	AA Pioneer invite	Away	8:30 a.m.
Sept. 12	South Lyon	Home	4 p.m.	Oct. 21	S. Lyon East	Home	7 p.m.
Sept. 15 Sept. 15	Troy High quad	Away	8 a.m.	Oct. 23	Stevenson	Home	7 p.m.
	S. Lyon East	Away	4 p.m.	Oct. 28	Conf. crossover	Home	7 p.m.
Sept. 17	Stevenson	Away	4 p.m.	Oct. 30	KLAA crossover	Home	7 p.m.
Sept. 19	Salem	Away	4 p.m.	Nov. 1	Wat. Kettering invite	e Away	8:30 a.m.
Sept. 22	Novi South Luce	Home	4 p.m.	Nov. 6	District	Away	TBA
Sept. 24	South Lyon	Away	4 p.m.				
Sept. 26	S. Lyon East	Home	4 p.m.				

			1												
Football Aug. 28	Milford	Home	7 p.m.		No	•	X	7:1	dca	40		Sept. 19 Sept. 20	S. Lyon East AA Pioneer Invite	Home 8 a.m.	4 p.m.
Sept. 5	Walled Lk. Central	Away	<u>7</u> p.m.									Sept. 22	Northville	Away	4 p.m.
Sept. 12	S. Lyon East	Home	7 p.m.		TIN	V II		╯▁▋▁▋	ulu	LJ		Sept. 24	Salem	Home	4 p.m.
Sept. 19	Salem	Away	<u>7</u> p.m.									Sept. 26	Liv. Stevenson	Away	4 p.m.
Sept. 26	South Lyon	Home	7 p.m.									Sept. 27	Novi Invite		1:30 a.m.
Oct. 3	Liv. Stevenson	Away	7 p.m.									Sept. 29	South Lyon	Away	4 p.m.
Oct. 10	Northville	Away	7 p.m.									Oct. 4	Conference Champ	Home	TBA
	LAA Crossover	Home	<u>7</u> p.m.					18 A. A.							
Oct. 24	Pinckney	Home	7 p.m.		•							Girls Sw	limming		
												Sept. 11	Marian	Home	6 p.m.
Cross Co	ountry											Sept. 13	Lakerinvite	Away	9 a.m.
Aug. 23	South Lyon Invite	Away	9:30 a.m.									Sept. 18	S. Lyon East	Away	6 p.m.
Sept. 9	S. Lyon East	Away	4 p.m.									Sept. 25	Northville	Home	6 p.m.
Sept. 12	Spartan Invite	MSÚ	TBA									Oct. 2	Salem		:30 p.m.
Sept. 13	WL Western Invite W	illis Park	9 a.m.									Oct. 9	Stevenson	Home	6 p.m.
Sept. 16	Northville	Home	5 p.m.									Oct. 23	Crossover	Home	TBA
Sept. 19	Anchor Bay Invite (bo	ivs only)	Áway									Nov. 6	Conference Meet	Away	TBA
4:30 p.m.	•											Nov. 8	Conference Champio	nshipAway	
Sept 23	Salem	Away :	4:25 p.m.									Nov. 18	Regional Dive	Away	TBA
Sept. 30	Liv. Stevenson' '	Home	4:25 p.m. 4:25 p.m.	1,11,1	11- I				1. 1. 1. 1. 1. 1. 1. 1. 1. 1. 1. 1. 1. 1	in Nil St	Service States	Nov. 21-2	2 State Finals	Away	WINSBA.
Oct. 4	Oak. County Kensingt	ton - Poss	somʻ	J	· · · · · · · · · · · · · · · · · · ·				· · · · · ·			Calle A	CALLER STREET	1	1227.2.2
Hollow	TBA											Volleyba	11		
Oct. 7	South Lyon		6:10 p.m.									Aug. 23	Guli Lk. Invte	Away	8 a.m.
Oct. 11	Gabriel Rich. Invite (g	jiris only)	Away	Sept. 26	Northville	Away	3 p.m.	Sept. 23	Northville	Away	7 p.m.	Aug. 26	Novi quad	Home	
1 p.m.				Sept. 29	Salem	Home	3 p.m.	Sept. 25	Salem	Home	7 p.m.	Sept. 6	Tourn. of Champs Gr		5 p.m. 8 a.m.
Oct. 14	KLAA Central	Away	4 p.m.	Oct. 1	Liv. Stevenson	Away	3 p.m.	Sept. 30	Liv. Stevenson	Away	7 p.m.	Sept. 0 Sept. 20	U-M Dearborn Tourn		9 a.m.
Oct. 18	KLAA Conference	Away	10 a.m.	Oct. 3	South Lyon	Away	3 p.m.	Oct. 2	South Lyon	Away	7 p.m.	Sept. 20 Sept. 23	S. Lyon East	Away	
Oct. 25	Regional	TBĂ		Oct. 7	KLAA Conf.	Away	TBA	Oct. 6	Conference Champ	Home	7 p.m.	Sept. 25 Sept. 25	S. Lyon East Northville	Away	7 p.m. 7 p.m
Nov. 1	States Mich. Int. Sp	beedway	TBA	Oct. 9	Regional	Away	TBA	Oct. 8	League Champ	Home	7 p.m.	Sept. 25 Sept. 30	Salem	Home	7 p.m. 7 p.m
								Oct. 10	Plymouth		i:30 p.m.	Oct. 2	Liv. Stevenson	Away	7 p.m. 7 p.m
Girls Gol	f			Conno-								Oct. 2 Oct. 7	South Lyon	Home	7 p.m. 7 p.m
Aug. 13	Traverse City Tourn.	Away	TBA	Soccer	A.A. 1. June 10	Lla es -	7	Tonale				Oct. 9	S. Lyon East	Home Home	7 p.m. 7 p.m
Aug. 13	Traverse City Tourn	Away Away	TRA	Aug. 18	AA Huron	Home	7 p.m	Tennis	Dashastas (n. 41		0	001.9	S. LYON EdSt Madanna Tourn Dhum		7 p.m.

7 p.m.

7 p.m.

7 p.m.

Away 5:30 p.m.

Home

Away

Home

Aug. 18 M Sept. 12 S Sept. 15 M Sept. 17 S Sept. 19 L Sept. 20 G Sept. 22 S	Traverse City Tourn. Milford Invite S. Lyon East Northville Salem Liv. Stevenson Grosse I/e Invite South Lyon	Home 3 Away 3 Home 3 Away 1:30	3 p.m. 3 p.m.	Aug. 20 Aug. 22 Aug. 25 Sept. 2 Sept. 4 Sept. 9 Sept. 11 Sept. 16	Rochester Brighton Canton S. Lyon East Northville Salem Liv. Stevenson South Lyon	Home Home Away Home Away Home Home	7 p.m. 7 p.m. 7 p.m. 7 p.m. 7 p.m. 7 p.m. 7 p.m. 7 p.m. 7 p.m.	Aug. 19 Aug. 26 Sept. 8 Sept. 8 Sept. 10 Sept. 12 Sept. 13 Sept. 15		Away Home Home Away Away	8 a.m. :30 a.m. 4 p.m. 4 p.m. 4 p.m. 4 p.m. 8 a.m. 4 p.m.	Oct. 11 Oct. 14 Oct. 16 Oct. 21 Oct. 23 Oct. 28 Oct. 30 Nov. 3	Madonna Tourn Plyr Northville Salern Liv. Stevenson South Lyon KLAA Champ. KLAA Champ. Districts	Away Home Away Away TBA TBA	:30 a.m. 7 p.m. 7 p.m. 7 p.m. 7 p.m. 7 p.m.
Sept. 22 S			3 p.m.	Sept. 16		Home Home Home	7 p.m. 7 p.m. 7 p.m.	Sept. 13 Sept. 15 Sept. 17	W. Bloomneid Invite Liv. Stevenson South Lyon	Away Home Home	8 a.m. 4 p.m. 4 p.m.			TBA	

FootballAug. 29Det. SouthesternHome7 p.m.Sept. 5OpenSept. 12London St. Thom. AquinasHome 7 p.m.Sept. 20Brother Rice at Southfield Lathrup7 p.m.Sept. 28DeLaSalle (Boys' Bowl) Home1 p.m.Oct. 4OL St. Mary'sAway1 p.m.Oct. 11Notre Dame PrepHome7 p.m.Oct. 18Divine ChildHome7 p.m.Oct. 25Prep BowlFord FieldTBACross CountryAug. 23Lansing CC InviteAway10 a.m.Sept. 6West Bloomfield InviteKensington Park	Catholic Central Shamrocks	Sept. 2Divine ChildAway 5:30 p.m.Sept. 5DeLaSalleHome 7:30 p.m.Sept. 9Brother RiceHome 7:30 p.m.Sept. 11RochesterAway 7 p.m.Sept. 16U-DAway 7:30 p.m.Sept. 19Divine ChildHome 7:30 p.m.Sept. 23DeLaSalleAway 7 p.m.Sept. 24DeLaSalleAway 7 p.m.Sept. 25Brother RiceAway 5:30 p.m.Sept. 26Brother RiceAway 5:30 p.m.Oct. 1OL St. Mary'sAway 4 p.m.Oct. 3AA PioneerAway 7 p.m.Oct. 6CHSL PlayoffsTBAOct. 10Liv. FranklinHome 7 p.m.
Sept. 0West Bloomled Invitexensington Park10:30 a.m.Sept. 8Brother Rice Marshbank Park 4:15 p.m.Sept. 13Holly InviteSept. 15U-DCass Benton 4:15 p.m.Sept. 20CC InviteCass Benton 11:30 a.m.Sept. 27Haslett InviteAway9 a.m.Oct. 4Oak. County Champ.Kensington Park10:30 a m.Oct. 6DeLaSalle, St. Mary'sMarshbank Park4:15 p.m.Oct. 11Sturgis InviteAwayNoonOct. 18CHSL Champ.Stoney GreekTBAOct. 24Redford Union OpenCass Benton 4 p.m.Oct. 25RegionalTBANov. 1StatesMich. Int. SpeedwayTBA	Soccer Aug. 21 St. Mary's Home 7 p.m. Aug. 28 Clarkston Away 7 p.m. Aug. 23 Salem Tourn. Home 7 p.m. Aug. 30 U-D Home 1 p.m.	TennisAug. 16Forest Hills C. InviteAway9 a.m.Aug. 20Det. Country DayHome4 p.m.Aug. 23Romeo InviteAway8:30 a.m.Sept. 5Grosse Pt. SouthHome4 p.m.Sept. 6Essexville Garber HS Tourn. Away9 a.m.Sept. 8U-DHome4 p.m.Sept. 11AA HuronAway8 a.m.Sept. 13Saline Tourn.Away8 a.m.Sept. 15Brother RiceAway4 p.m.Sept. 15Brother RiceAway4 p.m.Sept. 17Troy HighHome4 p.m.Sept. 20CC InviteHome8 a.m.Sept. 22DeLaSalleAway4 p.m.Sept. 25SalineHome4 p.m.Sept. 25SalineHome4 p.m.Oct. 4CHSL Tourn.Away8 a.m.Oct. 10RegionalsAwayTBAOct. 17-18State FinalsTBA

WEB EXTRA! GAME UPDATES AT HOMETOWNLIFE.COM PHOTOS • SCORES • VIDEOS • SPORTS SCHEDULES • STORY CHAT



Mustang team captain Jessica Weber swims during an August practice at Northville High.

Swimmers enter tough Central Division

continued from front

monster Central Division. "Whoever wins that division is going to be one of the top teams in the state," Northville head coach Brian McNeff said. "Probably whoever finishes second or third will still have good teams."

But McNeff isn't backing down from the tough schedule. He just looks at it as good preparation for the final meet.

"In order to be the best you have to beat the best," he said. "It's right there in front of us. We don't have to go to big meets to see quality competition, it's right there in front of you." McNeff has reason to think big with his team with the returning of state-experienced Jessica Weber, Sam Curry, Becca Myers, Ashley Filipowicz and Kelly Burford.

Weber has been the standout in practices, but McNeff said there is one big difference from last year.

"It's going to be a different type of team from last year," he said. "We'll have some top swimmers, but if we're going to win meets, it's going to be because of our depth. That's something that we definitely improved on."

À lot of the depth comes from a large freshman turnout. Twenty

BY THE NUMBERS

COACH: Brian McNeff, second year

LAST YEAR: Won division, second in conference, fifth at state

RETURNEES: Jessica Weber, Sam Curry, Becca Myers, Ashley Filipowicz, Kelly Burford

of the 65 girls on the team are freshmen. "The future of Northville

swimming looks very good." McNeff said. While depth appears to be one of the biggest strengths of the team, McNeff said the team is strong in freestyle and butterfly. But more than anything, he's

looking to see how the girls look outside of inter-team competition.

"I'm very excited," McNeff said. "It's going to be great to see how they respond in meets. I think they're going to be ready to co."

go." The season starts noon today for the Mustangs at the Ann Arbor Huron Invite. They won't have another meet until Sept. 11.

> jtheisen@gannett.com (248) 349-1700, ext. 104



Sam Curry swims for the Northville Mustangs during a mid-August practice in the high school's pool.

FOOTBALL

continued from front

him calling our defense." The line has one returnee in Adam Fuhrman. Mark Merlo will move up from the linebacking position. Stepping into bigger roles will be Derrick Burrell and John McNamara.

The linebacking spots will have a new look without Hasse and others being moved around. Ladach knows he cannot replace a tackling machine like Hasse, but he's looking for help from every position to make the defense better as a whole.

Moving in behind the line are Dan Stern, Kyle Buran, Keady, Josh Pratt, Weddle, Sean Sassaman, Chris Ciric, Scott Tomsa and Gerblick.

The defensive backs were one of the stronger positions last year, and Ladach sees much of the same this year.

Baumgardner returns as a three-year starter to the secondary. Hrika, Matt Deacon and Anthony Sergi are in the mix for the secondary.

Sports Shorts

Northville Athletic Boosters Club family pass

For \$75, a family can attend all regular season Northville games. All proceeds will go to NHS sports teams.

Make checks payable to Northville Athletic Boosters Club/NHS Pass, 22583 Fuller Drive, Novi, MI, 48374. List names of all family members requiring a pass (immediate family only) along with ages to the above address with a selfaddressed stamped envelope.

Any questions, please call Maureen Owen at (248) 348-0075.

Northville winter basketball leagues

The Northville Parks and Recreation Department will begin accepting player registrations for resident/school district residents from Sept. 3-26 (or until leagues fill) for kids entering third through eighth grades. Non-resident registration starts Sept. 10-26 (if there are openings). A \$20 late fee is due after Sept. 26. Residents \$105, school district residents \$110 and non-residents \$115,

Call the Northville Parks and Recreation Department at (248) 349-0203 for more information.

Baseball tryout

The Livingston Storm 11U Baseball Team will hold tryouts for the 2009 season. Players

Winning attitudes

Winning is something that can be helped by coaching, but it has to be learned by players. Ladach is adapting the FIST philosophy that Duke basketball head coach Mike Krzyzewski uses with his team and which helped the USA basketball team win the gold medal to help turn things around with the Northville program.

"I believe that there are five keys to becoming a champion: Hard work, doing your best, being tough, never giving up, and competing," Ladach said. "Each key represents one finger of the fist. Any one of those five keys is equally important, but all five of them together can make our team unbeatable.

"The challenge will be to get each and every player on our team to live it."

The challenges begin tonight at home against Pinckney. Both teams finished last year with one win. One team is going to walk away from their season opener by matching last year's win total.

> jtheisen@gannett.com (248) 349-1700, ext. 104

must be born after May 1, 1997. Tryouts are 3-5 p.m. Sept. 14 and 21 at Storm North Field (13667 Highland Rd, Hartland, behind Our Savior Church).

For more information, contact: Mike Cusick at (734) 645-6276 or at mikejcusick@comcast.net.

Flag football

An adult flag-touch football league will begin in Royal Oak. Games will be Monday-Wednesday in September and October. Cost is \$400 a team. The last day to sign up is Aug. 31.

For more information, call Todd at (248) 246-3180.

Novi sports pass

The Novi Athletic Boosters are again selling their All Sports Pass, which entitles entrance to all regular season home games for the entire school year. Cost is just \$50 for individuals or \$140 for a family pass.

Contact Michelle Rydzewski at mrydzewski01@aol com or visit

www.noviathleticboosters.com for more information. The Novi -Athletic Boosters uses the proceeds to support athletics at the Novi High School and Novi Middle School.

Send Sports Shorts to sports writer Jeff Theisen at jheisen@gannett.com.

Good Luck to the Northville Mustangs



from these Area Businesses

ANIMAL GLAMOUR 43287 Seven Mile Rd. Northville (248)305-9805

ANOTHER WAY PREGNANCY CENTER 33100 Grand River, Farmington Free Pregnancy Test (248)471-5858

BAILEY & SHAMOUN INTERIORS Open Mon.-Sat. 10am-5pm 767 Doheny Dr. Northville (248)380-7898

CASSEL'S FAMILY RESTAURANT 43003 W. Seven Mile Northville (248)348-1740

CASTERLINE FUNERAL HOME www.casterlinefuneralhome.com 122 W. Dunlap St. Northville (248)349-0611 CENTER STAGE DANCE www.dancingcenterstage.com 43334 Seven Mile Rd, Suite 250 Northville (248)380-1666

CHARLEY'S DELI & GRILLE 16873 Haggerty Northville (734)420-1600

COMMUNITY FINANCIAL 400 E. Main St. Northville (734)453-1200 ext. 3001

CONSIGNMENT CLOTHIERS 42949 Seven Mile Highland Lakes Shopping Center Northville (248)347-4570

COPY-BOY PRINTERS Full Service Printing, Banners & Signs 342 E. Main St. (at Griswold) Northville (248)349-3730 DAVIS AUTO CARE Complete Car Care ASE Certified Techs 807 Doheny, Northville (248)349-5115

DEALERS RESOURCES INC. 660 Griswold Northville (248)344-4800

DONALD L. SAMHAT PC 115 N. Center, Suite 204 Northville (248)349-8560

EDWARD'S CAFE & CATERER 115 E. Main Northville (248)344-1550

FIRST PRESBYTERIAN CHURCH OF NORTHVILLE 200 E. Main St. Northville (248)349-0911

> GENITTI'S 108 E. Main St. Northville (248)349-0522 www.genittis.com

GOOD TIME PARTY STORE & CUSTARD TIME 567 Seven Mile Rd. Northville (248) 349-1477

GUERNSEY FARMS DAIRY 21300 Novi Rd. Northville (248) 349-1466

HAMLET'S FOOD, BEER, WINE & LIQUOR 1051 Novi Rd. Northville (248)349-0255

> INCH MEMORIALS 580 S. Main St. Northville (248)349-0770

INSURANCE EXCHANGE 670 Griswold Northville (248) 349-1122

JACK'S BARBER SHOP 111 E. Dunlap Northville (248)348-4147 JEFFREY B JAGHAB D.D.S. STEPHANIE JAGHAB D.D.S. www.jaghab.com (248)349-2750

KELLY & KELLY P.C. ATTORNEYS 422 E. Main Northville attorneykelly@hotmail.com (248)348-0496

LAURIE TOOMAJANIAN DDS & PHAMARI BOWERS DDS 201 E Main St. Northville (248)348-6780

LISA BEYER-STATE FARM INSURANCE AGENCY 43027 Seven Mile Rd., Northville www.lisabeyer.com (248)347-4480

MAIN STREET BANK 133 W. Main St. Northville (248)449-3700 www.mainstreetbank.net



HT00429454



The Northville soccer team shows off the trophy team it collected at the Country Day Invite.

Photos submitted by Michael Kolbow

COUNTRY DAY CHAMPS AGAIN

Mustang golfers claim top spot at 22team Brighton Invite; Alicia Weber medals

By Jeff Theisen SPORTS WRITER

The Northville soccer team outscored the opposition 1-0 in winning the Country Day Invite for the fifth year in a row.

The Mustangs beat Farmington 4-0, Lahser 2-0 and West Bloomfield 4-0.

Scoring against Farmington were Alex Marilley (2), Dave Hammond and Doug Beason. Netting goals agiant Lahser

were Beason and Max McHbgh In the finals, Latif Alashe and Beason tallied goals in the first half. Natee Hrivnak and John Donikian scored in the second half.

"The boys played very well in the finals," head coach Henry Klimes said, "They were a little off in the first two games." Girls Cross Country The Northville girls cross country team placed fourth of nine teams Saturday at the South Lyon Invite.

Ann Arbor Pioneer won the meet with 49 points, followed by Stevenson with 76, Canton with 80 and Northville with 85.

Leading the Mustangs was freshman Gina McNamara in fourth at 20:49. Stephanie Hamel was next in 13th (21:29), followed by María Rocco (19th, 21:55), Amy Baditoi (21st, 22:03) and Emily Sklar (28th, 22:47).

"McNamara had a great first high school race running the same time as

graduate Jenny Murphy ran last year," head coach Nancy Smith said. "Both Hamel and Baditoi improved from last seasons time at the same course."

Bovs Cross Country

The Mustangs finished fourth of 10 teams at Saturday's South Lyon Invite.

Novi won the meet with 66 points, followed by Bedford with 87, Canton with 99 and

Northville with 108. Jack Dalton led the Mustangs with a 10th-place finish in 17:09. The other top finishers for the Mustangs were Frank Griffiths (15th, 17:27), Jeff Girbach (18th, 17:38) and Corey Smetana (28th, 18:00).

"Jack Dalton, Frank Griffiths and Jeff Girbach were 1, 2, and 3 for us,

and they all ran solid times," head coach Chris Cronin said. "Cory Smetana was probably our best preformance on the day.

"The senior posted his career best time (18:00) and looks to be reasdy to fill the gaps left by our last year's senior class."

Golf


The Northville golf team collected top honors at the 22-team Brighton Invite on Monday. Alicia Weber won medalist by

firing a 69. Adding to the team score of

335 were Joanne Weber with an 88 and Stephanie Sakorafis and Amy Bernstein with 89s. This was Northville's 16th

year at the tournament and the first time the Mustangs have claimed the title.

> jtheisen@gannett.com (248) 349-1700, ext. 104



Senior captain Latif Alashe (left front) gets congratulated after scoring a goal.



Good Luck to the Northville Mustangs



from these Area Businesses

MARGO'S OF NORTHVILLE SALON & SPA 141 E Cady Northville (248)348-9130

> MARQUIS THEATRE 135 E. Main St Northville (248)349-8110

MILLER CHIROPRACTIC CENTER 41074 Seven Mile Rd Northville (248)348-3500

> NORTHVILLE CANDLE & GIFTS 124 N. Center St Northville (248)380-7059

NORTHVILLE CHAMBER OF COMMERCE 195 S. Main St. Northville (248)349-7640 NORTHVILLE COLLISION 700 Doheny Northville (248)349-1090

NORTHVILLE CROSSING FAMILY RESTAURANT 18900 Northville Rd Northville (248)348-4220

NORTHVILLE FAMILY MEDICAL CENTER 42931 W 7 Mile Rd. Northville (248)348-8700

NORTHVILLE LOCKSMITH *Mention this ad for 10% off* Northville (248)348-1856

NORTHVILLE SADDLERY 200 S. Main St., Ste. C Northville www.northvillesaddlery.com (248)349-7388 NORTHVILLE WATCH & CLOCK 132 W. Dunlap Northville (248)349-4938

PARMENTER'S NORTHVILLE CIDER MILL 714 Baseline Rd., Northville northvillecider.com (248)349-3181

PAUL CLANCY D.D.S. 41620 Six Mile Rd, Suite 101 Northville (248)349-3660

PEAR-APHERNALIA, INC. 184 E. Main St. Northville (248)596-1430

> PHIL'S 76 SERVICE 19340 Gerald Ave. Northville (248)349-2550

PIZZA CUTTER 340 N. Center Northville (248)348-3333 POISE PILATES 186 E. Main St. Ste 301 Northville poise-pilates.com (248)349-3100

POOLE'S TAVERN 157 E. Main Northville (248)349-1715

RUNNING FIT 17783-C Haggerty Rd. Northville (248)380-3338

SALON INNOVATIONS 201 S. Center St. Northville (248)449-1966

SHEPARD INSURANCE AGENCY 33305 W. 7 Mile Rd. Livonia, MI (248)349-1317

STAMPEDDLER PLUS MEMORIES 145 N. Center Northville (248)348-4446 THE BEE'S KNEES 141 E. Main St. Northville (248)347-6718

TRADER TOM'S TOBACCO SHOP 43249 W 7 Mile Rd. Northville (248)348-8333

TUSCAN CAFE www.thetuscancafe.com 150 N. Center St. Northville (248)305-8629

UTOPIA SALON & SPA 170 E. Main St. Northville www.myutopiasaton.com (248)465-7700

WAGON WHEEL RESTAURANT 212 S. Main Northville (248)349-8686

HT00429455



IN YOUR VOICE: Join in discussing our stories online at hometownlife.com

Cal Stone, editor (248) 349-1700, ext. 113 cstone@gan.nett.com

FOOD FOR THOUGHT

Thursday, August 28, 2008 hometownitie com fax: (248) 349-9832

JAUC Pico De Galio Shrimp & Avocado Salad FAMILY FEATURES ummer is time for barbecues, block parties, picnics and fun SUMMER with family and friends. For your entertaining, it's easy to liven up summer menus with fresh and flavorful salads. And salsa is the secret ingredient that can make any salad saucy and delicious. Salsas can be used for any part of your summer party menu – appetizers, salads, as a dressing for salads, or as part of main dishes. Salsa also is perfect as a marinade that can take your grilling from good to gourmet. It's a quick and easy way to add flavor and tenderize meats. Tequila Lime Vinaigrette SALADS Brush salsa on top of your grilled chicken, pork, seafood, shrimp, ground beef and steak, then add to your favorite salad. There are so many flavors to choose from that greens will never be ordinary again. Pico De Gallo Shrimp ""Stateds are easy to make, even at the last minute, and they're a great . & Avocado Salad • • • • way to bring refreshing flavor to the table without weighing you down. Enjoy a little summer adventure by trying a new salsa flavor to spice Prep: 10 minutes Cook: 10 minutes up your salads and wow family and friends. Makes: 4 servings

For more creative summer recipes and serving suggestions using Pace Picante sauce and the new specialty salsas featuring fresh, authentic ingredients, visit the Pace Web site at www pacefoods com

Grilled Chicken Salad Prep: 10 minutes

Cook: 15 minutes Makes: 4 servings

cup Pace Picante Sauce tablespoons vegetable oil

- 1 tablespoon lime juice
- 1/4 teaspoon garlic powder or 2 cloves garlic, minced
- 4 skinless, boneless chicken breasts
- 1/2 teaspoon chili powder
- 6 cups mixed salad greens torn in bite-size pieces
- 1 can (about 16 ounces) black beans, rinsed and drained
- 2 medium oranges, peeled and sliced
- 2 green onions, sliced
- 1. Mix picante sauce, 2 tablespoons oil, lime juice and garlic powder.
- 2. Sprinkle chicken with chili powder. Brush with remaining oil
- Grill chicken 15 minutes or until done, turning once. Slice chicken into strips.
- Place salad greens on 4 plates. Top with chicken, beans and oranges. Sprinkle with onions and pour picante sauce mixture over all.



Tequila Lime Corn & Bean Salad

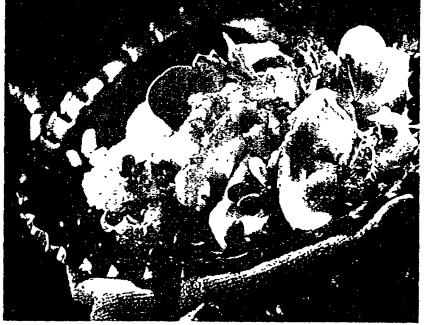
Tequila Lime Corn & Bean Salad

This salad is delicious served with grilled chicken breasts

Prep: 20 minutes

Makes: 5 cups

- 1 cup Pace Tequila Lime Salsa
- 1 large red pepper, diced (about 1 cup)
- 1 cup whole kernel corn
- 1 can (about 15 ounces) black beans, rinsed and drained
- I mango, peeled, seeded and diced (about 1 cup)
- 2 tablespoons chopped fresh cilantro leaves
- Stir the salsa, pepper, corn, beans, mango and cilantro in medium bowl. Serve immediately, or cover and refrigerate until ready to serve.



Grilled Chicken Salad



Salsa Verde Grilled Steak Salad

 Heat oil in 12-inch nonstick skillet over medium-high heat. Add shrimp and cook until they're cooked through, stirring often. Pour off any oil. Add 1 cup pico de gallo and toss to coat.

2 tablespoons canola oil

cups mixed salad greens

Ranch salad dressing

I medium ripe avocado, peeled,

and deveined

Salsa

pound extra large shrimp, peeled

1 jar (16 ounces) Pace Pico De Gallo

seeded and sliced (about 1/2 cup)

 Divide salad greens among 4 bowls. Spoon shrimp mixture over greens and top with avocado slices. Serve with dressing and remaining salsa.

Tequila Lime Vinaigrette

Prep: 5 minutes Makes: 1 1/4 cups

- 1 cup Pace Tequila Lime Salsa
- 1/4 cup olive oil
- 1 tablespoon cider vinegar
- 1/4 teaspoon ground black pepper Mixed salad greens
- Beat salsa, oil, vinegar and black pepper in medium bowl with whisk or fork. Serve over salad greens.

Tequila Lime Shrimp: Toss 1/2 pound hot cooked shrimp and 1/4 cup vinaigrette in medium bowl Serve over hot cooked rice. Serves 2.

Tequila Lime Shrimp Salad: Toss 1/2 pound cold cooked shrimp, 1/4 cup vinaigrette and 4 cups mixed salad greens in large bowl Serve immediately. Serves 2.

Salsa Verde Grilled Steak Salad

Prep: 10 minutes Marinate: 30 minutes Cook: 10 minutes Makes: 4 servings

- 1 pound beef skirt steak
- 1 jar (16 ounces) Pace Salsa Verde
- 8 cups chopped romaine lettuce
- 1/4 cup shredded Mexican cheese blend
- 1/4 cup sliced pitted ripe olives (optional)
- 1/4 cup sour cream (optional)
- Pour 1 cup salsa into shallow nonmetallic dish or resealable plastic bag. Add steak and turn to coat. Cover dish or seal bag and refrigerate for 30 minutes or overnight.
- Lightly oil grill rack and heat grill to medium. Grill steak for 10 minutes or until desired doneness, turning it over halfway through cooking and basting it often with marinade. Throw away any remaining marinade.
- 3. Slice steak diagonally into thin slices. Divide lettuce among 4 bowls. Top each with 1/4 of the steak, 2 tablespoons salsa and 1 tablespoon cheese. Top each with 1 tablespoon olives and 1 tablespoon sour cream, if desired.

)


REGIONAL MARKETPLACE

Local News That Fits Your Life...

Get to know people, places & things to do in your community & more.







Karen's School of Dance takes a great amount of pride in its designation as "Best Dance Studio in Huron Valley," as voted by readers of the Milford Times in the annual People's Choice Awards.

Seriously Fun

Training at Karen's School of Dance begins many career paths

By Sally Rummel SPECIAL WRITER

our dance-loving daughter or son may not make it all the way to ABC-TV's "Dancing with the Stars," but he or she may earn a full-ride dance scholarship to college, perform on a cruise ship or belong to a professional group such as the "Young Americans."

That's the experience related from Karen's School of Dance owner Karen Kern, who has been teaching dance at her own studio in Highland for 24 years.

"Parents don't always realize that there are some very real opportunities and benefits for their children who love to dance," says Kern. "Dancing is different from other disciplines in that there are levels for everyone, depending upon one's skill levels, dedication, etc."

In her 24-year career as a dance teacher and studio owner, Kern has seen hundreds of her students continue on in their own dancing careers, from earning hometown scholarships through the Huron Valley Council of the Arts, to performing in Los Angeles, Chinese and all sum the world.

KAREN'S SCHOOL OF DANCE

1185 S. Milford Road Milford

> Phone 248-887-1807

Web www.danceatkarens.com

"Our mission is to instill self-confidence, self-esteem, discipline, creativity and poise." — Karen Kern

numerous overall Dance of America runners-up.

"I was surprised and honored with the Teacher of the Year' Award," says Kern, whose troupe also earned Top Elite Studio, Top Secondary Studio, as well as numerous choreography awards.



Whether you are dancing for fun or for competition, there's a place

Chicago and all over the world.

"Several of our students have performed with the Michigan State Dance Team and other well-known professional groups," says Kern. "Whether you're looking to pursue a professional career or just 'kove to dance,' there's a place for you at Karen's School of Dance.

Her progressive, technique-based dance programs have earned her students more national awards than any other local studio, while offering a well-rounded, enjoyable dance experience for young people of all abilities.

Students interested in competitive dance may want to audition for the studio's Dance Company, "Dance'Sations," which competes regionally and nationally up to four times per year.

Eighty-four students from Karen's School of Dance performed 100 dance numbers in national competition at the recent Kids Artistic Revue in Panama City, FL from June 28 through July 2, coming home with more placings than any other studio in the entire competition.

Major awards included First Overall Elite Senior Group, First Overall Secondary Group, Best Overall Production, Miss Junior Dance of America Rachel McAuliffe, plus Whether students dance for fun or competition, there are many benefits that result from their time spent in the studio. "Our goal is to instill self-confidence, self-esteern, discipline, creativity and poise," explains Kern.

Karen's School of Dance also takes a great amount of pride in its designation as "Best Dance Studio in Huron Valley," awarded by the Peoples' Choice Awards by The Press & Argus/Milford Times.

It's a commitment to local students that thrills her the most, because she is constantly reminded just how far these young people can go, after "taking their first (dance) steps" at Karen's School of Dance.

Registration is now taking place for Fall 2008, at the studio located at 1185 S. Milford Road. "There's never a registration fee!" says Kern's full-time manager, Maureen "Mo" Hoye, who handles the front desk with receptionist Nancy Moffitt. Registration continues through the month of October.

A new Fitness class is being offered this year for students interested in incorporating both cardio and strength training into their lifestyle.

for you at Karen's School of Dance.

NEW TEACHERS

Three new teachers have joined the staff for the 2008-09 dance year, including:

• Kimberly Kiplow, who specializes in Modern & Jazz dance, as well as all levels of Tap, Ballet, Lyrical, Performance Art/Acting, Yoga/Pilates and Fitness Classes.

• Lawrence Newman, an experienced ballet instructor who has trained and worked with some of the best ballet instructors and choreographers in the U.S.

• Earl Anderson, who has been dancing hip hop for the past 10 years, creating contemporary and innovative choreography.

These three talented instructors join a team of professional teachers that offer a complete program of dance instruction, including Tap, Jazz, Ballet, Pointe, Modern, Predance, Gymnastics, Jazz/Tap Combo, Boys Only and Hip Hop.

A huge studio boasting more than 6,000 square feet await the dancing feet of students in four large, themed dance rooms — ranging from a Parisian backdrop to a Disneytheme for younger students. Each room contains tinted viewing windows.

Parents are invited to wait for their dancer in a specific lobby area designed just for them, watching their child's progress on a closed-circuit TV or through the viewing window.

Dancers awaiting their turn in the studio have their own "homework room," where they can catch up on schoolwork, have a snack, watch TV or use a computer in between classes.

Students attend Karen's School of Dance from Highland, Milford, Novi, White Lake, Davisburg, Holly and Fenton. A total of 140 classes are taught Monday through Saturday during the school year. A Summer Dance Camp hones interested dancers' skills all summer long.

Studio hours are from 10:30 a.m. to 9:30 p.m. Monday through Friday, and 8 a.m. to 2 p.m. Saturday. For more information, call 248-887-1807 or visit their Web site at: www.danceatkarens.com.



ļ

Call 888-366-3742 To Start Your Subscription Today!

f





Limited Time Only • Very Spacious Living **Call for Details & Move-In Specials** (248) 255-3529

的历史

etkinandco.com



4140 Rooms For Rent

MILFORD 3 Br., 1 5 bath 2-car garage central air appliances \$1 025 mp 248-685-8478

NORTHVILLE

\$550 mp ind ut tes 245, 921 7161

MILFORD, LG., Turing Id., horse ranch facing Kensington Park, Kitchen privileges, Non-smoker, Sec, dep, Incl. all chi-tos, 5 mp, mm, mm, \$450 *-s 6 mb mbmu Pet 243 787-1453

GREEN SHEET

Classified

1-888-999-1288

"I will make a difference."

Will you? The daily demand for donated blood is constant. In fact, 38,000 donations are needed each day. If you've never given blood before, now is a great time to start. If you've given before, please give again. Your blood donation could make a lifesaving difference.

Make your appointment today. Visit www.GIVELIFE.org or call 1-800-GIVE LIFE (800-448-3543).



American Red Cross

Together, we can save a life

www.hometownlife.com





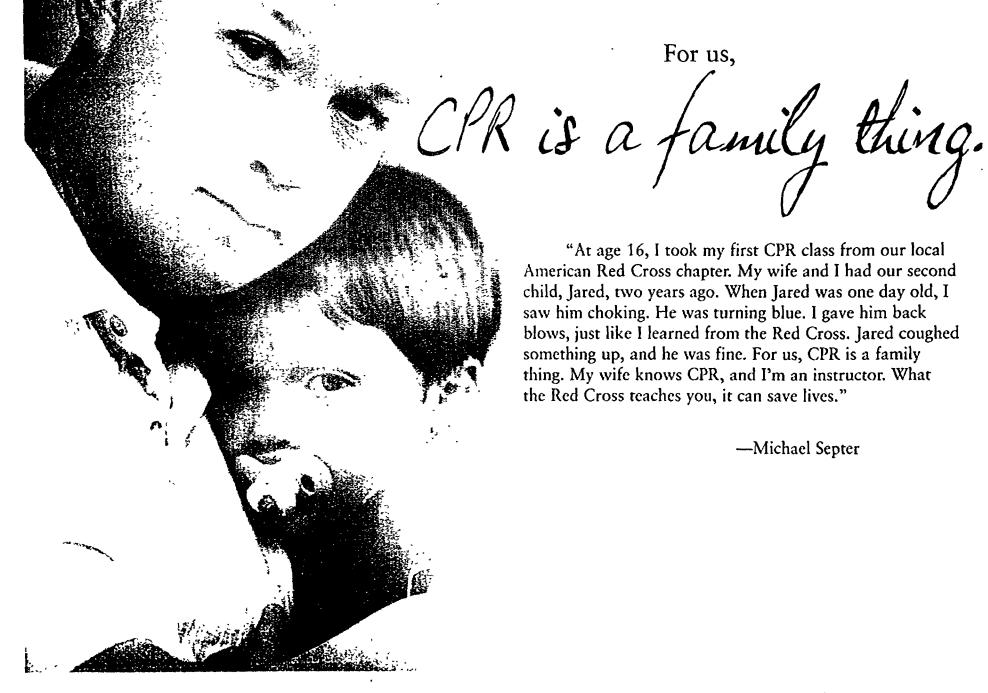
Ą

1.

www.hometewalife.com



For us,



1

"At age 16, I took my first CPR class from our local American Red Cross chapter. My wife and I had our second child, Jared, two years ago. When Jared was one day old, I saw him choking. He was turning blue. I gave him back blows, just like I learned from the Red Cross. Jared coughed something up, and he was fine. For us, CPR is a family thing. My wife knows CPR, and I'm an instructor. What the Red Cross teaches you, it can save lives."

£

-Michael Septer

Your local American Red Cross is people helping every day in this community. From immediate disaster relief to blood collection to lifesaving training, like CPR and first aid, we keep you and your family safe. Please, contact your local American Red Cross chapter to offer your financial support.



Together, we can save a life

Į

www.hometownlife.com Thursday, August 28, 2008-GREEN SHEET EAST (m)

CROSSWORD PUZZLE Notice is hereby airea that 101 Perfect 103 One of the 3 III temper 4 She knew ACROSS 50 Part 2 of Simply Self Storage will, per the judicial lien act, sell at **BRIGHTON ANNUAL** 1 Thieves remark HOUSEWARES SAMPLE 5 Dress down 54 Verbal Marches how to get public auction on September SALE head tems at or below cost. Thurs., Fri., & Sat., 9-10 Accom explosion 104 Anesthetize 2008 on or after 9:30 am 56 Pittsburgh pished 13 English explorer 18 French spa 5 Droop following units. Simply Storage located at 271 105 Fitting player 58 Skirt feature 106 Manuscript 6 Do Anne 5305 Huchlann Way South Lyon, MJ of 1-96 off Larions enc. Lotive Di We reserve the right any bid Terms are 107 Gooly 48178 60 Tanole btwn. Kensington - 8 20 Home on Gomer 108 Field event to refuse any bid 61 "May I Pleasant Valley Exts. cash only at close of auction high interrupt? Follow Bright Signs! 21 A mean 62 Vision -- the 111 David Polikowsky #039 DJ 65 Cookbook fields we Amin 22 "Pygmalion" ohrase 00.... 113 Ballet CANTON Fairway Pines Sub, 685 Highlands, S of Cherry Hall, W of Canton Cir, Aug. 29rok 66 Impressive 23 Start of a lobby movement 115 Overwhelm 68 Calches remark by 30. 8-4om. Children's, house-116 Recruit Gene Perrel cod I Runner hold goods & much more! (23) Adoption 26 On the up personnel 118 Good times frame and up Sebastian 14 Fish-72 Karras or 121 Sari site 124 Rent CANTON 27 Direc FOX MEADOWS SOUTH SUB Seroio Hatey Thurs -Sat, Aug 28-30th, 9am-5pm Canton Center Rd bhim. Ford & Hanford 28 Grazing 73 Part 3 of 127 End of ment remark remark ground 29 Overact 77 Suggestive 80 - Na Na 131 Party 31 Have a present 132 Mynads of Sen 81 Beloved 17 Yarn morigage CANTON moons 133 "Midnight at 32 Become 82 Type of Sub Sale engaged? 34 EMT's skill rccaft Lost - Goods (6366) 85 Maestro theat Canton Glade 36 °LA de Waart (74 ht) Haggerty at Glade blum Cherry Hill & Ford Several Boheme' 86 Fusillade 134 - Ga autho LOST 135 Fight site 88 Khartoum's Qirl. homeowners participating Huge variety - something for 39 Depravity 42 Heavy metal river 136 Room for 33 Tint 90 Hopeless relaxing everyone¹ Furniture, baby case

instrument? 45 Mellow Passe partout 94 Focused 47 Rajasthani rhythm 48 Coach 97 Watchful Parseghan 49 Kayak 98 Part 4 of



44 Be there Rubik? 95 Warning 96 Tivoli's Villa 46 Gets by overhead with "out" 49 Impromptu plastering 51 Author Jong Sarah 97 Ancient 52 Patricia of Iongue 99 Little devils Jewett 8 Pale ourole Hud 100 Bordered on 102 Kreskin's 53 Wild word 10 "Carpe 55 Deck out 11 Turn of 57 Edit a text letters phrase 12 Bother 107 Know-d-ali 59 Duty 61 Menoti utle 108 Yow 13 'Fantasia' character 109 Throw 63 Have thirds forcefully 110 Resort lake and and-chips jourths? 112 Bucolic accompani 64 Cure 14 Memo start 67 - Minoi 115 --- Romeo 117 Actress Sherilyn 119 "Yo" at the 15 Chauvinist 16 Conductor 69 Peg for Paimer 70 Footballer Lynn Library 72 Ooton 120 Move a bit 19 Muse count 24 Snuggle up 25 "The 122 "Blame 74 Martime abbr the Bossa Aeneid 75 Turning Nova point (63 h Actor Bruce 123 Bill of (°63 ha) 30 Jacob's twin 76 Rights gro 77 Part of IRS 35 --- R.der* 125 Every guy is 78 Eliot's (85 film) 137 Marine Bede one 126 Cy Young 92 Jeeves or 37 Neighbor of 79 Fountain leader? 138 Hardware Libya order 38 Kite part 39 Places to 83 Foe 128 Debtor's utem 84 Party hearty letters 86 Walk like a 129 Gov1. DOWN dye agency 130 Beaver or 1 Sports 40 One of "The rooster official 87 Recruit beret 2 Face shape 30

5C

FINISH LINE

89 Heleo of

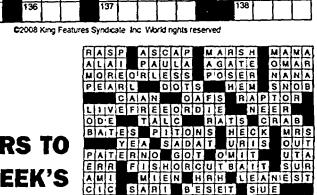
93 Cubist

Troy's mom 91 Wrath

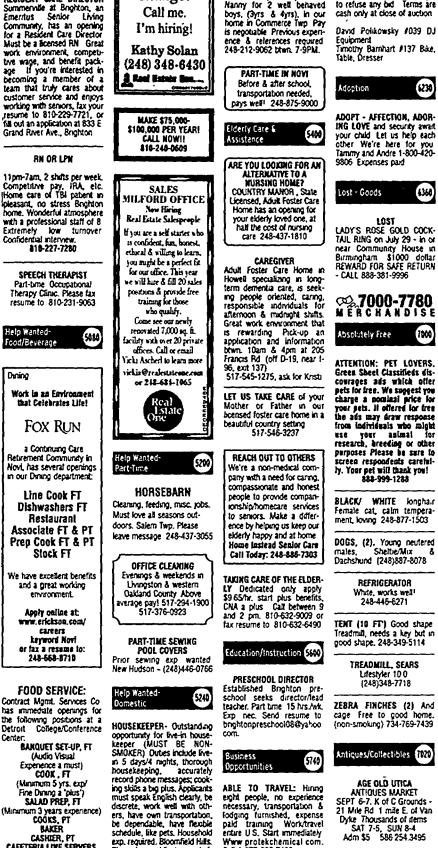
41 Jeweler's

weight 43 41st or 43rd

President



MIENHRHLEANEST SARI BESEIT SUE EEK OLIN AZALEA TENOR SOFA SEAL LAUD CRY AAVE TOBEORNOTTOBE STREAM MOOD TOSH DLAE SOW ZITTL ALSLE DIIAE TORAH SINKORSWIM OSAKA OTTER BALI NEPAL NOONE ETAL IDEA ALLAS



Please fax qualifications w/references to 248-827-1716 domestic_worker@yahoo.com

Childcare Services- 5350 Licensed

EXPERIENCED CHILD CARE PROVIDER Livonia area, CPR first aid certified, meals provided newborn & up Full/part turne. (734) 466-9772 IN HOME DAYCARE S Lyon.

Openings avail for 2.5-5 yrs. All meals provided, learning activities Jane, 248-446-5244

careers keyword Novi or fax a resume to: 248-658-8710

Duning

ielp Wanted-Medical (5064)

PHYSICAL THERAPY

RECEPTIONIST Plymout/Novi PT clines

seeks exp d Receptionist. Fax resume: 734-418-3904

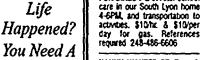
or: ppts@bigaet.net

RESIDENT CARE DIRECTOR

FOOD SERVICE: Contract MgmL Services Co has immediate openings for the following positions at a Detroit College/Conference Center BARQUET SET-UP. FT (Audio Visual Expenence a must) COOK, FT (Minimum 5 yrs, exp/ Fine Dining a "plus" SALAD PREP, FT (Minimum 3 years experience) COOKS, PT BAKER CASHIER, PI **CAFETERIA LIKE SERVERS** Friendly, energetic, customer service oriented individuals need only to apply Must be able to work evenings and inds. Please Cal 313-927-1407, 313-927-1409

A STATE OF A

Full Time/Part Time Waitress & Bartender needed at Moose Ridge Golf Course Fax Resume to: 248-446-9923



5120

Help Wanted-Sales

Change?

Call me.

NAKNY WANTED PT. Tues & Thurs. Family seeks part time Nanny for 2 well behaved boys, (3yrs & 4yrs), in our home in Commerce Twp Pay is negotiable. Previous experi-

Childcare Needed

FOR GIRLS 7 & 8. After school

forging furnished, expense paid training Work/travel entire U.S. Start immediately Www.protekchemical.com. Call 1-877-936-7468

ALL CASH CANDY ROUTE Do you earn up to \$800'day? Your own local candy route. Includes 30 machines and Candy All for \$9,995 Call 1-888-744-4651

BEAUTY SALON FOR SALE IN TROY Reasonable rent. Beautifi ium-key business, \$50,000 regotiable 248-709-6182

NOW AVAILABLEI 2003 Post Office jobs. \$18-\$20/HR. No experience Paid training, Fed

Bristol Ln. btan 12 & 13 off of Orchard Lk. Aug 28-29, 9-6 Fundraiser for Autism Speaks Walk. Something for everyone!

Saturday

Baby clothes, household nems, furndure, toys, Aug 21-23, 8-4pm, 31625 Warren 1bik, W of Merreman.

niture, nice stuff, no juck!

HIGHLAND 4114 N Duck Lake Rd., 1 5 m. N of M-59 Aug 23-30, Sam-Spm. 35yrs of Accumulation!

HIGHLAND, MONSTER sale.

items, back to school pre-teen clothes, household, collectubles, tools, much more! Aug 29-30, 9-4pm.

COMMERCE TWP Entire Home Moving Aug 29-31, 9-Spm, RAIN DATE Sept. 5-7. TV's, furniture & more 1340 Vanstone Dr. off Benstein, blwn Sleeth & Oakley Park 84 248-250-0313 Rd 248-360-0817.

4pm. No Early Birds.

DEARBORN Garage/Estate Sale! Marbles, etc. Too much to list! Fri-Sal., 7am., Sun. 9a-. 3615 Westpoint, 1 blk, E. of Telegraph, off Carlysle blwn. Van Born & Michigan Ave.

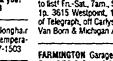
FARMINGTON Garage Sale -

Huge Elementary Teacher Garage Salet 28350 Bay Tree, 12 & Farmington, Aug 27-30. 8-6om All books & supplies

Antiques, furniture, art and crafts Everything 1/2 off

23058 Orchard Lake Road Thurs-Sat. Aug 28-30th, Sam.

COMMERCE TWP Sample & Collectible Sale! Home decor, artwork, & much more! 2171 Quail Run, N. off Pontiac Trait, W of M-5 Fri-Sal, Sam-







iouncements &

Notices

1200

Garage Sales

5318


References

Sat., 8/30 & Sun., 8/31, 9am-Spm Furndure, craft, house-hold, collectibles & moref 22405 Power Rd., at 9 Mile

FARMINGTON HILLS - 31862

FARMINGTON HILLS

Farminaton Moving Sale



FARMINGTON Recovering hoarder repents: big gals clothing, dorm room 33414 Oakland St., W of Farmington & Grand River 8/31-9/1, 10-6

GARDEN CITY Multi-Family

7860

(7100

Auction Sales

You can view and print all our

auctions from our website, listed belo

Braua & Helmer

Auction Scroice, Inc.

(734) 565-9646 • (734) 996-9135

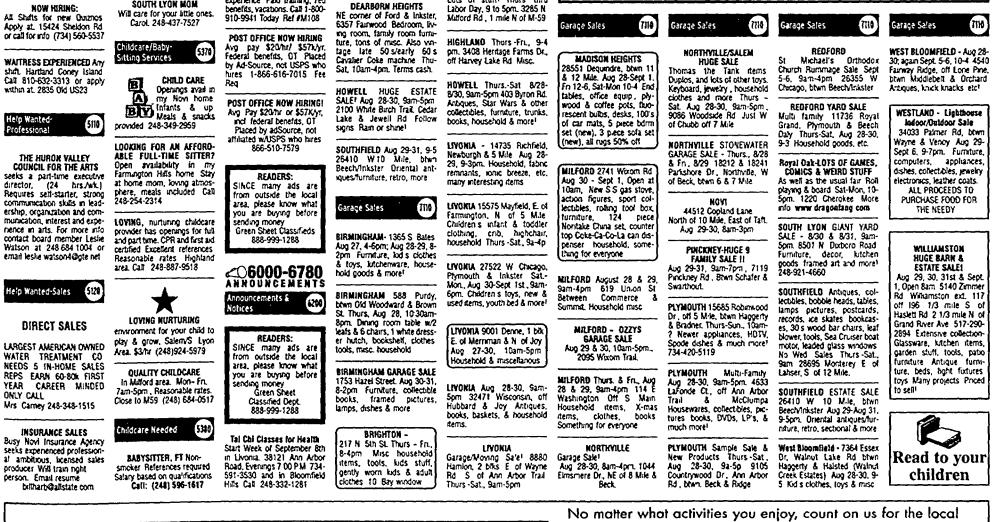
(734) 994-6399 • (734) 429-1919

7100 Estate Sales

www.brannandhelmer com

HIGHLAND - 265 Saint John, SE corner of Millord & M-59 in downtown area. Thurs-Sat, o 28-30 9-30m Some fur

Over 300 books1





}

Milford Times

Northville Record

Herald

ł

News that's relevant to you.

Call 1-888-366-3742 today to subscribe!

Novi News

11

www.bometownlife.com



ł



ļ